Committee of the Whole Meeting May 21, 2013 2:30 p.m. Oak Lake Conference Room



Carver County Board of Commissioners May 21, 2013 Regular Session County Board Room Carver County Government Center Human Services Building Chaska, Minnesota

PAGE

4:00	p.m.	1.

- a) CONVENEb) Pledge of allegiance
- c) Public comments (limited to five minutes)
- 2. Agenda review and adoption
- 3. Approve minutes of May 7, 2013 Regular Session ......1-3
- 4. Community Announcements

Connections: Develop strong public partnerships and connect people to services and information

Communities: Create and maintain safe, healthy and livable communities 5.4 5.5 Authorize advertisement for bids for 2013 Federal Aid Overlav Project SP 010-633-039; SP 010-651-010 ...... 8 5.6 Authorize advertisement for bids for 2013 County Overlay Project CP 13-15 MR, CP 13-30 MR ...... 9 5.7 State of MN Agency Agreement #03326 for federal participation in right of way for Carver Park and Ride ..... 10 5.8 Purchase of skid steer loader in Public Works ...... 11 5.9 Right-of-Way Acquisition for SAP 010-643-012 - CSAH 43 Bridge 

Cultur	e: Provide organizational culture fostering accountability to achieve	
goals a	and sustain public trust/confidence in County government	
5.10	FTE changes for crisis therapist position	14

15-18 19-21
22-26
27-28
IO ATT
ople to
er 29

### 4:35 p.m. BOARD REPORTS

- 1. Chair
- 2. Board Members
- 3. Administrator
- 4. Adjourn

David Hemze County Administrator

### **UPCOMING MEETINGS**

May 28, 2013	9:00 a.m. Board Meeting
June 4, 2013	9:00 a.m. Board Meeting
June 11, 2013	9:00 a.m. Board Meeting
June 17, 2013	5:00 p.m. Board of Equalization
June 18, 2013	2:30 p.m. Committee of the Whole
June 18, 2013	4:00 p.m. Board Meeting

A Regular Session of the Carver County Board of Commissioners was held in the County Government Center, Chaska, on May 7, 2013. Chair Tim Lynch convened the session at 9:00 a.m.

Members present: Tim Lynch, Chair, James Ische, Vice Chair, Gayle Degler, Randy Maluchnik and Tom Workman.

Members absent: None

Degler moved, Workman seconded, to approve the agenda. Motion carried unanimously.

Ische moved, Maluchnik seconded, to approve the minutes of the April 23, 2013, Regular Session. Motion carried unanimously.

Community announcements were made by the Board.

Ische moved, Degler seconded, to approve the following consent agenda items:

Approved the purchase of a 2013 Ford Super Duty F350 in Public Works for \$43,311.00 using the State contract.

Approved the purchase of two tandem axle trucks for Public Works for a total of \$518,250 using the State contract and related budget amendment.

Awarded contract to Henry G. Meigs, LLC in the amount of \$158,239.92 for the supply of bituminous material for the 2013 County wide seal coat program.

Authorized the County Engineer to advertise for bids for the replacement of Bridge #L2784 on CSAH 41.

Approved contract with Laketown Electric subject to County Attorney/Risk Management and related budget amendment.

Appointed Lisa Gjerde to a three year term on the Carver County Mental Health Advisory Committee.

Reappointed Lyndon Robjent as the Carver County Engineer to a four year term expiring December 31, 2017.

Approved Memorandum of Agreement outlining seniority rights and definitions for part-time attorneys covered by the collective bargaining agreement.

Authorized the issuance of a Certificate of Zoning Compliance (#A20130101) for the May 19, 2013, St. Peter Lutheran Church Maifest celebration.

Professional services agreement with Kenney & Graven for \$100,000 and authorized Chair and

Administrator to sign the agreement subject to contract review by County Attorney/Risk Management.

Approved the following abatements:

85-5350340	State of Minnesota
75-5180240	Robert Leiner
85-4520170	Julie Ann & Mark Lyrek
06-0130800	Rachel & Terry Shanahan
25-4261408	Kerri Ronning
25-7260010	Mary Jo Walton
85-2900110	Richard & Gretchen Kadle
30-4600180	Brian Marquardt
65-3130130	Stanley Adams & A. Jeanne Schulze
85-4450420	Michel Steffen (fka Michel Pobuda)
58-7250110	Justin Nelson & Nicole Kenison
30-6880010	Brian Behrens
20-1412208	Michelle Farsund & Brian Hall
25-6470250	Marco Rasgattino & Claudia Luna
65-5620150	Joshua Ronken & Margaret Spence-Ronken
30-9510411	Mobile Home Minnesota/Brandondale-CMH
30-9510411	Mobile Home Minnesota/Brandondale-CMH
30-9510352	Koren Schonning
30-9510299	Nathan Zellmann
30-9510073	Edi Alfonso Hernandez
30-9510328	Brittany Petrikov
30-9510496	Eric Miller
85-9520003	Matthew Viestenz
30-9510505	Jose Alfredo Montes & Rubycel Sosa
30-9520102	Matthew Vandergon

Resolution #27-13, Certificate of County Board of Classification of Forfeited Lands.

Reviewed April 30, 2013 Community Social Services' actions/Commissioners' warrants in the amount of \$272,774.77

Reviewed May 7, 2013 Community Social Services' actions/Commissioners' warrants in the amount of \$163,083.52

Motion carried unanimously.

Nick Koktavy, Administrative Services, requested the Board recognize employees reaching 5, 10, 15, 20, 25 and 30 years of service. Service pins were presented to those employees reaching 25 and 30 years of service.

The Board recognized and thanked those employees that reached these milestones.

Koktavy requested the Board recognize the 2013 Public Employee Excellence award nominees and present the awards. He explained the program's background and stated the program recognized excellence in the categories of customer service, innovation and teamwork.

Mike Lein read the nominees for the customer service award and stated the 2013 award went to Marlene Slavik in Community Social Services. Perry Clark highlighted individuals nominated for the innovation award and indicated the 2013 award went to Nancy Southorn in Information Services. Lynn Boraas reviewed nominations for the teamwork award and indicated the 2013 award went to the Mayer/New Germany Recycling Site Project Team.

The Board congratulated the nominees and award recipients for 2013.

Steve Taylor, Administrative Services, requested the Board approve revisions to the Administrative Policy Manual. He explained this was last updated in 2011. He stated the revisions includes clarifying language and reflects changes in the County's operations, industry trends and best practices.

Nick Koktavy, Administrative Services, highlighted changes to sections related to County auctions, government ethics, donations, contracts, meeting rooms/displays, tobacco use, and data practices.

Taylor reviewed the new policy related to local preference. He noted they have been actively soliciting bids from local businesses but when there is a tie, the bid would go to the local business or the local business would be allowed to match the price if within ten percent of the low bid. He noted the need to balance being competitive while at the same time looking out for local businesses.

He explained the policy related to electronic email would allow the County to better manage its electronic resources. He reviewed the proposed new policy related to mobile communications and highlighted the three choices related to cell phone use. Taylor also pointed out the cyber security policy that was added to protect the County's infrastructure.

Degler moved, Maluchnik seconded, to approve the revisions to the Administrative Policy Manual as presented. Motion carried unanimously.

Ische moved, Workman seconded, to adjourn the Regular session at 9:50 a.m. Motion carried unanimously.

David Hemze County Administrator

(These proceedings contain summaries of resolutions/claims reviewed. The full text of the resolutions and claims reviewed are available for public inspection in the office of the county administrator.)

Carver County Board of Commissioners Request for Board Action							
Agenda Item:							
Application for 1 Day to 4 Day Temporary On-Sale Liquor L	cense for Augusta Ball Cl	ub					
Primary Originating Division/Dept: PRTS - Property Taxation		Meeting Date: 5/21	/2013				
Contact: Teri Spencer Title: Settleme	nt Tech	Item Type: Consent					
Amount of Time Requested: minutes Presenter: Title:		Attachment	ts: O Yes	• No			
Strategic Initiative: Connections: Develop strong public partnerships and connect people t	o services and information						
BACKGROUND/JUSTIFICATION: April Wichterman on behalf of Augusta Ball Club, 5950 Hampsh Liquor License for a three day event they have planned for May meeting house. The Officers are: Keith Wickenhauser/Presiden and April Wichterman/Treasurer. There are no delinquent real	31, June 1 and June 2, 201 t, Charles Wickenhauser/Vi	3. The event of ce-President,	will be held in t	the Ball Park			
ACTION REQUESTED: Board approval of the application for a 1 Day to 4 Day Tempora and Sunday May 31, June 1 and June 2, 2013.	ry On-Sale Liquor License fo	or Augusta Bal	ll Club for Frida	ay, Saturday			
FISCAL IMPACT: None	FUNDING						
If "Other", specify:	County Dollar	rs =					
FTE IMPACT: None	Total			\$0.00			
Related Financial/FTE Comments:							
License fee for 1 Day to 4 Day Temporary On-Sale Liquor Lice	ense is \$100.00 per event.						
Office use only:							

RBA 2012- 1853

Г

Carver County Board of Commissioners Request for Board Action						
Agenda Item:						
Issue new On-Sale Liquor License fo	or Parley Lake Winery, L	LP dba Parley Lake V	Ninery			
Primary Originating Division/Dept: F	PRTS - Property Taxation			Meeting Date: 5/21/2	013	
Contact: Teri Spencer	Title: Settleme	nt Tech		Item Type: Consent		
Amount of Time Requested:	minutes			Attachments:	Over	•
Presenter:	Title:			Attachments:	V Yes	NO NO
Strategic Initiative:						
Connections: Develop strong public partne	erships and connect people t	o services and informat	ion			
pro-rated from 6-1-13 to 10-31-13. Th are Carver County's standard liquor lic 07.8000050). There are three other p the four properties have delinquent ta	ense renewal dates. Parle roperties (07.8000040, 07	y Lake Winery is loca	nted at 8	3350 Parley Lak	e Road, Wa	aconia (parcel
ACTION REQUESTED:						
Approval of application for an On-Sale	Liquor License for Parley	Lake Winery LLP dba	Parley	Lake Winery.		
FISCAL IMPACT: None		FUNDIN	G			
If "Other", specify:		County	Dollars	=		_
FTE IMPACT: None		Total				\$0.00
Related Financial/FTE Comments: On-Sale Liquor License Fee (pro-rate	d 6-1-13 to 10-21-12).	822 25				
	u 0-1-15 (0 10-31-13): ;					
Office use only: RBA 2012- 1840						



Agenda	Item:
--------	-------

Approval of out-of-state travel to N	ational Association of (	County and City Health	Officials (NACC	CHO) Annual Meeting		
Primary Originating Division/Dept: P	ublic Health & Environme	nt - Public Health	Meeting Date: 5/22 Item Type:	Date: 5/21/2013		
Contact: Marcee Shaughnessy	Title:		Consent			
Amount of Time Requested:	minutes		Attachmen	nts: O Yes O No		
Presenter:	Title:		Attachinen	10. 103 100		
Strategic Initiative:						
Communities: Create and maintain safe, he	ealthy, and livable commun	ties				
The National Association of County and department leaders and other public h conference workshops will take place i Numbers. Our Story. Our Time. Our Fu professionals who work every day to p NACCHO has identified Josh Carlyle, fro to our workshops at NACCHO Annual." attend this meeting. All meeting expenses, including transp airport parking expenses, meals and in	ealth professionals in th n Dallas, TX, on July 9–12 ture." The conference wi romote the health and s om Carver County Public In acknowledgement of ortation expenses to and	e United States. The 201 2 at the Omni Dallas Hote Il explore the story of pu afety of all people. Health & Environment, " f this, NACCHO has exter I from facilities in Dallas,	3 NACCHO Annu el. The theme is iblic health and t 'as an individual ided a travel sch	ual Conference and pre- "Public Health by the the future of the who could contribute greath olarship to Josh Carlyle to		
ACTION REQUESTED:						
Approval for Josh Carlyle to attend the 9 – 12, 2013.	National Association of	County and City Health C	)fficials annual n	neeting in Dallas, Texas, July		
FISCAL IMPACT: None		FUNDING				
If "Other", specify:		County Do	llars =			
ij Other, specijy.						
FTE IMPACT: None		Total		¢0.00		
		TOTAL		\$0.00		
Related Financial/FTE Comments:						
All meeting expenses, including trans taxes), airport parking expenses, and Officials.						
Office use only:						



Sentencing	To Sorvico	(CTC)	Contract	Poviow	Q. An	aroval
Sentencing	To Service	(212)	) Contract	Review	& AD	provai

Sentencing To Service (STS) Contract Rev	view & Approval	
Primary Originating Division/Dept: Court	Services	Meeting Date: 5/21/2013
		Item Type:
Contact: John Klavins	Title: Court Services Director	Consent
Amount of Time Requested: minu Presenter:	ites Title: Court Services Director	Attachments: O Yes 🖲 No
Strategic Initiative:		
Communities: Create and maintain safe, healthy	r, and livable communities	
BACKGROUND/JUSTIFICATION:		
Program provides Carver County and correctional program where offender benefits, along with other local munic offenders who are completing Court more costly jail sentences, continue t	sentences and probation conditions. A o remain in treatment programs, and r	d supervised community-based ch year of work projects. The County s, from the labor provided by lower risk dult STS participants are able to avoid maintain employment. STS also offers
cost over \$200 per day. Over the past Works, Environmental Services, Facili	le correctional placements for certain few years STS crews have worked dire ties, Sheriff's Office, Three Rivers Park a covers 25% of the total cost of the p	ectly with Carver County Parks, Public District, and many cities and townships

management and training for crew leaders, maintenance of vehicles and equipment, fuel costs, insurance and liability. Court Services has also been able to receive some additional revenue to support this program by contracting 30 days of service each year with Three Rivers Park District, and through user fees.

#### ACTION REQUESTED:

Motion to Approve the FY14 - FY15 Sentencing To Service (STS) Contract with the State of Minnesota

FISCAL IMPACT: Included in current budget	FUNDING	
If "Other", specify:	County Dollars =	
	07/01/13 - 6/30/14	\$58,155.76
FTE IMPACT: None	07/01/14 - 6/30/15	\$58,155.74
	Total	\$116,311.50
Related Financial/FTE Comments:		

Office use only: RBA 2012- 1866

Carver County Board of Commissioners Request for Board Action					
Agenda Item:					
Authorize advertisement for bids for 201	3 Federal Aid Overlay Project SF	9 010-633-039, S	P 010-651-010		
Primary Originating Division/Dept: Public V	Works - Engineering	Da	eeting te: 5/21/2013 m Type:		
Contact: Scott A. Smith	Title: Project Engineer		onsent		
Amount of Time Requested: minu		Att	achments: O Ye	es 🖲 No	
Presenter:	Title:				
Strategic Initiative: Communities: Create and maintain safe, healthy,	and liveble communities				
The expected bid opening date is June	24, 2013				
ACTION REQUESTED:					
Authorize the County Engineer to advertise	for bids 2013 Federal Aid Overlay	Project SP 010-63	3-039, SP 010-651-0	010.	
FISCAL IMPACT: Included in current budg	get FL	JNDING			
If "Other", specify:	Ca	ounty Dollars =		\$781,212.00	
	F	ederal Aid (STP)		\$966,036.00	
FTE IMPACT: None	с	SAH (Gas Tax)		\$800,000.00	
	Te	otal		\$2,547,248.00	
Related Financial/FTE Comments:					
Funding shown is based on most recent co	onstruction estimate, federal aid	available, and b	udgeted CSAH and	County funds.	
Office use only:					

	ty Board of Com est for Board Act		5	CARVER
Agenda Item:				
Authorize advertisement for bids for	2013 County Overlay Project	CP 13-15 MR, CP 1	3-30 MR	
Primary Originating Division/Dept: Pu	blic Works - Engineering		Meeting Date: 5/21 Item Type:	/2013
Contact: Scott A. Smith	Title: Project Engineer		Consent	
Amount of Time Requested: n Presenter:	ninutes Title:		Attachmen	ts: O Yes 🖲 No
Strategic Initiative: Communities: Create and maintain safe, hea	althy, and livable communities			
The expected bid opening date is	June 24, 2013			
ACTION REQUESTED: Authorize the County Engineer to adver	tise for bids 2013 County Overla	ay Project CP 13-15	MR, CP 13-30	MR.
FISCAL IMPACT: Included in current	budget	FUNDING		
If "Other", specify:		County Dollars		\$1,026,292.00
FTE IMPACT: None		Federal Aid (S	TP)	
		State Aid Total		\$1,026,292.00
Related Financial/FTE Comments:				<i> </i>
Funding shown is based on most rece eliminated to fit within the 2013 over		ending on bid resu	lts, portions	of the work may be
Office use only:				



Agenda I	tem:
----------	------

State of MN Agency Agmt #03326 for Federal Participation	on in Right of Way Acquistion for Carver Park and Ride			
Primary Originating Division/Dept: Public Works	Meeting Date: 5/21/2013 Item Type:			
Contact: Lyndon Robjent Title: PW Dire	rector/County Engineer Consent			
Amount of Time Requested: minutes Presenter: Title:	Attachments: 🔍 Yes 🔍 No			
Strategic Initiative: Communities: Create and maintain safe, healthy, and livable commur	unities			
BACKGROUND/JUSTIFICATION: Carver County desires MnDOT to act as the County's agent to accept and disburse federal funds on the County's behalf for the construction, improvement, or enhancement of transportation financed either in whole or in part by federal funds. The County is proposing a federal aid project to purchase right of way for a proposed park and ride facility and trail improvements near CSAH 11 and Ironwood Drive in the City of Carver. The City of Carver is leading the design, right of way and construction administration for the project but the County has to be the fiscal agent for the federal funds as the City is under 5000 in population. The City and County have entered into a Joint Powers Agreement for the project. The City is acquiring the land for the Park and Ride and trail from the County CDA using federal funds.				
FISCAL IMPACT: None	FUNDING			
If "Other", specify:	County Dollars =			
FTE IMPACT: None	Federal \$392,800.00			
	City of Carver \$98,200.00			
	<b>Total</b> \$491,000.00			
Related Financial/FTE Comments:				
Office use only:				



Agenda Item: Purchase of Skid Steer Loader in Public	Works					
Primary Originating Division/Dept: Public	: Works - Parks			Meeting	•••••	
				Date: 5/21	1/2013	
Contract Stove Tacheny	The Fourier	Maint Superint	ondont	Item Type:		
Contact: Steve Tacheny	Title: Lyup	i wanti Superint	endent	Consent		
Amount of Time Requested: min	utes				-	-
Presenter:	Title:			Attachmen	ts: 🔿 Yes	No
Strategic Initiative:						
Communities: Create and maintain safe, health	y, and livable comr	munities				
BACKGROUND/JUSTIFICATION:						
The Parks Department has budgeted for the and no longer suit the needs of the Parmaintenance. Public Works priced the equipment (skid vendor, Lano Equipment of Norwood Your Public Works will trade in 2 old skid steer the purchase of the new equipment. ACTION REQUESTED: Approve the purchase of a new skid steer trade in of \$40,500.00 for a total of \$38,80	rks department. steer plus attach ng America. Lanc loaders (Bobcat oader (Bobcat T-	. Parks is in nee hments) utilizing o Equipment mat S-250/Parks and	the State Cont the State Cont tched the State d Gehl 5635 XST	machine to ract and req Contract bid /Hwy Dept.)	<ul> <li>help with b</li> <li>uested a quot</li> <li>prices.</li> <li>and 3 old att</li> </ul>	each and trail
FISCAL IMPACT: Included in current but	løet		FUNDING			
	-000	-	County Dollars			\$38,806.98
If "Other", specify:			County Donars	. –		<i>330,000.30</i>
FTE IMPACT: None						
			Total			\$38,806.98
Related Financial/FTE Comments:	Related Financial/FTE Comments:					
Office use only:						



٨σ	on	dэ	Item	•
Аg	en	ua	ntem	•

Agenua item.		
Right-of-Way Acquisition for SAP 010-643-012 - CSAH 43 B	ridge Replacement	
Primary Originating Division/Dept: Public Works	Meeting Date: 5/21/2013	
Contact: Bill Weckman Title: Asst. Cou	Inty Engineer Consent	
Amount of Time Requested: minutes	Attachments: • Yes	No
Presenter: Title:	Attaciments. Fies	NO
Strategic Initiative: Communities: Create and maintain safe, healthy, and livable communi	ities	
BACKGROUND/JUSTIFICATION: The 2013 construction program includes replacement of the br needed to complete this project. The right-of-way is being pure permanent road easements, permanent drainage easements an bridge.	chased from 3 property owners surrounding the bridge a	nd includes
ACTION REQUESTED: Adopt a resolution to accept the Minimum Damage Valuations authorize Public Works Division to initiate negotiations for the		Creek and
FISCAL IMPACT: Included in current budget	FUNDING	
If "Other", specify:	County Dollars =	
	CSAH (Gas Tax)	\$8,020.00
FTE IMPACT: None	Total	\$8,020.00
Related Financial/FTE Comments:		
Office use only:		

# **BOARD OF COUNTY COMMISSIONERS** CARVER COUNTY, MINNESOTA

Date: May 21, 2013
Motion by Commissioner:

Resolution No: \_\_\_\_\_\_ Seconded by Commissioner: \_\_\_\_\_

### Right of Way Acquisition – CSAH 43 – Project SAP 010-643-012

WHEREAS, the County desires to reconstruct the bridge over Carver Creek, on County Road 43, and

- Whereas, reconstruction of the bridge is necessary to provide roadway improvements for the safety of the traveling public, and
- Whereas, the County needs to acquire property interests over certain lands to provide for said bridge reconstruction, and
- Whereas, Minimum Damage Acquisition reports have been completed for the proposed takings.
- BE IT RESOLVED, that the Carver County Board of Commissioners accept the Minimum Damages Acquisition reports as a determination of fair market value of the affected properties for the CSAH 43 Carver Creek bridge reconstruction (SAP-010-643-012) and authorize the Public Works Division to initiate negotiations for the purpose of acquiring the needed property interests.

YES	ABSENT	NO

#### STATE OF MINNESOTA COUNTY OF CARVER

I, Dave Hemze, duly appointed and qualified County Administrator of the County of Carver, State of Minnesota, do hereby certify that I have compared the foregoing copy of this resolution with the original minutes of the proceedings of the Board of County Commissioners, Carver County, Minnesota, at its session held on the \_\_\_\_\_\_ day of May, 2013, now on file in the Administration office, and have found the same to be a true and correct copy thereof.

Dated this <u>21st</u> day of May, 2013.

Dave Hemze



Agenda item:					
FTE Changes for Crisis Therapist Position	•				
Primary Originating Division/Dept: Comm	unity Social Services		Meeting Date: <mark>5/21/20</mark> Item Type:	13	
Contact: Gary Bork	Title: CSS Director		Consent		
Amount of Time Requested: minu Presenter:	Ites Title:		Attachments:	O <sub>Yes</sub> (	No
Strategic Initiative: Culture: Provide organizational culture fostering	; accountability to achieve goals a	& sustain public trust/o	confidence in Cou	nty governme	ent
BACKGROUND/JUSTIFICATION: The Division has a vacant 1.0 FTE Crisis The position and the remaining .1 FTE be added position will become a .9 FTE Crisis Therapis ACTION REQUESTED:	l to a .8 FTE existing Crisis The st upon his retirement in July	erapist (Mike Tangua			
<ol> <li>To reduce the vacant 1.0 FTE Crisis Thera</li> <li>To add the remaining .1 FTE to a .8 FTE C</li> </ol>		y) to create a .9 FTE (	Crisis Therapist.		
FISCAL IMPACT: None If "Other", specify:		FUNDING County Dollars	-		
FTE IMPACT: None		Total			\$0.00
Related Financial/FTE Comments:					
The Crisis Therapist is a Pay Grade 14 pos	ition and the above change	s have no fiscal or F	TE impact.		
Office use only:					



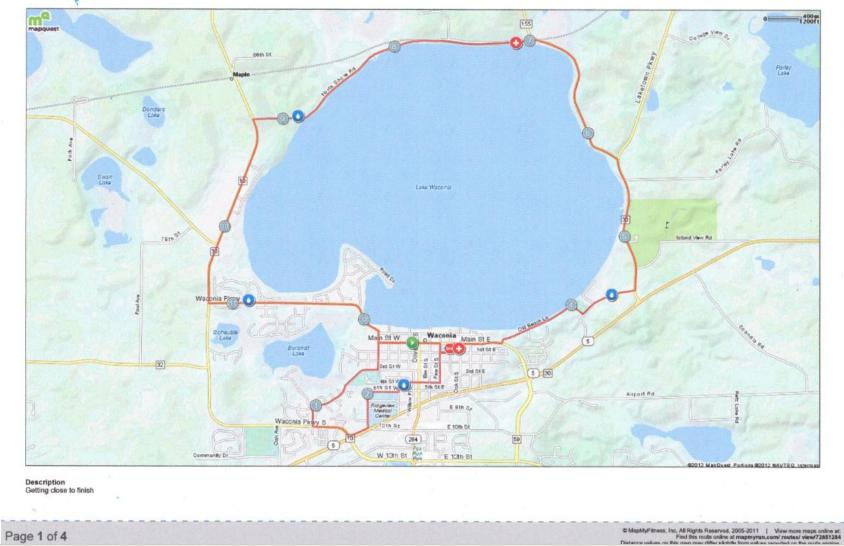
Agenda Item:					
Lola's Lake Waconia 1/2 Marathon, 5K & Dog D	ay 5K (PH/E)				
Primary Originating Division/Dept: Public Health & Contact: Amanda Schwabe Title	& Environment - Land Mg	Da Ite	Meeting Date: 5/21/2013 Item Type: Consent		
Amount of Time Requested: minutes Presenter: Title:		At	ttachments:	• Yes O	No
Strategic Initiative: Growth: Manage the challenges and opportunities result	ing from growth and devel	opment			
BACKGROUND/JUSTIFICATION: File #A20130131. Podium Sports Marketing (Marily approval of a Special Event Permit for the 2nd annu am - 2:00 pm. The vast majority of the event will o The 1/2 marathon course begins in the City of Wacc in Waconia and Laketown Townships around Lake M County review is required due to the proposed wat North Shore Road. Other water/aid stations along The applicant has submitted copies of a certificate Sheriff's Office for Law Enforcement Services, Carve County Public Works, Parks Department, surroundi ACTION REQUESTED: A motion authorizing the issuance of a Certificate o & Dog Day 5K event.	al one-day 1/2 maratho ccur within the City of W onia and circles to the ex Waconia. The 5K course rer/aid station(s) and vol the course, outside of th of insurance naming Car er County Waiver of Liab ng Townships and neigh	on, 5K and Dog Day J Vaconia (under the o ast on local (North S is are entirely within unteer parking loca ne City of Waconia, over County as a cer bility form as well as boring property ow	5K event on Ju city's planning Shore Rd) and in the city limits ited outside of will be located tificate holder s copies of corr mers.	ane 8, 2013 fra and zoning a County Roads s of the City o the right-of-v d within the tr , an Agreeme respondence o	om 5:00 uthority). s/Trails f Waconia. way along rail system. nt with the with Carver
FISCAL IMPACT: None		FUNDING County Dollars =			
If "Other", specify:		county Bonars -			
FTE IMPACT: None		Total			\$0.00
Related Financial/FTE Comments:					
Office use only: RBA 2012- 1863					

### MapMyRUN

#### Lola's Lake Waconia Half Marathon Starts In Waconia, Minnesota

12.91 miles

Elevation Ascent Descent Max Climb 1,063ft Max 945ft Min +223ft -203ft <3%



### **COUNTY OF CARVER**

### **CERTIFICATE OF ZONING COMPLIANCE**

#### FILE/CERTICATE # A20130131

#### DATE ISSUED: May 21, 2013

#### **TYPE OF CERTIFICATE:** ONE TIME SPECIAL EVENT- LOLA'S LAKE WACONIA 1/2 MARATHON, 5K & DOG DAY 5K

This permit certificate is issued for the 2<sup>nd</sup> Annual Lola's Lake Waconia 1/2 Marathon, 5K & Dog Day 5K to be held on June 8, 2013, in Waconia and Laketown Townships and the City of Waconia as described on the approved site and event plan, pursuant to Chapter 152, section 152.074 B6 of the Carver County Code. **This certificate is issued to:** 

#### Podium Sports Marketing Marilyn Franzen/Adam Kocinski 4180 Northdale Blvd Rogers, MN 55374

#### And is not transferable to another person or to another parcel of property.

**Purpose of Certificate:** To certify that the permittee and/or organization to which this certificate is issued is permitted and authorized to hold the Lola's Lake Waconia 1/2 Marathon, 5K and Dog Day 5K on June 8, 2013. The event shall take place in the Waconia Township, Laketown Township and the City of Waconia in accordance with the conditions listed on this permit and in accordance with Chapter 152, Section 152.074 B6 of the Carver County Code.

#### THE FOLLOWING CONDITIONS ARE ATTACHED AND MUST BE COMPLIED WITH:

- 1. The Permit is valid for Saturday, June 8, 2013, only.
- 2. The event must be conducted in accordance with the Operational Plan & Site Maps attached hereto.
- 3. There shall be at least (2) extra bathroom satellites during the event.
- 4. The sponsors are responsible to clean up all excess trash and litter at break stations during and after the event.
- 5. The permit shall conform to Carver County Public Works requirements. The Public Works Department shall be notified about the proposed use of the county roads and signage for the street closing. <u>PLEASE NOTE</u>: this permit does not allow for painting directional arrows or other defacing of the County roadways.
- 6. The permit shall conform to Carver County Sheriff Department requirements. The permittee shall contract County Sheriff's Deputies for the event and include 2-4 volunteers for each intersection along the course.
- 7. The permit shall conform to Carver County Parks Department requirements.
- 8. The permit shall conform to Waconia Township requirements for any activities within North Shore Road right-ofway (if any).

- 9. All event parking shall occur within the City of Waconia. Parking at/near water/aid stations shall be limited to volunteers and emergency services and shall require proof of permission from property owners, prior to the event, if on private property.
- 10. Emergency vehicle access must be provided within the staging areas of the event and throughout the race route.
- 11. The permittee shall inform Waconia and Laketown Township as well as surrounding residents of the date of the event, any hours that the road may be closed and alternate routes that may be used during the event. Notification shall be provided prior to the event.
- 12. The permittee shall provide a Certificate of Insurance listing Carver County as additional insured.

Amanda Schwabe Associate Planner

#### THIS CERTIFICATE IS ISSUED FOR JUNE 8, 2013 AND IS NOT EFFECTIVE UNTIL SIGNED:

I HAVE READ THE ABOVE CONDITIONS AND AGREE TO FOLLOW THEM. I REALIZE THAT FAILURE TO ABIDE BY THE CONDITIONS IS A VIOLATION OF THE ZONING ORDINANCE. I AGREE THAT THE ZONING ADMINISTRATOR OR A DESIGNATED REPRESENTATIVE MAY ENTER UPON THE SUBJECT PROPERTY TO CHECK FOR COMPLIANCE OR FOR REVIEW PURPOSES. I ALSO UNDERSTAND THAT THIS IS NOT A BUILDING PERMIT AND THAT OTHER PERMITS MAY BE REQUIRED.

Signature of Certificate Holder

Date



Agenda Item:						
Final Plat Approval for Manakiki						
	at Land Mar	nt	Meeting			
Primary Originating Division/Dept: Public Health & Environment - Land Mgmt			III.	Date: 5/21	/2013	
				Item Type:		
Contact: Steve Just	Title: Dept. Ma	nager		Consent		
Amount of Time Requested:	minutes					-
Presenter:	Title:			Attachment	ts: 🖲 Yes	O No
Strategic Initiative:						
Growth: Manage the challenges and oppor	rtunities resulting from grow	vth and develo	opment			
BACKGROUND/JUSTIFICATION:						
File #PZ20120047. Alta Investments	. LLC is requesting final r	plat approva	al for Manakiki.	which is a re	e-plat of the I	Emmert
Subdivision, located on the northwe						
2nd, allowing for 4 reconfigured Lots	s of Record, with road fr	ontage alon	ng North Shore	Road. The C	ounty Survey	or has
approved the plat. The Assistant Co						
The conditions of the preliminary pla				signed the pl	at. The final	plat map
and County Board resolution are atta	ached for the Board's co	onsideration	l.			
ACTION REQUESTED:						
A motion adopting a resolution appro-	ving the Final Plat of Man	nakiki and au	ithorizing the Ch	nair's signatur	e.	
FISCAL IMPACT: None			FUNDING			
			County Dollars			
If "Other", specify:				5 -		
FTE IMPACT: None						
			Total			\$0.00
Related Financial/FTE Comments:						
Office use only:						

# **BOARD OF COUNTY COMMISSIONERS** CARVER COUNTY, MINNESOTA

Date: May 21, 2013

Resolution #

Motion by Commissioner

Seconded by Commissioner

### A RESOLUTION APPROVING THE FINAL PLAT OF MANAKIKI

**WHEREAS,** the preliminary plat has been submitted and approved by the County Board of Commissioners by Resolution No. 20-13, adopted April 2, 2013:

WHEREAS, the final plat of MANAKIKI has been prepared and submitted for consideration; and

**WHEREAS**, the Carver County Planning Commission in Resolution No. 13-03 waived any additional review of the final plat if no significant changes were made from the preliminary plat it approved; and

WHEREAS, the final plat conforms to the approved preliminary plat; and

WHEREAS, the County Board has reviewed the final plat and accompanying documents and finds as follows:

- 1. The final plat of MANAKIKI meets all the requirements of the County Board Resolution No. 20-13.
- 2. The Assistant County Attorney has reviewed the information pertaining to the Certificate of Title and determined that Alta Investments, LLC IS the fee owner of the subject property to be platted.
- 3. The Assistant County Attorney has reviewed the restrictive covenants, which contain all items required by the preliminary plat approval.
- 4. The final plat conforms to the requirements of Chapter 151 of the Carver County Code (Subdivisions), Chapter 152 of the Carver County Code (Zoning), and Board of Adjustment Order #PZ20130004.
- 5. The Waconia Town Board Chairman has signed the final plat.

**THEREFORE, BE IT RESOLVED,** THAT The Carver County Board of Commissioners hereby approves the final plat of MANAKIKI.

**BE IT FURTHER RESOLVED THAT THE** Carver County Board of Commissioners hereby authorizes the Chairman to sign the final plat.

YES

NO

ABSENT

\_\_\_\_\_

\_\_\_\_\_

STATE OF MINNESOTA COUNTY OF CARVER

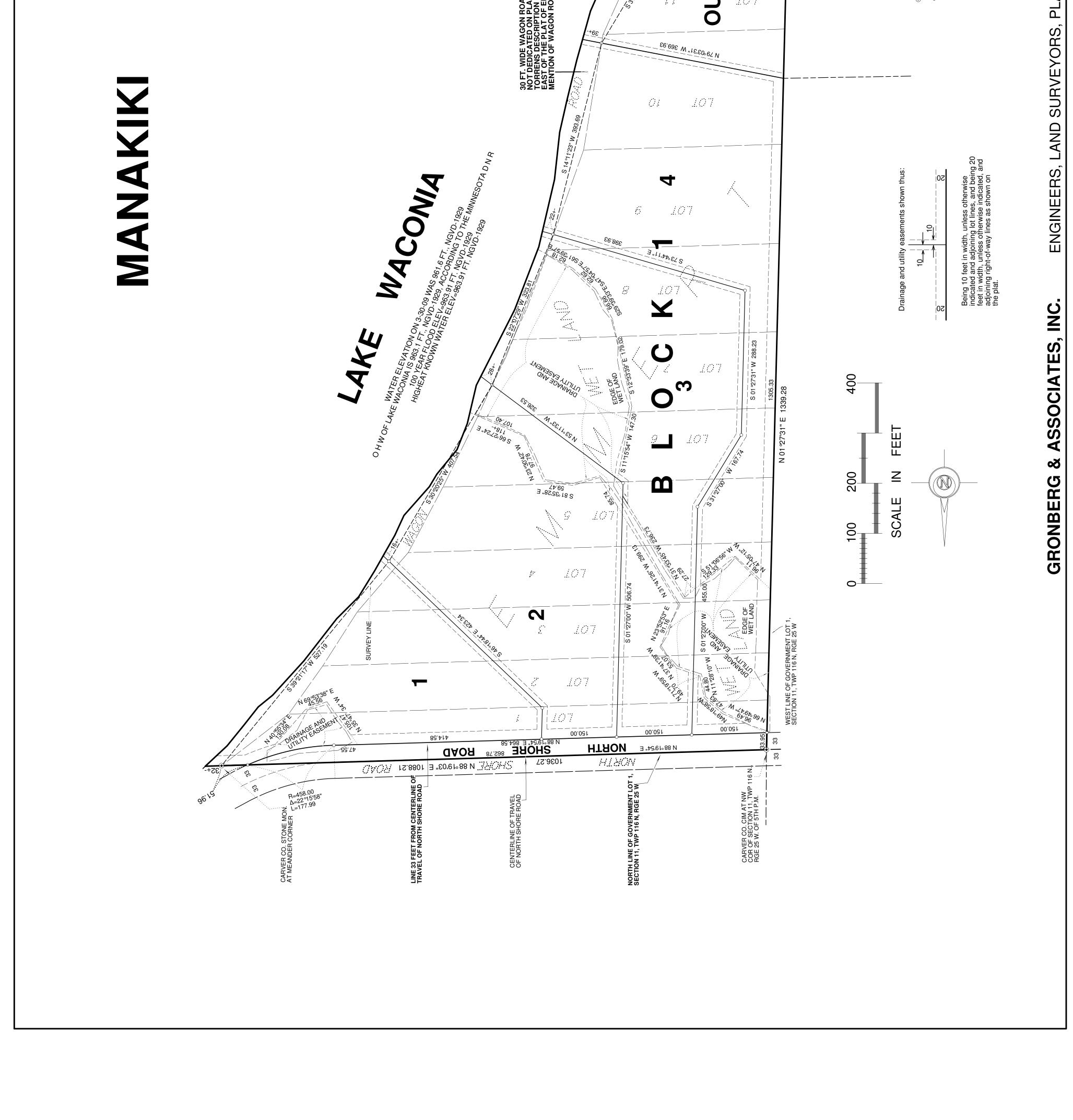
I, Dave Hemze, duly appointed and qualified County Administrator of the County of Carver, State of Minnesota, do hereby certify that I have compared the foregoing copy of this resolution with the original minutes of the proceedings of the Board of County Commissioners, Carver County, Minnesota, at its session held on the  $21^{st}$  day of May, 2013, now on file in the Administration office, and have found the same to be a true and correct copy thereof.

Dated this \_\_\_\_\_ day of \_\_\_\_\_, 2013.

C.R.DOC.NO.				SHEET 1 OF 2 SHEETS
	AD SHOWN BUT AT OF EMMERT. V INCLUDES LAND EMMERT WITH NO OAD	BIRVEY LINE SURVEY LINE SURVEY LINE SURVEY LINE SURVEY LINE SURVEY LINE SURVEY LINE SOLID	<ul> <li>DENOTES CARVER COUNTY MONUMENT FOUND</li> <li>DENOTES 1/2 INCH X 14 INCH IRON PIPE MARKED BY MINN. LIC. NO. 12755, THAT WILL BE SET WITHIN ONE MINN. LIC. NO. 12755, THAT WILL BE SET WITHIN ONE AS SPECIFIED BY THE APPROVING LOCAL GOVERNING UNIT AS SPECIFIED BY THE APPROVING LOCAL GOVERNING UNIT BEARING NOTE, THE NORTH LINE OF GOVERNMENT LOT 1, SECTION 11, TWP 116, RGE 25 IS ASSUMED TO HAVE A BEARING OF N 88°19'03" E</li> </ul>	ANNERS



PLAT FILE .NO





Ag	enda	a lte	m:

Agenda Item:						
Watertown City/Township Orderly Annexation Agreement	t					
Primary Originating Division/Dept: Public Health & Environmen	nt - Land Mgmt. Date: 5/21/2013 Item Type:					
Contact: Steve Just Title: Dept. Ma	anager Consent					
Amount of Time Requested: minutes Presenter: Title:	Attachments: • Yes • No					
Strategic Initiative: Growth: Manage the challenges and opportunities resulting from grow	wth and development					
BACKGROUND/JUSTIFICATION: The City of Watertown recently notified the Land Management Department that the City and Watertown Township adopted an orderly annexation agreement (OAA) in March of 2008. The OAA provides for the eventual annexation of a number of parcels of land surrounding the City. As part of the OAA, both the City and the Township specify that the Land Use Controls (Planning & Zoning) for certain properties in the Township would be under the City's jurisdiction. In other words, the City would have planning, zoning, and subdivision authority in designated areas, with the County continuing to enforce Building Code, SSTS, Water Rules, and Feedlot regulations. The City already controls areas identified in Exhibit A as "Properties in 1976 OAA", and the new areas to be transferred to the City's Land Use Controls are identified as "Phase 2005-2010". The transfer of Land Use Controls to the City would be consistent with previous agreements and previous County Board action(s). The transfer of Land Use Controls to the City would also be consistent with the policies of the 2030 Comprehensive Plan, as it would prevent land uses or subdivisions in the area that may conflict with future urbanization. A Resolution and Exhibit A are attached for the Board's consideration. Action REQUESTED: A motion adopting a resolution transferring planning, zoning and subdivision authority to the City of Watertown for the land described as "Phase 2005-2010" within the area legally described in the attached Exhibit A.						
FISCAL IMPACT: None	FUNDING					
If "Other", specify:	County Dollars =					
FTE IMPACT: None	Total \$0.00					
Related Financial/FTE Comments:						
Office use only:						

# BOARD OF COUNTY COMMISSIONERS CARVER COUNTY, MINNESOTA

Date: May 21, 2013

Resolution #

Motion by Commissioner

Seconded by Commissioner

### A RESOLUTION TRANSFERRING PLANNING, ZONING, AND SUBDIVISION AUTHORITY TO THE CITY OF WATERTOWN FOR A PORTION OF WATERTOWN TOWNSHIP

**WHEREAS**, the County exercises planning, zoning, and subdivision authority (Land Use Controls) in Watertown Township; and

**WHEREAS**, the City of Watertown and Watertown Township adopted an Orderly Annexation Agreement (OAA) in March of 2008 for the land described in the attached Exhibit A; and

**WHEREAS**, the OAA includes land designated as "Properties in 1976 OAA" that are already under the City's Land Use Controls based on previous action(s) by the Carver County Board of Commissioners; and

**WHEREAS**, the OAA identifies an area as "Phase 2005-2010" in Exhibit A, which are also designated to be under the City's Land Use Controls; and

**WHEREAS,** the transfer of Land Use Controls to the City would be consistent with the County's 2030 Comprehensive Plan and it would prevent the establishment of land uses or subdivisions that may conflict with or inhibit the planned urbanization of the area;

**THEREFORE, BE IT RESOLVED,** THAT the Carver County Board of Commissioners hereby transfers planning, zoning, and subdivision authority (Land Use Controls) to the City of Watertown for the land designated as "Phase 2005-2010" in Exhibit A. The County shall retain all other authority for these properties including, but not limited to, State Building Code, Subsurface Sewage Treatment Systems (SSTS), Water Resource Management and Feedlot Management.

YES

NO

ABSENT

COUNTY OF CARVER

I, David Hemze, duly appointed and qualified County Administrator of the County of Carver, State of Minnesota, do hereby certify that I have compared the foregoing copy of this resolution with the original minutes of the proceedings of the Board of County Commissioners, Carver County, Minnesota, at its session held on the  $21^{st}$  day of May, 2013, now on file in the Administration office, and have found the same to be a true and correct copy thereof.

Dated this \_\_\_\_\_ day of \_\_\_\_\_\_, 2013.

David Hemze, County Administrator

#### **EXHIBIT "A"**

### LEGAL DESCRIPTION OF CITY OF WATERTOWN AND WATERTOWN TOWNSHIP ORDERLY ANNEXATION AREA

- 1. The West Half of Section 5, Township 117, Range 25.
- 2. The North Half of the Northeast Quarter of Section 5, Township 117, Range 25.
- 3. The West Half of the East Half of Section 5, Township 117, Range 25, except that part thereof now within the municipal boundary of the City of Watertown.
- 4. That part of the Northwest Quarter of the Northeast Quarter of Section 8, Township 117, Range 25, not now within the municipal boundary of the City of Watertown.
- 5. The Northwest Quarter of Section 8, Township 117, Range 25, except that part thereof now within the municipal boundary of the City of Watertown.
- 6. The South Half of the Northeast Quarter of Section 7, Township 117, Range 25.
- 7. The Southwest Quarter of Section 8, Township 117, Range 25, except that part thereof now within the municipal boundary of the City of Watertown.
  - 8. Outlots 115 to 125, according to the plat of the Townsite of Watertown and that part of the North Half of the Southeast Quarter of Section 8, Township 117, Range 25, not now within the municipal boundary of the City of Watertown.
  - 9. The North Half of the North Half of Section 17, Township 117, Range 25.
  - 10. Those parts of the South Half of Section 9, Township 117, Range 25, not now within the municipal boundary of the City of Watertown.
  - 11. The North Half of the North Half of Section 16, Township 117, Range 25.
  - 12. The Northeast Quarter of the Southeast Quarter of the Northwest Quarter of Section 16, Township 117, Range 25, and the Southwest Quarter of the Northeast Quarter **excepting** therefrom those parcels as described in PIN's 10-016-0400, 10-016-0300 and 10-016-0210.
  - 13. The North Half of the Northwest Quarter of Section 15, Township 117, Range 25.

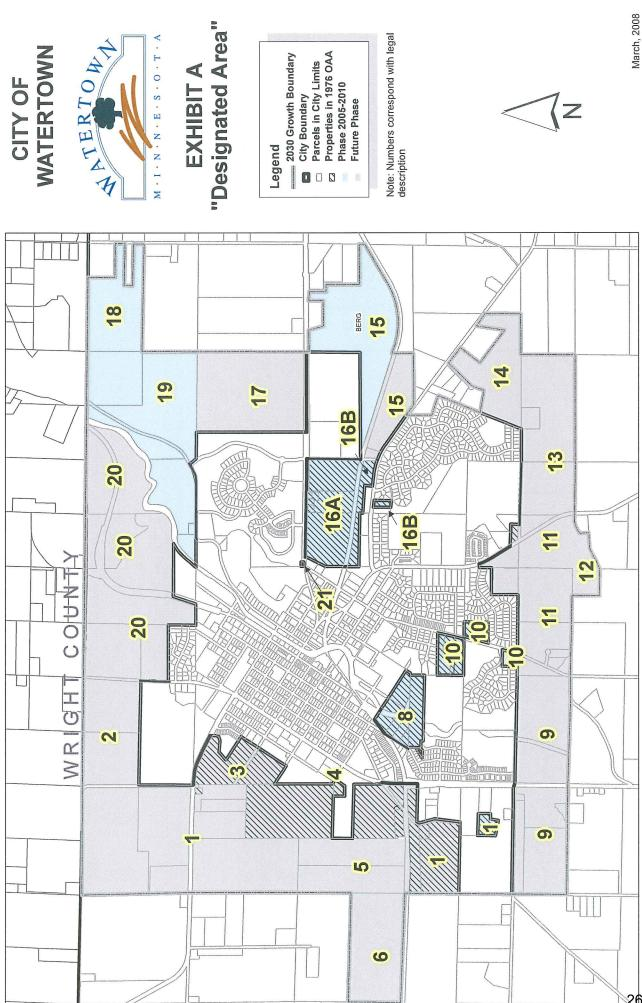
(

14. Outlot A, Dream Acres (P/O the South Half of Section 10, Township 117, Range 25).

- 15. That part of the North Half of Section 10, Township 117, Range 25, as described in PIN's 10-010-1200, 10-010-1100 and 10-010-0910, except that part of 10-010-0910 lying southerly of the State of Minnesota Luce Line Trail.
- 16. A. The North Half of the Northeast Quarter of Section 9, Township 117, Range 25, except those parts as described in PIN's 85-075-0060 and 85-075-0061.
  - B. Those parts of the Southeast Quarter of the Northeast Quarter as described in PIN's 10-009-1610 and 10-009-1210.
- 17. The East Half of the West Half of the Southwest Quarter and the East Half of the Southwest Quarter of Section 3, Township 117, Range 25.
- 18. The North Half of the Northeast Quarter of Section 3, Township 117, Range 25, except those parcels as described in PIN's 10-003-1110 and 10-003-1100.
- 19. The Northwest Quarter of Section 3, Township 117, Range 25.
- 20. The North Half of Section 4, Township 117, Range 25, except Ortloff's Addition and except that parcel described in PIN 85-004-0300 and except part of Outlot H, Plat of Forest Hills.
- (21. That part of the Southwest Quarter of the Southeast Quarter of Section 4, Township 117, Range 25, described in PIN 10-004-0500.

1:\dave\clients\city of watertown\annexations\agreeemnt with watertown twnshp\exhibit a-legal descriptions.doc

2





Agenda Item:						
Abatements/Additions						
			Meeting			
Primary Originating Division/Dept: F	PRTS - Property Taxation		Date: 5/22	1/2013		
			Item Type:	Item Type:		
Contact: Teri Spencer	Title: Settlemer	nt Tech	Consent			
Amount of Time Requested:	minutes		Attachmen	Attachments: • Yes		
Presenter:	Title:		Attachimen	113. 163		
Strategic Initiative:						
Finances: Improve the County's financial h	health and economic profile					
BACKGROUND/JUSTIFICATION:						
Abatements requested by taxpayers.	See attached listing.					
ACTION REQUESTED:						
Recommend to approve.						
FISCAL IMPACT: Other		FUNDING				
If "Other", specify: Not Budgeted		County Do	County Dollars =		(\$1,337.71)	
		Other			(\$3,512.29)	
FTE IMPACT: None		Total			(\$4,850.00)	
Related Financial/FTE Comments:						
Office use only:						
RBA 2012- 1854						



Property Records & Taxpayer Services Division Government Center - Administration Building 600 East 4th Street Chaska, MN 55318-2102

Laurie Engelen, Taxpayer Services Manager Phone: (952) 361-1907 Email: lengelen@co.carver.mn.us

Angela Johnson, Carver County Assessor Phone: (952) 361-1961 Email: ajohnson@co.carver.mn.us

### Abatements presented to the Carver County Board of Commissioners May 21, 2013

# Abatement approval is recommended by the Carver County Assessor & Taxpayer Services Manager on the following properties for the reasons listed.

Parcel Number	Name	Reason for Abatement	Original Tax Amount	Adjusted Tax Amount	County Dollars Abated	Total Amount of Adjustment
30.9510460	Donald Schmidt	Homestead	\$248.00	\$172.00	(\$27.95)	(\$76.00)
30.9510508	Josie Stepan	Homestead	\$216.00	\$152.00	(\$23.17)	(\$64.00)
30.9520052	Julia Falla	Homestead	\$140.00	\$102.00	(\$13.30)	(\$38.00)
58.6110005	Team 316 Prop & Const.	Incorrect linkage	\$6,852.00	\$5,396.00	(\$208.78)	(\$1,456.00)
25.5321290	Corey Hoen	Homestead	\$2,194.00	\$1,886.00	(\$111.66)	(\$308.00)
85.0504511	David Roy	Homestead	\$2,054.00	\$1,624.00	(\$122.90)	(\$430.00)
50.1280340	Jeffrey & Jennifer Jackson	Homestead	\$3,894.00	\$3,594.00	(\$83.62)	(\$300.00)
75.0503800	Charles Heldt	Homestead	\$2,790.00	\$2,442.00	(\$115.91)	(\$348.00)
85.3550010	Allan & Ranae Burtman	Homestead	\$2,788.00	\$2,416.00	(\$107.14)	(\$372.00)
30.4880710	Richard Boerner	Homestead	\$1,700.00	\$1,356.00	(\$126.20)	(\$344.00)
25.4290540	Barbara Theisen	Homestead	\$3,414.00	\$3,198.00	(\$78.41)	(\$216.00)
30.5380030	Booth	Relative Homestead	\$1,558.00	\$1,204.00	(\$129.77)	(\$354.00)
30.9510169	Cari Graphenteen	Homestead	\$296.00	\$206.00	(\$32.34)	(\$90.00)
30.9520107	Isaac Trainor & Caleb Trainor	Homestead	\$548.00	\$372.00	(\$64.45)	(\$176.00)
75.0610170	Thomas Brennan	Homestead	\$2,976.00	\$2,698.00	(\$92.11)	(\$278.00)
		2 <b>1</b> . 1				(\$4,850.00)
	30.9510460           30.9510508           30.9520052           58.6110005           25.5321290           85.0504511           50.1280340           75.0503800           85.3550010           30.4880710           25.4290540           30.5380030           30.9510169           30.9520107	30.9510460         Donald Schmidt           30.9510508         Josie Stepan           30.9520052         Julia Falla           58.6110005         Team 316 Prop & Const.           25.5321290         Corey Hoen           85.0504511         David Roy           50.1280340         Jeffrey & Jennifer Jackson           75.0503800         Charles Heldt           85.3550010         Allan & Ranae Burtman           30.4880710         Richard Boerner           25.4290540         Barbara Theisen           30.5380030         Booth           30.9510169         Cari Graphenteen           30.9520107         Isaac Trainor & Caleb Trainor	30.9510460Donald SchmidtHomestead30.9510508Josie StepanHomestead30.9520052Julia FallaHomestead58.6110005Team 316 Prop & Const.Incorrect linkage25.5321290Corey HoenHomestead85.0504511David RoyHomestead50.1280340Jeffrey & Jennifer JacksonHomestead75.0503800Charles HeldtHomestead30.4880710Richard BoernerHomestead25.4290540Barbara TheisenHomestead30.9510169Cari GraphenteenHomestead30.9520107Isaac Trainor & Caleb TrainorHomestead	30.9510460Donald SchmidtHomestead\$248.0030.9510508Josie StepanHomestead\$216.0030.9520052Julia FallaHomestead\$140.0058.6110005Team 316 Prop & Const.Incorrect linkage\$6,852.0025.5321290Corey HoenHomestead\$2,194.0085.0504511David RoyHomestead\$2,054.0050.1280340Jeffrey & Jennifer JacksonHomestead\$3,894.0075.0503800Charles HeldtHomestead\$2,790.0085.3550010Allan & Ranae BurtmanHomestead\$2,788.0030.4880710Richard BoernerHomestead\$1,700.0025.4290540Barbara TheisenHomestead\$1,558.0030.9510169Cari GraphenteenHomestead\$296.0030.9520107Isaac Trainor & Caleb TrainorHomestead\$2,976.0075.0610170Thomas BrennanHomestead\$2,976.00	30.9510460         Donald Schmidt         Homestead         \$248.00         \$172.00           30.9510508         Josie Stepan         Homestead         \$216.00         \$152.00           30.9520052         Julia Falla         Homestead         \$140.00         \$102.00           58.6110005         Team 316 Prop & Const.         Incorrect linkage         \$6,852.00         \$5,396.00           25.5321290         Corey Hoen         Homestead         \$2,194.00         \$1,886.00           85.0504511         David Roy         Homestead         \$2,054.00         \$1,624.00           50.1280340         Jeffrey & Jennifer Jackson         Homestead         \$2,790.00         \$2,442.00           85.3550010         Allan & Ranae Burtman         Homestead         \$2,788.00         \$2,416.00           30.4880710         Richard Boerner         Homestead         \$1,356.00         \$1,356.00           25.4290540         Barbara Theisen         Homestead         \$3,414.00         \$3,198.00           30.9510169         Cari Graphenteen         Homestead         \$2,60.00         \$30.952.00           30.9520107         Isaac Trainor & Caleb Trainor         Homestead         \$2,976.00         \$2,698.00           30.9520107         Isaac Trainor & Caleb Trainor	30.9510460         Donald Schmidt         Homestead         \$248.00         \$172.00         (\$27.95)           30.9510508         Josie Stepan         Homestead         \$216.00         \$152.00         (\$23.17)           30.9520052         Julia Falla         Homestead         \$140.00         \$102.00         (\$13.30)           58.6110005         Team 316 Prop & Const.         Incorrect linkage         \$6,852.00         \$5,396.00         (\$208.78)           25.5321290         Corey Hoen         Homestead         \$2,194.00         \$1,624.00         (\$122.90)           50.1280340         Jeffrey & Jennifer Jackson         Homestead         \$2,054.00         \$1,624.00         (\$122.90)           50.1280340         Jeffrey & Jennifer Jackson         Homestead         \$2,079.00         \$2,442.00         (\$111.60)           85.0504511         David Roy         Homestead         \$2,079.00         \$2,442.00         (\$115.91)           85.3550010         Allan & Ranae Burtman         Homestead         \$2,788.00         \$2,416.00         (\$107.14)           30.4880710         Richard Boerner         Homestead         \$1,700.00         \$1,356.00         (\$126.20)           25.4220540         Barbara Theisen         Homestead         \$3,414.00         \$3,198.00

The above listed abatements were supposed to have been included as a second page on the RBA for the 5-7-13 Board Meeting but were omitted. The amounts listed on that RBA were incorrect due to this omission. The correct amounts should have been: Original Tax Amount \$41,098.00, Adjusted Tax Amount \$36,634.00, County Dollars Abated (\$1,485.43) and Total Amount of Adjustment (\$4,464.00).

Carver County Board of Commissioners Request for Board Action								
Agenda Item: MCIT (Minnesota Counties Intergo	vernmental Trust) Annu:	al Member Report						
Primary Originating Division/Dept:		lanagement	Meeting Date: 5/21 Item Type:					
Amount of Time Requested: 20 Presenter: Kevin Balfanz	minutes Title: Risk Contro		Regular Se Attachmen		No			
Strategic Initiative: Connections: Develop strong public partne			on					
Kevin Balfanz, Risk Control Manager v report will reference the insurance an				•				
ACTION REQUESTED: Provide any additional input and/or d	irection to MCIT and the R	isk Management staf	f in the areas discu	ssed.				
FISCAL IMPACT: None If "Other", specify:		FUNDING County I	-					
FTE IMPACT: None Related Financial/FTE Comments:		Total			\$0.00			
Office use only: RBA 2012- 1859								