

Carver County Board of Commissioners April 1, 2014 Regular Session County Board Room Carver County Government Center Human Services Building Chaska, Minnesota

PAGE

9:00 a.m.	1.	a) b) c)	CONVENE Pledge of allegiance Public comments - Anyone wishing to address the Board of Commissioners on an item not on the agenda may come forward at this time. Please limit your comments to five minutes.
	2.	Agend	da review and adoption
	3.	Appro	ve minutes of March 18, 2014, Regular Session1-3
	4.	Comn	nunity Announcements
9:05 a.m.	5.	CONS	SENT AGENDA
		5.1 5.2 5.3 5.4 5.5 5.6 5.7 Comn 5.8 5.9 5.10 5.11 5.12 5.13 5.14 5.15 Growt	ections: Develop strong public partnerships and connect people to es and information Charitable Gambling Application for Exempt Permit-Waconia Knights of Columbus #2506

		5.17 Neaton Brothers Erosion, LLC - Contractor's Yard
		Culture: Provide an organizational culture which fosters individual accountability to achieve goals 5.22 Approval of the 2014 – 2015 Minnesota Public Employees Association Sheriff's Office Licensed Deputies Collective Bargaining Agreement 52
		Finances: Improve the County's financial health and economic profile 5.23 Review Social Services/Commissioners WarrantsNO ATT
9:05 a.m.	6.	CULTURE: Provide organizational culture fostering accountability to achieve goals and sustain public trust/confidence in County government 6.1 Approval to hire a Behavioral Health Manager and transition period with the incumbent
9:10 a.m.	7.	CONNECTIONS: Develop strong public partnerships and connect people to services and information 7.1 Resolution Supporting Free and Open GIS Data
9:20 a.m.	8.	COMMUNITIES: Create and maintain safe, healthy and livable communities 8.1 Sheriff's Office Proclamations
11:00 a.m.		ADJOURN REGULAR SESSION
11:00 a.m.		BOARD REPORTS 1. Chair 2. Board Members 3. Administrator 4. Adjourn

David Hemze County Administrator

UPCOMING MEETINGS

April 8, 2014	No Meeting
April 15, 2014	2:30 p.m. Committee of the Whole Meeting
April 15, 2014	4:00 p.m. Board Meeting
April 22, 2014	7:30 a.m. Carver County Leaders Meeting
April 22, 2014	9:00 a.m. Board Work Session
April 29, 2014	No Meeting
May 6, 2014	9:00 a.m. Board Meeting
	_

A Regular Session of the Carver County Board of Commissioners was held in the County Government Center, Chaska, on March 18, 2014. Chair Gayle Degler convened the session at 4:02 p.m.

Members present: Gayle Degler, Chair, Randy Maluchnik, Vice Chair, James Ische and Tom Workman.

Members absent: Tim Lynch.

Workman moved, Ische seconded, to approve the agenda. Motion carried unanimously.

Ische moved, Workman seconded, to approve the minutes of the March 4, 2014, Regular Session. Motion carried unanimously.

Community announcements were made by the Board.

Ische moved, Maluchnik seconded, to approve the following consent agenda items:

Authorized the purchase of a 2014 Dodge Ram 1500 pickup from Nelson Auto Center in Fergus Falls in the amount of \$23,770.35

Authorized Public Works' purchase of a Mack GU713 chassis for \$120,000; authorized the purchase of plow, box and related equipment from Aspen Equipment for \$107,190 and authorized the purchase of 1996 SnoGo snowblower from Crysteel Truck Equipment in the amount of \$19,625.

Resolution #18-14, Right of Way Acquisition-CSAH 18-Project SP 010-618-013.

Renewed Joint Powers Agreement for a metro area Regional Distribution Node.

Awarded the CSAH 18 reconstruction project (phase 3) to Mathiowetz Construction, Inc., in the amount of \$5,162,153.42.

Contract with Fafinski, Mark and Johnson, P.A.

Contract with ESRI pending finalization of the contract review process.

Agreement with Lancer Hospitality for operation of the Waconia Event Center and authorized the Chair to sign pending finalization of the contract review process.

Joint powers agreement between the City of Victoria and Carver County for a feasibility study of Marsh Lake Road.

Contract with Fred W. Radde and Sons pending finalization of the contract review process.

Reviewed March 11, 2014, Community Social Services' actions/Commissioners' warrants in the amount of \$366,052.47 and March 18, 2014, Community Social Services' actions/Commissioners' warrants in the amount of \$342,593.57.

Motion carried unanimously.

Randy Wolf, Public Health and Environment, introduced Don Buckhout, with the Board of Water and Soil Resources, to discuss BWSR's performance review of the Minnehaha Creek Watershed District.

Buckhout explained BWSR has been working through completing performance reviews of local government units water management plans and indicated they are required to do these once every ten years. He highlighted a map showing the reviews done over the last six years. He stated last year they conducted a performance review of Minnehaha Creek. He explained the report was based on their analysis of how well the District was doing on implementing their plan, a set of performance standards and internal and external surveys.

He shared their conclusions that the District was a highly functioning, high achieving and proactive organization. Buckhout stated the District set a high bar for themselves in their planning, programing and project development. He noted the recommendation for the District to develop strategies to work with the Cities and their recommendation in terms of internal staff management.

Buckhout added it was pleasure for them to do a review of high functioning organizations like the Watershed District.

Bill Olson, Minnehaha Creek Watershed, thanked BWSR for their comments and review. He stated they valued that input and stated they were working hard to make it an effective organization. Olson pointed out last year the District also received the DNR's Watershed of the Year award.

Sherry White, MCWD President, stated they were happy to get a good report and will use the recommendations to improve their programs. She thanked the Board for the ongoing partnership with the Watershed District and looked forward to future common endeavors.

Eric Evenson, District Manager, pointed out their 2013 activities and reviewed the principles that would guide the District. He stated they wanted to work collaboratively with the County and build on common interests.

The Board thanked them for their excellent work.

Martin Walsh, Parks, requested the Board approve a contract with WSB & Associates for Lake Minnewashta Park improvements.

He explained the gravel roadway was approximately one mile long and pointed out the average day traffic count. Walsh stated because of the condition of the road and the need to look at something

that was more maintainable they submitted a grant request and last year received \$562,000. He outlined the project scoping work that was done last fall and identified the areas they looked at within the park. He highlighted the entrance featuring they are considering that included a bypass lane. He also noted the possibility of having boat access parking all at one location.

Walsh reviewed the cost estimate, funding sources and acknowledged their desire to pave was greater than the funds available. He stated after engineering work is done he would come back with options for the Board to consider.

Workman moved, Maluchnik seconded, to approve a contact with WSB & Associates, Inc., and authorized the Chair to sign pending finalization of the contract review process. Motion carried unanimously.

Ische moved, Workman seconded, to adjourn the Regular Session at 4:50 p.m.

David Hemze County Administrator

(These proceedings contain summaries of resolutions/claims reviewed. The full text of the resolutions and claims reviewed are available for public inspection in the office of the county administrator.)



Agenda Item:	
Charitable Gambling Application for Exempt Permit-Wac	onia Knights of Columbus #2506
Primary Originating Division/Dept: Property Records & Taxp	Meeting Date: 4/1/2014 Item Type:
Contact: Sarah Rivers Title: Taxpay	er Services Clerk Consent
Amount of Time Requested: minutes Presenter: Title:	Attachments: Yes No
Strategic Initiative:	<u> </u>
Connections: Develop strong public partnerships and connect peopl	e to services and information
raffle on June 20, 2014 at the Knights of Columbus Park locat ACTION REQUESTED: Approval to issue a Charitable Gambling License to Waconia I	reived from Waconia Knights of Columbus #2506. They plan to hold a ed at 9055 Klein Dr, Waconia, MN 55387. Knights of Columbus #2506 for a raffle to be held on June 20, 2014.
FISCAL IMPACT: None	FUNDING
If "Other", specify:	County Dollars =
FTE IMPACT: None Related Financial/FTE Comments:	Total \$0.00
inclated i inalicialy i i E comments.	
Office use only:	
RBA 2014- 2457	

4



Agenda Item: Charitable Gambling Application for Pheasants Forever N	Mpls. Metro Chapter 11		
Primary Originating Division/Dept: Property Records & Taxp	ayer Services	Meeting Date: 4/1/2014	
Contact: Sarah Rivers Title: Taxpay	Item Type: Consent		
Amount of Time Requested: minutes Presenter: Title:		Attachments: Yes No	
Strategic Initiative: Connections: Develop strong public partnerships and connect peop	le to services and information		
BACKGROUND/JUSTIFICATION: A Charitable Gambling application for Exempt Permit was reconded a raffle on September 18, 2014 at the Marsh Lake Gun Control of the Control of			
ACTION REQUESTED: Approval to issue a Charitable Gambling License to Pheasants 18, 2014.	s Forever Mpls. Metro Chapter	er 11 for a raffle to be held on September	
FISCAL IMPACT: None	FUNDING		
If "Other", specify:	County Dollar	rs =	
FTE IMPACT: None Total \$0.0			
Related Financial/FTE Comments:			
Office use only: RBA 2014- 2462			



Agenda Item:					
Renewal Application for Consumption	& Display Permit for N	Marsh Lake Hunting Pres	serve, Inc.		
Primary Originating Division/Dept: PRTS - Property Taxation			Meeting Date: 4/1/2014		
Contact: Teri Spencer	Title: Settlement	Tech	Item Type: Consent		
Amount of Time Requested: mi	nutes		Attachments	: O Yes •	No
Presenter:	Title:		Attachinents	i. 1es	INO
Strategic Initiative: Connections: Develop strong public partnersh	ips and connect people to	services and information			
Shawn Eastman, Manager of Marsh Lake 2014-2015 season. Marsh Lake Hunting F taxes on this property. ACTION REQUESTED: Approval of the request for renewal of the	Preserve Inc. is located a	t 5785 Hunters Rd, Chask	a. There are no	o delinquent re	
FISCAL IMPACT: None		FUNDING			
If "Other", specify:		County Dollar	rs =		
FTE IMPACT: None		Total			\$0.00
Related Financial/FTE Comments: License Fee: Consumption & Display fe	e \$150.00				
Office use only: RBA 2014- 2464					



Agenda Item:					
Application for a 1 Day to 4 Day Temp	orary Liquor License fo	r St Peter Lutheran Ch	urch, Waterto	wn	
Primary Originating Division/Dept: PRTS - Property Taxation Contact: Teri Spencer Title: Settlement Tech			Meeting Date: 4/1/2 Item Type:	2014	
			Consent		
	inutes		Attachment	s: O Yes	● No
Presenter:	Title:		rttaciiiiciic		110
Strategic Initiative: Connections: Develop strong public partners	hins and connect poople to	convices and information			
Connections. Develop strong public partners	inps and connect people to	services and information			
St Peter Lutheran Church, 3030 Navajo A an application for a 1 Day to 4 Day Temp parking lot. The church board members (Secretary); Joyce DeNomme (Treasurer) ACTION REQUESTED: Approval of the application for a 1 Day to Sunday, May 18, 2014.	orary On-Sale Liquor Lice are: Dale Muhs (Presider . There are no delinquer	ense for this event. It wil nt & Chairman); Brenda I nt taxes owing on the pro	ll be held on the Dressel (Vice-Pr Operty.	e church grou esident); De	unds and borah Muhs
FISCAL IMPACT: None		FUNDING			
If "Other", specify:		County Dolla	irs =		
FTE IMPACT: Decrease budgeted staff Related Financial/FTE Comments:	Linux Linux is \$400	Total			\$0.00
License Fee: 1 Day to 4 Day Temporar	y Liquor License is \$100	.UU for each event.			
Office use only: RBA 2014- 2465					



Agenda Item:			
Application for a Seasonal On-Sale Liquor License for Par	rley Lake Winery LLP dba Pai	ley Lake Win	ery
Primary Originating Division/Dept: PRTS - Property Taxation Contact: Teri Spencer Title: Settler		Meeting Date: 4/1/2014 Item Type:	
		Consent	
Amount of Time Requested: minutes Presenter: Title:		Attachment	s: C Yes No
Strategic Initiative: Connections: Develop strong public partnerships and connect peop	le to services and information		
BACKGROUND/JUSTIFICATION: Parley Lake Winery owners Steve Zeller (President) and Lin D for the dates of 5/1/14 through 1/31/15. This is the first Seas 340A.404 sub 6 para B a seasonal liquor license can be issue no more than one seasonal license may be issued to any one license will run for the time period specified on the application through 10/31). There is no restaurant at the winery so this For the 2012/2013 licensing year Parley Lake Winery applied from 6-1-13 to 10-31-13. They did not renew the full year Or Parley Lake Winery is located at 8280 Parley Lake Rd, Wacon 07.800060 & 07.800070) that are included in the license as t parcels. None of the four parcels have delinquent taxes.	sonal Liquor License application for a period specified by the Bepremise during any consecution and will not coincide with on application is allowed under the for and received a full year Orn-Sale Liquor License for the 20 tia (parcel 07.8000050). There	n we have recoard but not to the 12-month pur annual liquineir MN Farmin-Sale Liquor Li 13-2014 licen	eived. Per MN Statute to exceed nine months and period. Each seasonal liquor for licensing period (11/1 Winery License. License which was pro-rated sing year. er parcels (07.8000040,
ACTION REQUESTED:			
Approval of the application for a Seasonal On-Sale Liquor Lic	ense for Parley Lake Winery LL	P dba Parley L	ake Winery.
FISCAL IMPACT: None If "Other", specify:	FUNDING County Dollar	s =	
FTE IMPACT: None	Total		\$0.00
Related Financial/FTE Comments:			
Seasonal Liquor License Fee - \$1,500.00			
Office use only: RBA 2014- 2480			



Agenda Item:				
Application for an On-Sale and Sunday Liquor License for V	NJVA, Inc. dba Timber Creek Golf Course			
Primary Originating Division/Dept: PRTS - Property Taxation	Meeting Date: 4/1/2014			
Contact: Teri Spencer Title: Settleme	ent Tech Consent			
Amount of Time Requested: minutes Presenter: Title:	Attachments: C Yes No			
Strategic Initiative:				
Connections: Develop strong public partnerships and connect people t	to services and information			
this year and the new owners, Brooks Ellingson (President) and new name. They will need to renew this license by 11/1/14 for the 2014-20				
FISCAL IMPACT: None	FUNDING			
If "Other", specify:	County Dollars =			
FTE IMPACT: None Total \$0.00				
Related Financial/FTE Comments:				
On-Sale Liquor and Sunday License pro-rated fee: \$1,293.31	1.			
Office use only:				
RBA 2014 - 2485				



Agenda Item:	
National County Government Month	
Primary Originating Division/Dept: Administrative Services	Meeting Date: 4/1/2014
Contact: Nick Koktavy Title: Interim	Assistant County Ad Item Type: Consent
Amount of Time Requested: minutes Presenter: Title:	Attachments: • Yes • No
Strategic Initiative:	·
Connections: Develop strong public partnerships and connect peop	le to services and information
ACTION REQUESTED: Motion to approve resolution declaring April 2014 as National	
FISCAL IMPACT: None	FUNDING
If "Other", specify:	County Dollars =
FTE IMPACT: None	Total \$0.00
Related Financial/FTE Comments:	
Office use only:	
RBA 2014- 2492	

10



BOARD OF COUNTY COMMISSIONERS CARVER COUNTY, MINNESOTA

Date:	Resolution No.:			
Motion by Commissioner:	Seconded by C	Seconded by Commissioner:		
NATIONAL COUN "READY AND RESILIEN	TY GOVERNMENT MOI T COUNTIES: PREPAR		,	
WHEREAS, the nation's 3,069 of provide essential services to crecommunities; and	•			
WHEREAS, counties build infra- justice, keep communities safe,				
WHEREAS, Carver County and and enhance the health, welfare ways; and	•			
WHEREAS, in order to remain h America's counties must be able			•	
WHEREAS, through National As Resilient Counties initiative, NAC prepare and respond to natural counties may face, such as econand	Co is encouraging counti disasters and emergenci	es to focus on how they es or any situation that th	ne	
WHEREAS, each year since 19 counties across the country to a public they serve; and			_	
NOW, THEREFORE, BE IT RES April 2014 as National County G employees, schools and resider activities.	Sovernment Month and e	ncourage all county offici	als,	
YES	ABSENT	NO		

STATE OF MINNESOTA COUNTY OF CARVER

I, Dave Hemze, duly appointed and qualified County Administrator of the County of Carver, State of Minnesota, do hereby certify that I have compared the foregoing copy of this resolution with the original minutes of the proceedings of the Board of County Commissioners, Carver County, Minnesota, at its session neld on the 1st day of April, 2014, now on file in the Administration office, and have found the same to be a true and correct copy thereof.
Dated this 1st day of April, 2014.
County Administrator



Agenda Item: Resolution authorizing Court Services to purchase services and collect funds from responsible parties for delir prevention, rehabilitation and social services for juvenile clients.	quency
Intevention renabilitation and social services for illyenile clients	
Primary Originating Division/Dept: Court Services Meeting Date: 4/1/2014	
Contact: John Klavins Title: Court Services Director Consent	
Amount of Time Requested: minutes Presenter: Title: Attachments: Yes	O No
Strategic Initiative: Communities: Create and maintain safe, healthy, and livable communities	
Court Services administers probation related services in Carver County for juvenile clients that are under the supervisi District Court. Court Services and Community Social Services have collaborated for many years in providing delinquent and rehabilitative social services to juvenile clients. These types of services have included counseling, foster care, resident treatment, chemical and mental health services, and other types of interventions. Prior to 01-01-2013, the Court Services budget" was allocated through the County Budget within the Community Social Services Division's budget. Community Social Services Division reimbursed vendors and program providers and collected funds for Court Services party payers and responsible parties based on their ability to pay, as authorized by Minnesota Statutes. Effective 01-01-2013, Carver County realigned the Community Social Services Budget to move other County Divisions Agency budgeted funds back to the originating Divisions and Agencies for the purpose of accountability and fiscal responsibility. The current resolution before the County Board clarifies that Court Services is authorized to provide social juvenile probation clients, and to reimburse vendors and collect funds (revenue) from third party payers and responsi pursuant to their ability to pay. As a designated "social services agency" under this resolution, Court Services will cont payments and collect reimbursements and fees, while maintaining ongoing fiscal responsibility within the County's Bubeen done for many years.	ry prevention lential ces "purchase The from third and cial services for ble parties, nue to make
ACTION REQUESTED: Approve the Resolution authorizing Court Services to purchase and collect funds for delinquency prevention, rehabilit social services for juvenile probation clients.	ation and
FISCAL IMPACT: Included in current budget If "Other", specify: County Dollars =	
FTE IMPACT: None Total	\$0.00
Related Financial/FTE Comments: Court Services will be making payments and collecting revenue annually under this resolution, which is included	within the

Office use only:

currently approved County Budget.



BOARD OF COUNTY COMMISSIONERS CARVER COUNTY, MINNESOTA

Date:	Resolution No.:		
Motion by Commissioner:	Seconded by Commissioner:		

WHEREAS, the state of Minnesota requires Counties to administer public assistance, social services and adult misdemeanor and juvenile probation services; and

WHEREAS, the County of Carver, State of Minnesota, has established the Community Social Services Division to administer the public assistance and social services functions and the Court Services Agency to administer adult misdemeanor and juvenile probation services required by Minnesota Statutes; and

WHEREAS, the County of Carver has designated the Court Services Agency to administer the services to prevent delinquency and crime and to rehabilitate within the community persons who come within the jurisdiction of the court and properly subject to efforts to accomplish prevention and rehabilitation pursuant to Minnesota Statutes § 244.19 subd. 3; and

WHEREAS, the Court Services Agency is authorized to collect local correctional fees pursuant to Minnesota Statutes § 244.18

WHEREAS, prior to January 1, 2013 the Court Services Agency's purchase of service budget was located in the County Budget in the Community Social Services budget, Fund 11; and

WHEREAS, the Court Services Agency authorized expenditures of the budgeted funds for social services pursuant to a delegation of authority from the Community Social Services Division; and

WHEREAS, the services authorized were social services such as foster care, group care, residential treatment, counseling, electronic home monitoring, chemical health services and mental health services; and

WHEREAS, the Community Social Services Division reimbursed the vendors for the services authorized by the Court Services Agency and collected funds from third party payers and responsible parties based on their ability to pay; and

WHEREAS, the Community Social Services Division is authorized to collect pursuant to Minnesota Statutes § 260B.331 subd. 1, § 260C.331 subd. 1, and § 393.12; and

WHEREAS, the Community Social Services Division provided the collections services for the Court Services Agency; and

WHEREAS, the County of Carver realigned the Community Social Services Budget effective January 1, 2013 to move other Divisions and Agency budgeted funds within the Community Social Services budget back to the originating Divisions and Agency budgets for the purpose of accountability and fiscal responsibility; and

WHEREAS, the Court Services Agency's purchase of service budget was transferred to the Court Services Agency budget; and

WHEREAS, the Court Services Agency is now responsible for authorizing services for clients, reimbursing vendors and collecting funds from third party payers and responsible parties pursuant to their ability to pay; and

WHEREAS, the Carver County Board of Commissioners approved a 0.50 FTE Collections/Payment Assistant in the Court Services Agency to reimburse vendors and perform collections in the 2013 County Budget; and

WHEREAS, the Carver County Board of Commissioners fully intended that the budgetary restructuring and authorization of the additional position to the Court Services Agency would maintain the same level of services to clients and collections as eligible.

NOW, THEREFORE BE IT RESOLVED, that the Court Services Agency be designated a "social services agency" pursuant to Minnesota Statutes § 260.755 subd. 13; and

NOW, THEREFORE BE IT FURTHER RESOLVED, the Carver County Board of Commissioners authorize the Court Services Agency to provide and purchase social services for clients pursuant to Minnesota Statutes § 260B.331, § 260C.331, and § 393.12; and

NOW, THEREFORE BE IT FURTHER RESOLVED, the Carver County Board of Commissioners authorize the Court Services Agency to collect funds pursuant to Minnesota Statutes § 260B.331, § 260C.331, and § 393.12; and

NOW, THEREFORE BE IT FURTHER RESOLVED, that the Court Services Agency is hereby authorized to collect miscellaneous fees pursuant to Minnesota Statutes § 373.41.

YES	ABSENT	NO	
STATE OF MINNESOTA COUNTY OF CARVER			
Minnesota, do hereby c minutes of the proceeding	ertify that I have compared igs of the Board of County (ed County Administrator of the County of Carver, Sid the foregoing copy of this resolution with the commissioners, Carver County, Minnesota, at its somistration office, and have found the same to be a true.	original ession
Dated this day of	, 20		
		County Administrator	



Agenda Item:			
Carver County Project No. 1403 - Culverts and Polyethylene	Pipe		
		Meeting	
Primary Originating Division/Dept: Public Works		Date: 4/1/201	.4
		Item Type:	
Contact: Lyndon Robjent Title: County Er	ngineer/PW Director	Consent	
Amount of Time Requested: minutes		Attachments:	● Yes O No
Presenter: Title:			
Strategic Initiative:			
Communities: Create and maintain safe, healthy, and livable community	ies		
BACKGROUND/JUSTIFICATION:			
The purpose of this project is to obtain competitive prices for various instrumentalities. The following instrumentalities are p Benton, Camden, Dahlgren, Hancock, Hollywood, Laketown, Schanhassen, Chaska, Cologne, Mayer, New Germany, NYA, Victor Public Works uses these quotes to purchase material on an as ravailability. Staff estimates transportation cost to compute the of stock from the lowest cost supplier, Public Works will select a ACTION REQUESTED: Accept all quotes and award to all bidders.	arties to this undertaking in an Francisco, Waconia, Wa oria, Waconia and Waterto needed basis. Purchase is b lowest cost based on wher	n addition to Carvitertown & Y.A. wn. pased on low cost to the material is	ver County: Townships of and the Cities of Carver, t (not always low bid) and needed. If material is out
FISCAL IMPACT: Included in current budget	FUNDING		
	County Dollar	·s =	\$96,000.00
If "Other", specify:	County Donar	3-	\$30,000.00
FTE IMPACT: None			
FIL IIVIFACI.	Total		\$96,000.00
Related Financial/FTE Comments:			
The total 2014 general supplies (03-304-030-0000-6501) to County will be charged against this account. Other purchas spot seal coating oil, dust control, seed, tile, fencing, timber,	es charged against this ac	ccount include it	tems such as guardrails,
Office use only:			
RRA 2014 - 2473			

CARVER COUNTY - ABSTRACT OF BIDS

PROJECT NO. 1403

QUOTES FOR CULVERTS AND HIGH DENSITY POLYETHYLENE PIPE (5/1/14 - 4/30/15)

12" 16 Ga. CMP/Culvert (Ft.) \$7.25 \$6.15 \$7.30	Bid Letting: Thurs., March 6, 2014 2:30 P.M.	True North Steel 3575 85th Ave. NE St. Paul, MN 763-780-1760		Metal Culv 1102 Sy Albert L 507-37	/kes St. .ea, MN
Band (Bd.) \$6.25 \$6.25 \$10.95 Apron (Ea.) \$33.45 \$44.95 IS" 16 Ga. CMP/Culvert (Ft.) \$8.95 \$7.40 \$9.18 Apron (Ea.) \$43.50 \$7.50 \$7.75 Apron (Ea.) \$43.50 \$43.50 \$57.15 IS" 16 Ga. CMP/Culvert (Ft.) \$10.60 \$9.25 \$10.91 Rand (Bd.) \$9.40 \$9.40 \$16.37 Apron (Ea.) \$55.25 \$55.25 \$74.00 IS" 16 Ga. CMP/Culvert (Ft.) \$10.60 \$9.25 \$10.91 Apron (Ea.) \$55.25 \$55.25 \$74.00 IS" 16 Ga. CMP/Culvert (Ft.) \$12.30 \$10.50 \$12.63 Apron (Ea.) \$68.50 \$86.50 \$89.10 Apron (Ea.) \$68.50 \$68.50 \$89.10 Apron (Ea.) \$68.50 \$68.50 \$89.10 Apron (Ea.) \$68.50 \$68.50 \$89.10 Apron (Ea.) \$11.95 \$11.95 \$12.90 Apron (Ea.) \$95.25 \$85.25 \$110.45 Apron (Ea.) \$18.75 \$18.75 \$18.75 Apron (Ea.) \$18.75 \$18.75 \$18.75 \$33.83 Apron (Ea.) \$15.00 \$150.00 \$150.00 \$160.35 Apron (Ea.) \$22.50 \$22.25 \$46.90 Apron (Ea.) \$23.00 \$22.25 \$46.90 Apron (Ea.) \$23.00 \$23.00 \$30.03 Apron (Ea.) \$23.00 \$40.00 \$50.35 Apron (Ea.) \$23.00 \$40.00 \$50.35 Apron (Ea.) \$25.00 \$22.50 \$40.35 Apron (Ea.) \$25.00 \$22.00 \$30.03 Apron (Ea.) \$25.00 \$22.00 \$30.03 Apron (Ea.) \$25.00 \$22.00 \$30.03 Apron (Ea.) \$25.00 \$20.00 \$30.03 Apron (Ea.) \$25.00 \$25.00 \$30.03 Apron (Ea.) \$25.00 \$30.00 \$30.03 Apron (Ea.) \$30.00 \$30.00 \$30.03 Apron (Ea.) \$30.00 \$30.00 \$30.03 Apron (Ea.) \$30.00 \$30.00 \$30.00 Apron (Ea.) \$30.00 \$30.00 Apron (Ea.) \$30.00 \$30.00 Apron (Ea.) \$3	METAL CULVERTS:				Spiral
Apron (Ea.)	12" 16 Ga. CMP/Culvert (Ft.)	\$7.25	\$6.15	\$7.30	\$7.30
15" 16 150	/Band (Bd.)	\$6.25	\$6.25	\$10.95	\$10.95
Band (Bd.) \$7.50 \$7.50 \$13.77 Apron (Ea.) \$43.50 \$57.15 18" 16 Ga. CMP/Culvert (Ft.) \$10.60 \$9.25 \$10.91 Band (Bd.) \$9.40 \$9.40 \$9.40 \$16.37 Apron (Ea.) \$56.25 \$56.25 \$74.00 21" 16 Ga. CMP/Culvert (Ft.) \$12.30 \$10.50 \$12.63 Band (Bd.) \$10.65 \$10.65 \$18.95 Apron (Ea.) \$68.50 \$68.50 \$89.10 24" 16 Ga. CMP/Culvert (Ft.) \$14.15 \$11.75 \$14.60 Apron (Ea.) \$68.50 \$68.50 \$89.10 24" 16 Ga. CMP/Culvert (Ft.) \$14.15 \$11.75 \$14.60 Apron (Ea.) \$55.25 \$55.25 \$95.25 Apron (Ea.) \$55.25 \$55.25 \$95.25 Apron (Ea.) \$18.75 \$18.50 \$22.55 Band (Bd.) \$18.75 \$18.75 \$33.83 Apron (Ea.) \$150.00 \$150.00 \$166.35 Apron (Ea.) \$25.90 \$22.25 \$26.90 Apron (Ea.) \$25.90 \$22.25 \$26.90 Apron (Ea.) \$230.00 \$230.00 \$300.30 A8" 12 Ga. CMP/Culvert (Ft.) \$48.00 \$40.00 \$50.35 Apron (Ea.) \$230.00 \$230.00 \$300.30 A8" 12 Ga. CMP/Culvert (Ft.) \$77.00 \$64.00 \$50.75 Apron (Ea.) \$355.50 \$565.00 \$555.00 Apron (Ea.) \$355.00 \$555.00 \$565.02 Apron (Ea.) \$30.00 \$30.00 \$30.03 Apron (Ea.) \$30.00 \$30.00 \$30.03 Apron (Ea.) \$30.00 \$30.00 \$30.03 Apron (Ea.) \$41.00 \$77.53 Apron (Ea.) \$30.00 \$30.00 \$30.03 Apron (Ea.) \$30.00 \$30.00 \$30.00 Apron (Ea.) \$30.00 Apron (Ea.) \$30.00 Apron (Ea.) \$30.00	/Apron (Ea.)	\$35.45		\$44.95	\$44.95
(/Band (Bd.) \$7.50 \$7.50 \$13.77 /Apron (Ea.) \$43.50 \$57.15 18" 16 Ga. CMP/Culvert (Ft.) \$10.60 \$9.25 \$10.91 // (/Band (Bd.) \$9.40 \$9.40 \$9.40 \$16.37 // (/Apron (Ea.) \$56.25 \$56.25 \$74.00 21" 16 Ga. CMP/Culvert (Ft.) \$12.30 \$10.50 \$12.63 // (/Band (Bd.) \$10.65 \$10.55 \$18.95 // (/Apron (Ea.) \$68.50 \$68.50 \$89.10 // (/Apron (Ea.) \$68.50 \$68.50 \$89.10 // (/Apron (Ea.) \$68.50 \$68.50 \$89.10 // (/Apron (Ea.) \$11.95 \$11.95 \$21.90 // (/Apron (Ea.) \$11.95 \$11.95 \$21.90 // (/Apron (Ea.) \$18.75 \$18.50 \$22.55 // (/Apron (Ea.) \$18.75 \$18.75 \$18.50 \$22.55 // (/Apron (Ea.) \$15.00 \$150.00 \$166.35 // (/Apron (Ea.) \$150.00 \$150.00 \$166.35 // (/Apron (Ea.) \$150.00 \$150.00 \$166.35 // (/Apron (Ea.) \$22.50 \$22.50 \$40.35 // (/Apron (Ea.) \$230.00 \$230.00 \$300.30 // (/Apron (Ea.) \$230.00 \$230.00 \$300.30 // (/Apron (Ea.) \$230.00 \$230.00 \$300.30 // (/Apron (Ea.) \$300.00 \$300.00 // (/Apron (Ea.)					\$9.18
Apron (Ea.) \$43.50 \$43.50 \$57.15 18" 16 Ga. CMP/Culvert (Ft.) \$10.60 \$9.25 \$10.91 Apron (Ea.) \$56.25 \$56.25 \$74.00 21" 16 Ga. CMP/Culvert (Ft.) \$12.30 \$10.55 \$12.63 Apron (Ea.) \$56.25 \$56.25 \$74.00 21" 16 Ga. CMP/Culvert (Ft.) \$12.30 \$10.55 \$12.63 Apron (Ea.) \$68.50 \$68.50 \$89.10 Apron (Ea.) \$68.50 \$68.50 \$89.10 Apron (Ea.) \$68.50 \$68.50 \$89.10 Apron (Ea.) \$41.15 \$11.75 \$14.60 Apron (Ea.) \$48.25 \$85.25 \$110.45 Apron (Ea.) \$48.25 \$85.25 \$110.45 Apron (Ea.) \$48.25 \$85.25 \$110.45 Apron (Ea.) \$11.95 \$11.95 \$11.95 Apron (Ea.) \$150.00 \$150.00 \$156.35 Apron (Ea.) \$150.00 \$150.00 \$156.35 Apron (Ea.) \$22.50 \$22.25 \$26.90 Apron (Ea.) \$22.50 \$22.25 \$26.90 Apron (Ea.) \$22.50 \$22.25 \$40.35 Apron (Ea.) \$22.50 \$22.25 \$40.35 Apron (Ea.) \$23.00 \$40.00 \$50.35 Apron (Ea.) \$585.00 \$585.00 \$585.00 Apron (Ea.) \$585.00 \$585.00 \$11.54 \$1.00 Apron (Ea.) \$50.00 \$10.00 \$10.00 Apron (Ea.) \$50.00 \$10.00 \$10.00 Apron (Ea.) \$50.00 \$10.25.00 \$1.172.00 \$1.00 Apron (Ea.) \$50.00 \$1.025.00 \$1.172.00 \$1.00 Apron (Ea.) \$0.00 \$1.00 \$1.00 \$1.00 Apron (Ea.) \$0.00 \$1.00 Apron (Ea.) \$0.00 \$1.00 Apron (Ea.) \$1.50 Apron (Ea.)					\$13.77
18" 16 Ga. CMP/Culvert (Ft.) \$10.60 \$9.25 \$10.91	,				\$57.15
					\$10.91
Apron (Ea.)					\$16.37
21" 16 Ga. CMP/Culvert (Ft.) \$12.30 \$10.50 \$12.63	/=====				\$74.00
	, , ,				\$12.63
Agron (Ea.)	, , ,				\$18.95
24" 16 Ga. CMP/Culvert (Ft.) \$14.15 \$11.75 \$14.60	, , , ,				\$89.10
Band (Bd.) \$11.95 \$11.95 \$21.90	. 1				\$14.60
Apron (Ea.)	, , ,				\$21.90
30" 14 Ga. CMP/Culvert (Ft.) \$21.75 \$18.50 \$22.55 /Band (Bd.) \$18.75 \$18.75 \$33.83 /Apron (Ea.) \$150.00 \$150.00 \$150.00 \$166.35 \$36" 14 Ga. CMP/Culvert (Ft.) \$25.90 \$22.25 \$26.90 /Band (Bd.) \$22.50 \$22.50 \$40.35 /Apron (Ea.) \$230.00 \$230.00 \$300.30	, , ,				
Band (Bd.) \$18.75 \$18.75 \$33.83 Apron (Ea.) \$150.00 \$150.00 \$186.35 36" 14 Ga. CMP/Culvert (Ft.) \$25.99 \$22.25 \$26.90 Band (Bd.) \$22.50 \$22.50 \$40.35 Apron (Ea.) \$230.00 \$230.00 \$300.30 48" 12 Ga. CMP/Culvert (Ft.) \$48.00 \$40.00 \$50.35 ABand (Bd.) \$441.00 \$41.00 \$75.53 Apron (Ea.) \$585.00 \$585.00 \$585.00 \$659.25 60" 10 Ga. CMP/Culvert (Ft.) \$77.00 \$64.00 \$80.77 Apron (Ea.) \$65.00 \$65.00 \$161.54 Apron (Ea.) \$1,025.00 \$1,025.00 \$1,172.00 \$1 Band (Bd.) \$65.00 \$65.00 \$161.54 Apron (Ea.) \$1,025.00 \$1,025.00 \$1,172.00 \$1 Band (Bd.) \$0.00 \$0.00 \$0.00 Apron (Ea.) \$1,025.00 \$1,025.00 \$1,172.00 \$1 Band (Bd.) \$0.00 \$0.00 \$0.00 Apron (Ea.) \$1,025.00 \$1,025.00 \$1,172.00 \$1 Apron (Ea.) \$1,025.00 \$1,025.00 \$1,172.00 \$1 Band (Bd.) \$0.00 \$0.00 \$0.00 \$1,025.00 Apron (Ea.) \$1,025.00 \$1,025.00 \$1,172.00 \$1 Band (Bd.) \$96.00 \$96.00 \$1,025.00 \$1,025.00 Apron (Ea.) \$1,895.00 \$1,895.00 \$1,650.50 \$1 HIGH DENS. POLYETH. PIPE: Corr. Inside Dual - Wall Corr. Inside Dual - Vall Corr. Inside Corr. Inside Corr. Inside Co					\$110.45
Apron (Ea.) \$150.00 \$186.35 36" 14 Ga. CMP/Culvert (Ft.) \$25.90 \$22.25 \$26.90 Apron (Ea.) \$22.50 \$22.50 \$22.50 \$40.35 Apron (Ea.) \$230.00 \$230.00 \$300.30 \$48" 12 Ga. CMP/Culvert (Ft.) \$448.00 \$44.00 \$50.35 Apron (Ea.) \$48.00 \$44.00 \$50.35 Apron (Ea.) \$48.00 \$44.00 \$50.35 Apron (Ea.) \$585.00 \$48.00 \$44.00 \$575.53 Apron (Ea.) \$585.00 \$585.00 \$659.25 \$60" 100 Ga. CMP/Culvert (Ft.) \$77.00 \$64.00 \$80.77 Apron (Ea.) \$65.00 \$65.00 \$161.54 \$65.00 \$65.00 \$161.54 \$65.00 \$65.00 \$161.54 \$65.00 \$65.00 \$161.54 \$65.00 \$65.00 \$161.54 \$65.00 \$65.00 \$161.54 \$65.00 \$65.00 \$161.54 \$65.00 \$65.00 \$161.54 \$65.00 \$65.00 \$161.54 \$65.00 \$65.00 \$161.54 \$65.00 \$65.00 \$161.54 \$65.00 \$65.00 \$161.54 \$65.00 \$65.00 \$161.54 \$65.00 \$65.00 \$161.54 \$65.00 \$65.00 \$161.54 \$65.00 \$65.00 \$161.54 \$65.00 \$65.00 \$161.54 \$65.00 \$65.00 \$10.05.0					\$22.55
36" 14 Ga. CMP/Culvert (Ft.) \$25.90 \$22.25 \$26.90 // Band (Bd.) \$22.50 \$22.50 \$40.35 // Apron (Ea.) \$230.00 \$230.00 \$300.30 \$3					\$33.83
Band (Bd.) \$22.50 \$22.50 \$40.35 Apron (Ea.) \$230.00 \$230.00 \$300.30 48" 12 Ga. (MP/Culvert (Ft.) \$48.00 \$40.00 \$50.35 Agand (Bd.) \$41.00 \$41.00 \$75.53 Apron (Ea.) \$585.00 \$585.00 \$659.25 60" 10 Ga. (MP/Culvert (Ft.) \$77.00 \$64.00 \$80.77 Agand (Bd.) \$65.00 \$65.00 \$161.54 Apron (Ea.) \$1,025.00 \$1,172.00 \$1,172.00 \$1,172.00 B2" 10 Ga. (MP/Culvert (Ft.) no bid no bid \$96.43 Agand (Bd.) no bid no bid \$192.86 \$1,172.00 \$			·		\$186.35
Apron (Ea.)	, , ,			1	\$26.90
48" 12 Ga. CMP/Culvert (Ft.)	, , ,				\$40.35
Band (Bd.) \$41.00 \$41.00 \$75.53 Apron (Ea.) \$\$85.00 \$585.00 \$659.25 60" 10 Ga. CMP/Culvert (Ft.) \$77.00 \$64.00 \$80.77 Band (Bd.) \$65.00 \$65.00 \$161.54 Apron (Ea.) \$1,025.00 \$1,025.00 \$1,172.00 \$1,025.00 Apron (Ea.) \$1,025.00 \$1,025.00 \$1,172.00 \$1,025.00 Apron (Ea.) \$1,025.00 \$1,025.00 \$1,172.00 \$1,025.00 Apron (Ea.) \$1,005.00 \$1,025.00 \$1,172.00 \$1,025.00 Apron (Ea.) \$1,005.00 \$1,005.00 \$1,172.00 \$1,005.00 Apron (Ea.) \$1,005.00 \$1,005.00 \$1,172.00 \$1,005.00 Apron (Ea.) \$1,005.00 \$1,005.00 \$1,005.00 Apron (Ea.) \$1,005.00 \$1,005.00 \$1,005.00 Apron (Ea.) \$1,895.00 \$1,895.00 \$1,505.00 \$1,505.00 Apron (Ea.) \$1,895.00 \$1,895.00 \$1,505.00 \$1,505.00 Apron (Ea.) \$4.25 \$4.95 Apron (Ea.) \$4.25 \$4.95 Apron (Ea.) \$4.25 \$4.95 Apron (Ea.) \$5.25 \$6.95 Apron (Ea.) \$5.95 \$6.95 Apron (Ea.) \$5.95 \$6.95 Apron (Ea.) \$11.75 \$6.95 Apron (Ea.) \$1.95.00 \$1,505.00				1	\$300.30
Apron (Ea.)	,				\$50.35
60" 10 Ga. CMP/Culvert (Ft.) \$77.00 \$64.00 \$80.77 // Band (Bd.) \$65.00 \$65.00 \$161.54 // Apron (Ea.) \$1,025.00 \$1,025.00 \$1,025.00 82" 10 Ga. CMP/Culvert (Ft.) no bid no bid \$96.43 // Band (Bd.) no bid no bid \$192.86 // Band (Bd.) no bid no bid \$1,396.60 \$1 84" 10 Ga. CMP/Culvert (Ft.) \$125.00 \$95.00 \$11.7.50 // Band (Bd.) no bid no bid \$1,396.60 \$1 84" 10 Ga. CMP/Culvert (Ft.) \$125.00 \$95.00 \$112.50 \$1 // Band (Bd.) \$96.00 \$95.00 \$112.50 \$1 // Band (Bd.) \$96.00 \$96.00 \$225.00 \$1 // Band (Bd.) \$96.00 \$96.00 \$225.00 \$1 // Apron (Ea.) \$1,895.00 \$1,895.00 \$1,650.50 \$1 IIGH DENS. POLYETH. PIPE: Corr. Inside Dual - Wall Corr. Inside Dual - Vall Corr. Insi	/Band (Bd.)	\$41.00	\$41.00	\$75.53	\$75.53
Band (Bd.) \$65.00 \$65.00 \$101.54 Apron (Ea.) \$1,025.00 \$1,025.00 \$1,172.00 \$1 Band (Bd.) no bid no bid \$96.43 Band (Bd.) no bid no bid \$192.86 Apron (Ea.) no bid no bid \$192.86 Apron (Ea.) no bid no bid \$1,396.60 \$1 B4" 10 Ga. CMP/Culvert (Ft.) \$125.00 \$95.00 \$112.50 B4" 10 Ga. CMP/Culvert (Ft.) \$125.00 \$95.00 \$225.00 Apron (Ea.) \$1,895.00 \$96.00 \$225.00 Apron (Ea.) \$1,895.00 \$1,895.00 \$1,650.50 \$1 Time value of the properties of the proper	/Apron (Ea.)	\$585.00	\$585.00	\$659.25	\$659.25
Apron (Ea.) \$1,025.00 \$1,025.00 \$1,172.00 \$1	60" 10 Ga. CMP/Culvert (Ft.)	\$77.00	\$64.00	\$80.77	\$80.77
82" 10 Ga. CMP/Culvert (Ft.) /Band (Bd.) /Band (Bd.) /Apron (Ea.) 84" 10 Ga. CMP/Culvert (Ft.) \$4" 10 Ga. CmP/Culvert (Ft	/Band (Bd.)	\$65.00	\$65.00	\$161.54	\$161.54
Band Bd.	/Apron (Ea.)	\$1,025.00	\$1,025.00	\$1,172.00	\$1,172.00
Band Bd.	82" 10 Ga. CMP/Culvert (Ft.)	no bid	no bid	\$96.43	\$96.43
Apron (Ea.)		no bid	no bid		\$192.86
84" 10 Ga. CMP/Culvert (Ft.) \$125.00 \$95.00 \$112.50 \$112.50 \$1895.00 \$96.00 \$225.00 \$14,650.50 \$1,650.50	,				\$1,396.60
Band (Bd.)	, , , ,				\$112.50
Apron (Ea.)					\$225.00
HIGH DENS. POLYETH. PIPE: Corr. Inside Dual - Wall 10" x 20' Solid Pipe (Ft.) \$4.95	,				\$1,650.50
10" x 20' Solid Pipe (Ft.) /Coupling (Ea.) /Apron (Ea.) 12" x 20' Solid Pipe (Ft.) /Coupling (Ea.) /Apron (Ea.) /Coupling (Ea.) /Apron (Ea.) /Apron (Ea.) 15" x 20' Solid Pipe (Ft.) /Coupling (Ea.) /Apron (Ea.) /Apr					Dual - Wall
/Coupling (Ea.) /Apron (Ea.) 12" x 20' Solid Pipe (Ft.) (Coupling (Ea.) /Apron (Ea.) /Apron (Ea.) /Apron (Ea.) /Apron (Ea.) /Apron (Ea.) 15" x 20' Solid Pipe (Ft.) /Apron (Ea.) /Coupling (Ea.) /Apron (Ea.					
/Apron (Ea.) no bid 12" x 20' Solid Pipe (Ft.) \$5.25 /Coupling (Ea.) \$5.95 /Apron (Ea.) \$96.95 15" x 20' Solid Pipe (Ft.) \$7.25 /Coupling (Ea.) \$96.95 18" x 20" Solid Pipe (Ft.) \$10.95 /Coupling (Ea.) \$15.95 /Apron (Ea.) \$15.95 /Coupling (Ea.) \$15.95 /Coupling (Ea.) \$13.95 /Apron (Ea.) \$234.95 30" x 20' Solid Pipe (Ft.) \$26.95 /Coupling (Ea.) \$70.95 /Apron (Ea.) \$32.95 /Apron (Ea.) \$32.95 /Apron (Ea.) \$78.95	1 \ /				
12" x 20' Solid Pipe (Ft.) \$5.25 /Coupling (Ea.) \$5.95 /Apron (Ea.) \$96.95 15" x 20' Solid Pipe (Ft.) \$7.25 /Coupling (Ea.) \$11.75 /Apron (Ea.) \$96.95 18" x 20" Solid Pipe (Ft.) \$10.95 /Coupling (Ea.) \$15.95 /Apron (Ea.) \$15.95 /Apron (Ea.) \$15.95 /Apron (Ea.) \$15.95 /Apron (Ea.) \$15.95 /Coupling (Ea.) \$15.95 /Coupling (Ea.) \$15.95 /Apron (Ea.) \$195.95 24" x 20' Solid Pipe (Ft.) \$26.95 /Apron (Ea.) \$234.95 30" x 20' Solid Pipe (Ft.) \$26.95 /Coupling (Ea.) \$70.95 /Apron (Ea.) \$32.95 /Apron (Ea.) \$32.95 /Apron (Ea.) \$78.95 /Apron (Ea.) \$79.95 /Apron	, , , ,				
/Coupling (Ea.) \$5.95 /Apron (Ea.) \$96.95 15" x 20' Solid Pipe (Ft.) \$7.25 /Coupling (Ea.) \$11.75 /Apron (Ea.) \$96.95 18" x 20" Solid Pipe (Ft.) \$10.95 /Coupling (Ea.) \$15.95 /Apron (Ea.) \$15.95 /Apron (Ea.) \$15.95 /Apron (Ea.) \$15.95 /Apron (Ea.) \$15.95 /Coupling (Ea.) \$15.95 /Coupling (Ea.) \$15.95 /Coupling (Ea.) \$195.95 24" x 20' Solid Pipe (Ft.) \$26.95 /Apron (Ea.) \$234.95 30" x 20' Solid Pipe (Ft.) \$26.95 /Coupling (Ea.) \$70.95 /Apron (Ea.) \$32.95 /Apron (Ea.) \$32.95 /Apron (Ea.) \$78.95 /Apron (Ea.) \$79.95 /Apro					
/Apron (Ea.) \$96.95 15" x 20' Solid Pipe (Ft.) \$7.25 /Coupling (Ea.) \$11.75 /Apron (Ea.) \$96.95 18" x 20" Solid Pipe (Ft.) \$10.95 /Coupling (Ea.) \$15.95 /Apron (Ea.) \$15.95 /Apron (Ea.) \$15.95 /Apron (Ea.) \$15.95 24" x 20' Solid Pipe (Ft.) \$15.95 /Coupling (Ea.) \$31.95 /Apron (Ea.) \$234.95 30" x 20' Solid Pipe (Ft.) \$26.95 /Coupling (Ea.) \$70.95 /Apron (Ea.) \$370.95 /Apron (Ea.) \$370.95 /Apron (Ea.) \$770.95 /Apron (Ea.)					
15" x 20' Solid Pipe (Ft.) \$7.25 /Coupling (Ea.) \$11.75 /Apron (Ea.) \$96.95 18" x 20" Solid Pipe (Ft.) \$10.95 /Coupling (Ea.) \$15.95 /Apron (Ea.) \$15.95 /Apron (Ea.) \$195.95 24" x 20' Solid Pipe (Ft.) \$195.95 /Apron (Ea.) \$15.95 /Apron (Ea.) \$15.95 /Apron (Ea.) \$15.95 /Apron (Ea.) \$234.95 30" x 20' Solid Pipe (Ft.) \$26.95 /Coupling (Ea.) \$70.95 /Apron (Ea.) \$575.95 36" x 20' Solid Pipe (Ft.) \$32.95 /Coupling (Ea.) \$78.95 /Apron (Ea.) \$575.95 H.D. POLYETH. PIPE (LNR): 15" x 20' Solid Pipe (Ft.) \$21.95 24" x 20' Solid Pipe (Ft.) \$39.95 30" x 20' Solid Pipe (Ft.) \$56.95 36" x 20' Solid Pipe (Ft.) \$56.95 36" x 20' Solid Pipe (Ft.) \$96.95	, , ,				
/Coupling (Ea.) \$11.75 //Apron (Ea.) \$96.95 18" x 20" Solid Pipe (Ft.) \$10.95 /Coupling (Ea.) \$15.95 /Apron (Ea.) \$15.95 /Apron (Ea.) \$195.95 24" x 20' Solid Pipe (Ft.) \$15.95 /Coupling (Ea.) \$31.95 /Apron (Ea.) \$234.95 30" x 20' Solid Pipe (Ft.) \$26.95 /Coupling (Ea.) \$70.95 /Apron (Ea.) \$575.95 36" x 20' Solid Pipe (Ft.) \$32.95 /Coupling (Ea.) \$78.95 /Apron (Ea.) \$575.95 H.D. POLYETH. PIPE (LNR): 15" x 20' Solid Pipe (Ft.) \$19.95 18" x 20' Solid Pipe (Ft.) \$21.95 24" x 20' Solid Pipe (Ft.) \$39.95 30" x 20' Solid Pipe (Ft.) \$39.95 30" x 20' Solid Pipe (Ft.) \$39.95 30" x 20' Solid Pipe (Ft.) \$56.95 36" x 20' Solid Pipe (Ft.) \$56.95 36" x 20' Solid Pipe (Ft.) \$96.95					
/Apron (Ea.) \$96.95 18" x 20" Solid Pipe (Ft.) \$10.95 /Coupling (Ea.) \$15.95 /Apron (Ea.) \$15.95 24" x 20' Solid Pipe (Ft.) \$15.95 /Coupling (Ea.) \$15.95 /Coupling (Ea.) \$31.95 /Apron (Ea.) \$234.95 30" x 20' Solid Pipe (Ft.) \$26.95 /Coupling (Ea.) \$77.95 /Apron (Ea.) \$575.95 36" x 20' Solid Pipe (Ft.) \$32.95 /Coupling (Ea.) \$78.95 /Apron (Ea.) \$575.95 36" x 20' Solid Pipe (Ft.) \$32.95 /Apron (Ea.) \$575.95 ### Apron (Ea.) \$575.95 #### Apron (Ea.) \$575.95 ##################################					
18" x 20" Solid Pipe (Ft.) /Coupling (Ea.) /Apron (Ea.) 24" x 20' Solid Pipe (Ft.) /Apron (Ea.) 3195.95 /Apron (Ea.) 30" x 20' Solid Pipe (Ft.) /Coupling (Ea.) /Apron (Ea.) 30" x 20' Solid Pipe (Ft.) /Coupling (Ea.) /Apron (Ea.) 30" x 20' Solid Pipe (Ft.) /Apron (Ea.) 36" x 20' Solid Pipe (Ft.) /Coupling (Ea.) /Apron (Ea.) \$575.95 ### 20' Solid Pipe (Ft.) \$19.95 18" x 20' Solid Pipe (Ft.) \$39.95 30" x 20' Solid Pipe (Ft.) \$56.95 36" x 20' Solid Pipe (Ft.) \$96.95	/Coupling (Ea.)		\$11.75		
/Coupling (Ea.) \$15.95 /Apron (Ea.) \$195.95 24" x 20' Solid Pipe (Ft.) \$15.95 /Coupling (Ea.) \$31.95 /Apron (Ea.) \$234.95 30" x 20' Solid Pipe (Ft.) \$26.95 /Coupling (Ea.) \$70.95 /Apron (Ea.) \$32.95 /Apron (Ea.) \$32.95 /Coupling (Ea.) \$78.95 /Apron (Ea.) \$575.95 36" x 20' Solid Pipe (Ft.) \$32.95 /Coupling (Ea.) \$78.95 /Apron (Ea.) \$575.95 H.D. POLYETH. PIPE (LNR): 15" x 20' Solid Pipe (Ft.) \$19.95 18" x 20' Solid Pipe (Ft.) \$39.95 30" x 20' Solid Pipe (Ft.) \$39.95 30" x 20' Solid Pipe (Ft.) \$39.95 30" x 20' Solid Pipe (Ft.) \$56.95 36" x 20' Solid Pipe (Ft.) \$96.95	/Apron (Ea.)		\$96.95		<u> </u>
/Coupling (Ea.) \$15.95 /Apron (Ea.) \$195.95 24" x 20' Solid Pipe (Ft.) \$15.95 /Coupling (Ea.) \$31.95 /Apron (Ea.) \$234.95 30" x 20' Solid Pipe (Ft.) \$26.95 /Coupling (Ea.) \$70.95 /Apron (Ea.) \$32.95 /Apron (Ea.) \$32.95 /Coupling (Ea.) \$78.95 /Apron (Ea.) \$575.95 36" x 20' Solid Pipe (Ft.) \$32.95 /Coupling (Ea.) \$78.95 /Apron (Ea.) \$575.95 H.D. POLYETH. PIPE (LNR): 15" x 20' Solid Pipe (Ft.) \$19.95 18" x 20' Solid Pipe (Ft.) \$39.95 30" x 20' Solid Pipe (Ft.) \$39.95 30" x 20' Solid Pipe (Ft.) \$39.95 30" x 20' Solid Pipe (Ft.) \$56.95 36" x 20' Solid Pipe (Ft.) \$96.95	18" x 20" Solid Pipe (Ft.)		\$10.95		
/Apron (Ea.) \$195.95 24" x 20' Solid Pipe (Ft.) \$15.95 /Coupling (Ea.) \$31.95 /Apron (Ea.) \$234.95 30" x 20' Solid Pipe (Ft.) \$26.95 /Coupling (Ea.) \$70.95 /Apron (Ea.) \$575.95 36" x 20' Solid Pipe (Ft.) \$32.95 /Coupling (Ea.) \$78.95 /Apron (Ea.) \$575.95 H.D. POLYETH. PIPE (LNR): 15" x 20' Solid Pipe (Ft.) \$19.95 18" x 20' Solid Pipe (Ft.) \$21.95 24" x 20' Solid Pipe (Ft.) \$39.95 30" x 20' Solid Pipe (Ft.) \$39.95 30" x 20' Solid Pipe (Ft.) \$39.95 30" x 20' Solid Pipe (Ft.) \$56.95 36" x 20' Solid Pipe (Ft.) \$96.95	1 \ /				
24" x 20' Solid Pipe (Ft.) \$15.95 /Coupling (Ea.) \$31.95 /Apron (Ea.) \$234.95 30" x 20' Solid Pipe (Ft.) \$26.95 /Coupling (Ea.) \$70.95 /Apron (Ea.) \$575.95 36" x 20' Solid Pipe (Ft.) \$32.95 /Coupling (Ea.) \$78.95 /Coupling (Ea.) \$78.95 /Apron (Ea.) \$575.95 H.D. POLYETH. PIPE (LNR): 15" x 20' Solid Pipe (Ft.) \$19.95 18" x 20' Solid Pipe (Ft.) \$21.95 24" x 20' Solid Pipe (Ft.) \$39.95 30" x 20' Solid Pipe (Ft.) \$56.95 36" x 20' Solid Pipe (Ft.) \$96.95					
/Coupling (Ea.) \$31.95 /Apron (Ea.) \$234.95 30" x 20' Solid Pipe (Ft.) \$26.95 /Coupling (Ea.) \$70.95 /Apron (Ea.) \$575.95 36" x 20' Solid Pipe (Ft.) \$32.95 /Coupling (Ea.) \$78.95 /Coupling (Ea.) \$78.95 /Apron (Ea.) \$575.95 H.D. POLYETH. PIPE (LNR): 15" x 20' Solid Pipe (Ft.) \$19.95 18" x 20' Solid Pipe (Ft.) \$21.95 24" x 20' Solid Pipe (Ft.) \$39.95 30" x 20' Solid Pipe (Ft.) \$56.95 36" x 20' Solid Pipe (Ft.) \$96.95					
/Apron (Ea.) \$234.95 30" x 20' Solid Pipe (Ft.) \$26.95 /Coupling (Ea.) \$70.95 /Apron (Ea.) \$575.95 36" x 20' Solid Pipe (Ft.) \$32.95 /Coupling (Ea.) \$78.95 /Apron (Ea.) \$575.95 H.D. POLYETH. PIPE (LNR): 15" x 20' Solid Pipe (Ft.) \$19.95 18" x 20' Solid Pipe (Ft.) \$21.95 24" x 20' Solid Pipe (Ft.) \$39.95 30" x 20' Solid Pipe (Ft.) \$56.95 36" x 20' Solid Pipe (Ft.) \$96.95					
30" x 20' Solid Pipe (Ft.) \$26.95 /Coupling (Ea.) \$70.95 /Apron (Ea.) \$575.95 36" x 20' Solid Pipe (Ft.) \$32.95 /Coupling (Ea.) \$78.95 /Apron (Ea.) \$575.95 ### Apron (Ea.) \$575.95 ### Apron (Ea.) \$575.95 #### Billion (Ea.) \$19.95 ##################################					
/Coupling (Ea.) \$70.95 /Apron (Ea.) \$575.95 36" x 20' Solid Pipe (Ft.) \$32.95 /Coupling (Ea.) \$78.95 /Apron (Ea.) \$575.95 H.D. POLYETH. PIPE (LNR): 15" x 20' Solid Pipe (Ft.) \$19.95 18" x 20' Solid Pipe (Ft.) \$21.95 24" x 20' Solid Pipe (Ft.) \$39.95 30" x 20' Solid Pipe (Ft.) \$56.95 36" x 20' Solid Pipe (Ft.) \$96.95					
/Apron (Ea.) \$575.95 36" x 20' Solid Pipe (Ft.) \$32.95 /Coupling (Ea.) \$78.95 /Apron (Ea.) \$575.95 H.D. POLYETH. PIPE (LNR): 15" x 20' Solid Pipe (Ft.) \$19.95 18" x 20' Solid Pipe (Ft.) \$21.95 24" x 20' Solid Pipe (Ft.) \$39.95 30" x 20' Solid Pipe (Ft.) \$56.95 36" x 20' Solid Pipe (Ft.) \$96.95	1 \ /				
36" x 20' Solid Pipe (Ft.) \$32.95 /Coupling (Ea.) \$78.95 /Apron (Ea.) \$575.95 H.D. POLYETH. PIPE (LNR): 15" x 20' Solid Pipe (Ft.) \$19.95 18" x 20' Solid Pipe (Ft.) \$21.95 24" x 20' Solid Pipe (Ft.) \$39.95 30" x 20' Solid Pipe (Ft.) \$56.95 36" x 20' Solid Pipe (Ft.) \$96.95	, , ,				
/Coupling (Ea.) \$78.95 /Apron (Ea.) \$575.95 H.D. POLYETH. PIPE (LNR): 15" x 20' Solid Pipe (Ft.) \$19.95 18" x 20' Solid Pipe (Ft.) \$21.95 24" x 20' Solid Pipe (Ft.) \$39.95 30" x 20' Solid Pipe (Ft.) \$56.95 36" x 20' Solid Pipe (Ft.) \$96.95					
/Apron (Ea.) \$575.95 H.D. POLYETH. PIPE (LNR): 15" x 20' Solid Pipe (Ft.) \$19.95 18" x 20' Solid Pipe (Ft.) \$21.95 24" x 20' Solid Pipe (Ft.) \$39.95 30" x 20' Solid Pipe (Ft.) \$56.95 36" x 20' Solid Pipe (Ft.) \$96.95					
H.D. POLYETH. PIPE (LNR): 15" x 20' Solid Pipe (Ft.) 18" x 20' Solid Pipe (Ft.) 24" x 20' Solid Pipe (Ft.) 30" x 20' Solid Pipe (Ft.) 30" x 20' Solid Pipe (Ft.) \$56.95 36" x 20' Solid Pipe (Ft.) \$96.95	, , , ,				
15" x 20' Solid Pipe (Ft.) \$19.95 18" x 20' Solid Pipe (Ft.) \$21.95 24" x 20' Solid Pipe (Ft.) \$39.95 30" x 20' Solid Pipe (Ft.) \$56.95 36" x 20' Solid Pipe (Ft.) \$96.95	/Apron (Ea.)		\$3/3.93		
15" x 20' Solid Pipe (Ft.) \$19.95 18" x 20' Solid Pipe (Ft.) \$21.95 24" x 20' Solid Pipe (Ft.) \$39.95 30" x 20' Solid Pipe (Ft.) \$56.95 36" x 20' Solid Pipe (Ft.) \$96.95	H.D. POLYETH, PTPF (I NR)				
18" x 20' Solid Pipe (Ft.) \$21.95 24" x 20' Solid Pipe (Ft.) \$39.95 30" x 20' Solid Pipe (Ft.) \$56.95 36" x 20' Solid Pipe (Ft.) \$96.95		\$19.95			
24" x 20' Solid Pipe (Ft.) \$39.95 30" x 20' Solid Pipe (Ft.) \$56.95 36" x 20' Solid Pipe (Ft.) \$96.95		·			
30" x 20' Solid Pipe (Ft.) \$56.95 36" x 20' Solid Pipe (Ft.) \$96.95					
36" x 20' Solid Pipe (Ft.) \$96.95	1 \ /	1			
46 Y ZU SOUG PIOP (FT) 3 100 93					
10 A 20 Solid Lipe (LC) 4200.55	48" X 20" Solia Pipe (Ft.)	\$16	כב.ט		
Delivery Charge Per Mile \$2.40 INCLUDED	Delivery Charge Per Mile	\$2.40		INCLU	JDED
Location of Loading Point 3575 85th Ave. NE, St. Paul 1102 Sykes St., Albert Lea	Location of Loading Point	3575 85th Av	NF St Paul	1102 Sylves S	t Alhert Lea

Location of Loading Point

No Bidders Bond is Required

Recommendation:

Awarded To:

Accept both quotes



Agenda Item:					
Carver County Project No. 1404 - Mineral Aggregates					
Primary Originating Division/Dept: Public Works	Meeting Date: 4	/1/2014			
Contact: Lyndon Robjent Title: County E	ngineer/PW Director Consen				
Amount of Time Requested: minutes Presenter: Title:	Attachm	ents: • Yes • No			
Strategic Initiative: Communities: Create and maintain safe, healthy, and livable commun	ities				
BACKGROUND/JUSTIFICATION: The purpose of this project is to obtain competitive prices for mineral aggregates for Carver County and various instrumentalities. The following instrumentalities are parties to this undertaking in addition to Carver County: Townships of Benton, Camden, Dahlgren, Hancock, Hollywood, Laketown, San Francisco, Waconia, Watertown & Y.A. and the Cities of Carver, Chanhassen, Chaska, Cologne, Mayer, New Germany, NYA, Victoria, Waconia and Watertown. Public Works uses these quotes to purchase material on an as needed basis. Purchase is based on low cost (not always low bid) and availability. Staff estimates transportation cost to compute the lowest cost based on where the material is needed. If material is out of stock from the lowest cost supplier, Public Works will select a different bidder or request additional quotes from others. ACTION REQUESTED: Accept all quotes and award to all bidders.					
FISCAL IMPACT: Included in current budget If "Other", specify:	FUNDING County Dollars =	\$54,500.00			
FTE IMPACT: None	Total	\$54,500.00			
Related Financial/FTE Comments: The 2014 sand budget (03-304-030-0000-6504) is \$4,500 purchase of sand and mineral aggregates throughout the year office use only: RBA 2014- 2474					

CARVER COUNTY - ABSTRACT OF BIDS PROJECT NO. 1404 MINERAL AGGREGATES

Bid Letting:		Sibley Aggregates	Wm. Mueller & Sons	Barton Sand and Gravel
Thurs., March 6, 2014		26239 State Hwy. 25	831 Park Avenue	7200 Hemlock Lane
2:30 P.M.		Belle Plaine, MN	Hamburg, MN	Maple Grove, MN
SUPPLIER LOADS:				
(1) F.A. 1 Sand	(ton)	\$4.35	\$3.80	
(2) F.A. 2 Buckshot	(ton)	\$11.00	\$12.45	
(3) F.A. 3 Buckshot	(ton)	no bid	no bid	
(4) F.A. 4 Buckshot	(ton)	no bid	no bid	
(5) Crushed Gravel Class 1	(ton)	\$6.10	\$6.85	
(6) Crushed Gravel Class 5	(ton)	\$5.25	\$6.00	\$5.50 (recycled matl)
COUNTY/INSTRUMENTAL	ITY LOA	DS:		
(7) Crushed Gravel Class 5				
Haul Per Ton Mile				
Loading Site		Inters. of CR 6 and 60 Sibley Co./Faxon Twp. 952-873-6326	Carver Pit 5213 Dahlgren Road 952-448-4175	12355 Chestnut Blvd. Shakopee, MN 952-445-9206
\$500.00 Bid Bond		yes	yes	yes

Recommend Award To:
Awarded To:

All vendors



Agenda Item:				
Carver County Project No. 1405 - Li	mestone Rock			
Primary Originating Division/Dept: Contact: Lyndon Robjent		gineer/PW Director	Meeting Date: 4/1/20 Item Type:	014
Contact: Lyndon Robjent	Title: County Eng	Sincer/1 W Director	Consent	
Amount of Time Requested:	minutes		Attachments	: ● Yes ○ No
Presenter:	Title:		Attachments	: Yes No
Strategic Initiative:				
Communities: Create and maintain safe, h	ealthy, and livable communiti	es		
following instrumentalities are partie Hancock, Hollywood, Laketown, San F Mayer, New Germany, NYA, Victoria, ACTION REQUESTED: Award bid to Bryan Rock Products.	rancisco, Waconia, Watert	·	•	_
FISCAL IMPACT: Included in curren	t budget	FUNDING		
If "Other", specify:		County Doll	ars =	\$236,000.00
FTE IMPACT: None		Total		\$236,000.00
Related Financial/FTE Comments: The 2014 seal coating and aggregat the year by Carver County will be ch			he purchase of li	mestone rock throughout
Office use only: RBA 2014 - 2475				

20

CARVER COUNTY - ABSTRACT OF BIDS PROJECT NO. 1405 LIMESTONE ROCK

Bid Letting:		Bryan Rock Products
Thurs., March 6, 2014		PO Box 215
2:30 P.M.		Shakopee, MN 55379
Quarried Pit Run Riprap	(ton)	\$28.40
1 1/2" to Dust Crushed Rock	(ton)	\$9.65
3/4" to Dust Crushed Rock	(ton)	\$9.65
3/4" Clean Crushed Rock	(ton)	\$17.20
1 1/2" Clean Crushed Rock	(ton)	\$17.20
3" Crushed Stone	(ton)	\$9.75
3" Clean Crushed Rock	(ton)	\$17.20
5/16" or 3/8" Washed Chip for Seal Coat	(ton)	\$17.20
Haul Per Ton Mile		\$1.45
Location of Pit & Phone No.		Shakopee Quarries Hwy. 41 and 169 952-445-1997
Bidders Bond - \$500.00		yes

Recommend Award To:
Awarded To:

Bryan Rock Products



Agenda Item:				
Carver County Project No. 1406 - Plant	Mixed Asphalt			
Primary Originating Division/Dept: Public Works Contact: Lyndon Robjent Title: County Engineer/F		Engineer/PW Director	Meeting Date: 4/1/ Item Type: Consent	2014
	utes Title:		Attachmen	ts: • Yes • No
Strategic Initiative: Communities: Create and maintain safe, health	ıy, and livable commu	nities		
BACKGROUND/JUSTIFICATION: The purpose of this project is to obtain control following instrumentalities are particular par	ses to this underta San Francisco, Wad oria, Waconia and V se material on an a cost to compute the	king in addition to Car conia, Watertown & Y.A. Vatertown. s needed basis. Purchas ne lowest cost based on	rver County: Tow and the Cities of the is based on low where the materia	rnships of Benton, Camde f Carver, Chanhassen, Chasl cost (not always low bid) a al is needed. If material is c
ACTION REQUESTED: Accept all quotes and award to all bidders				
FISCAL IMPACT: None If "Other", specify:		FUNDING County D		\$30,000.00
FTE IMPACT: None		Total		\$30,000.00
Related Financial/FTE Comments: The 2014 asphalt (03-304-030-0000-651 will be charged against this account.	5) budget is \$30,00	00. The purchase of asp	phalt throughout	the year by Carver County
Office use only: RBA 2014- 2476				

CARVER COUNTY - ABSTRACT OF BIDS

PROJECT NO. 1406

PLANT MIXED ASPHALT

Bid Letting: Thurs., March 6, 2014 2:30 P.M.	Chard Tiling/Sibley Aggregates 26239 State Hwy. 25 Belle Plaine, MN	Commercial Asphalt 7200 Hemlock Lane Maple Grove, MN	Wm. Mueller & Sons 831 Park Avenue Hamburg, MN	
Plant Mixed Asphalt (ton) 3/4"- for Primary Overlay Mix	\$55.75	\$45.60 \$50.45		Duffy Pit
Plant Mixed Asphalt (ton) 1/2"- for Leveling, Bit. Walk,	\$59.10	\$50.95	\$51.70	Duffy Pit
Plant Mixed Asphalt (ton) 1/2"- for Patching	\$59.50	\$50.45	\$54.10	Carver Plant
Plant Mixed Asphalt (ton) 3/8"- for Crack Patching/Patching	\$64.35	\$56.00	\$63.40 Carver Plant	
Plant Mixed Asphalt (ton) 98% / Crack Filling Mix	no bid	no bid	\$74.90	Carver Plant
Plant Mixed Asphalt (ton) Curb Mix w/ 4% Mineral Filler	no bid	no bid	no b	id
Plant Mixed Asphalt (ton) Winter Mix	no bid	\$110.00	\$130.00 Carver Plant	
Tack Coat (gal.)	\$5.00	\$35/five gallon pail	\$4.60	Hamburg Shop
Bituminous Debris (ton)	n/c	\$40/tandem load - \$60/semi	\$20/load	Carver Plant
Concrete Debris Clean (ton)	n/c	\$40/tandem load - \$60/semi	\$20/load Carver Plant	
Concrete Debris w/Rebar (ton)	\$3.50	\$40/tandem load - \$60/semi	\$100/load Carver Plant	
Haul Per Ton Mile	no bid	no bid	\$0.80	
Location of Pit	Intersection of CR 6 and 60 Sibley County/Faxon Road 952-873-6326	12355 Chestnut Blvd. Shakopee, MN 952-446-9206	Duffy Pit Carver Pit 23900 Scenic Byway 14060 CR 40 952-873-2788 952-448-6565	
\$500.00 Bid Bond	yes	yes	yes	5

Recommend Award To:

Awarded To:



Agenda Item:				
Carver County Project No. 1409 - Rent	al Equipment			
Primary Originating Division/Dept: Pub		(5) (1)	Meeting Date: 4/1/201 Item Type:	14
Contact: Lyndon Robjent	Title: County Engine	eer/PW Director	Consent	
Amount of Time Requested: mi	nutes Title:		Attachments:	• Yes C No
Strategic Initiative: Communities: Create and maintain safe, healt	thy, and livable communities			
BACKGROUND/JUSTIFICATION: The purpose of this project is to obtain needed basis for highway maintenance a County Web Site and interested vendors Portfolios and rental rates are available a ACTION REQUESTED: Accept all quotes.	nd operations. Public Wor submit their equipment lis	ks advertises our list of ts and rental rates.		
FISCAL IMPACT: None If "Other", specify:		FUNDING County Dollars	s =	\$30,000.00
FTE IMPACT: None		Total		\$30,000.00
Related Financial/FTE Comments: The total 2014 equipment rental (03- against this account.	804-030-0000-6340) budg	get is \$30,000. The co	ost of actual rer	ntal use will be charged
Office use only: RBA 2014- 2477				

24

CARVER COUNTY - ABSTRACT OF BIDS/QUOTES PROJECT NO. 1409 RENTAL EQUIPMENT (5/1/14 - 4/30/15)

Bid Letting: Thurs., March 6, 2014 2:30 P.M.

Bidder's Name	Address	Contact	Phone Numbers	Time Frame (COI) (on file - current)
Hertz Equipment Rental	800 E. 18th St., Kansas City, MO 64108	Jason Oosterbeek	239-552-5714	1/1/13 - 1/1/14
Wm. Mueller & Sons, Inc.	831 Park Ave., Hamburg, MN 55339	Brad Droege	952-467-2720	4/1/13 - 4/1/14

No Bid Bond is Required

New certificates of insurance will be requested for those that have expired (prior to contract period).

Recommendation:

Accept all quotes

Awarded To:



Agenda Item:				
2014-2015 Carver County/MN Pol	lution Control Agency Feedlo	Program Delegation /	Agreement	
Primary Originating Division/Dept: Public Health & Environm		t - Environ. Svc.	Meeting Date:	4/1/2014
Contact: Mike Lein	Title: Env. Services	Manager	Item Type: Consent	
Amount of Time Requested:	minutes			C 6
Presenter:	Title:		Attachments:	C Yes No
Strategic Initiative:				
Communities: Create and maintain safe	, healthy, and livable communities	5		
BACKGROUND/JUSTIFICATION:				
specific rules in 1996. In 2000, the of feedlots they contain and their State Registration and receives ab funds at a 70% level. The Work Plapolicy. The MPCA requires each delegated permitting, education], and report Services staff has prepared a 2014. The Work Plan and Delegation Agr be inspected. Construction permit also look to provide new education Manure Management Incentive Proceedings of the 2014-2015 County Fee Action Requested:	level of effort. Carver County of out \$28,000 a year in MPCA from and Delegation Agreement on these activities yearly in out 4 – 2015 Work Plan and Delegation are very similar to prose will be issued as needed to be opportunities for feedlot ow ogram. The County Attorney and	currently has 264 feed inancial assistance. The needs to be signed by the rework plan, carry out a property of the finite of the finite of the finite of the feedlot owners making where and continue exited the finite of the finite of the finite of the feedlot owners making where of the feedlot owners making on the finite of the finite of the feedlot owners making on the finite of the feedlot owners and continue exited on the finite of the feedlot owners and continue exited on the finite of the feedlot owners and continue exited on the feedlot owners are continued on the feedlot owners and continued on the feedlot owners are continued on the feedlot owners and continued on the feedlot owners are continued on the feedlot owners and continued on the feedlot owners are continued on the feedlot owners and continued on the feedlot owners are continued on the feedlot owners and continued on the feedlot owners are continued on the feedlot owners and continued on the feedlot owners are continued on the feedlot owners and continued on the feedlot owners are continued on the feedlot owners are continued on the feedlot owners are continued on the feedlot owne	lots that are la he County is re- the County Boa a list of basic of ancial assistan A staff has rev and manure la g changes to the isting efforts su reviewed and a	arge enough to require equired to match these and Chair as per MPCA duties [inspections, nce. Environmental riewed and approved it. and application site will eir operations. Staff will uch as the Bevens Creek
		101 012 1111 1 211212	0113101110011111	
FISCAL IMPACT: Included in curre	nt budget	FUNDING		
If "Other", specify:		County Dollars	=	\$19,600.00
		Grant Revenue		\$28,000.00
FTE IMPACT: None		Total		\$47,600.00
Related Financial/FTE Comments:				
The actual amount of the grant var	ies slightly each year due to	a "Performance Credit"	provision and	d Legislative actions.
\$28,000 and the required 70% ma				

Office use only:

RBA 2014 - 2487



Agenda Item:					
Donation to Foster Care from Mate	rial Girls Sewing Guild				
Primary Originating Division/Dept: Contact: Gary Bork	ommunity Social Services Title: Director		Meeting Date: 4/1/2 Item Type:	014	
	minutes Title:		Consent	: C Yes	● No
Strategic Initiative:					
Communities: Create and maintain safe, he	ealthy, and livable communi	ties			
The initial donation was approved by Material Girls Guild donated 160 cloth running low on these items and contact children. ACTION REQUESTED: To approve the donation of 20+ clothing approve the donation approv	ing bags, blankets and overted the Material Girls Gu	ernight hygiene items to d	children entering ing 20+ bags and	foster care.	. The Division is
FISCAL IMPACT: None If "Other", specify:		FUNDING County Dolla	ars =		
FTE IMPACT: None Related Financial/FTE Comments:		Total			\$0.00
The bags and blankets are valued at	approximately \$10.00 e	ach.			
Office use only:					

27



Agenda Item:					
Resolution to Approve a Right of Way Settlement for the S	Southwest Reconnection P	roject			
- III		Meeting			
Primary Originating Division/Dept: Public Works		Date: 4/1/201	4		
0.15.00	1 5: /0	Item Type:			
Contact: Lyndon Robjent Title: Public Wo	orks Director/Count	Consent			
Amount of Time Requested: minutes		Attachments:	• Yes O No		
Presenter: Title:		Attaciments.	res no		
Strategic Initiative:					
Growth: Manage the challenges and opportunities resulting from grov	vth and development				
BACKGROUND/JUSTIFICATION:					
Carver County is the lead agency for the Southwest Reconnecti River Valley from Shakopee to Chanhassen and the reconstruct Works is currently negotiating with property owners for the rig The project is planned to begin in the late spring to early summ in good faith and has reached a settlement with one of the pro	ion of the CSAH 61/101 "Y" ht of way/easement needed er of 2014. Public Works ha	intersection area I for the project. as been negotiatin	in Chanhassen. Public		
A resolution along with the parcel legal description being acqui	red is attached.				
ACTION REQUESTED:					
Adopt a resolution approving the settlement amount with the property owners, David B. Zamjahn, Diane V. Zamjahn, Kathleen E. Fink, fka Kathleen E. Busch; Victoria A. Lundgren and Mark B. Lundgren for the Southwest Reconnection Project.					
FISCAL IMPACT: Included in current budget	FUNDING				
If "Other", specify:	County Dollar	s =	\$25,000.00		
FTE IMPACT: None	Total		\$25,000.00		
Related Financial/FTE Comments:					
It is expected that approximately 75% of the cost will be reinfund.	mbursed to the county fron	n the state from	n the County Turnback		
Office use only:					
RBA 2014- 2463					

BOARD OF COMMISSIONERS CARVER COUNTY, MINNESOTA

RESOLUTION NO. 13-____

A Resolution Authorizing Acquisition of Easement Areas Encumbering Parcel 6 and Purchase of the Remainder Required for the TH101 Bridge and CSAH 61 'Y' Intersection Project, also known as the Southwest Reconnection Project

WHEREAS, the Board of Commissioners of Carver County is the official governing body of Carver County ("County"); and

WHEREAS, the County, acting by and through its Board of Commissioners, is authorized by law to acquire land and other interests in real estate which are needed for public use or purpose; and

WHEREAS, Carver County wishes to construct roadway and related improvements as part of the TH101 and CSAH 61 'Y' Intersection Project aka The Southwest Reconnection Project ("Project"); and

WHEREAS, on September 3, 2013, by its Resolution No. 47-13, the Board of Commissioners approved Carver County Right of Way Plat No. 21 (County State Aid Highway No. 61) to identify right of way required by the County to construct the Project; and

WHEREAS, based upon appraisals prepared by independent real estate appraisers, and in accordance with authorization of the Board of Commissioners, agents of the County have previously made offers of compensation to owners of property affected by the Project for the easements required for the Project, and have now reached agreement with the owners of Acquisition Parcel 6 which is legally described in Exhibit A attached hereto; and

WHEREAS, the Board of Commissioners finds the proposed terms of settlement reasonable and in the best interests of the County:

NOW, THEREFORE, BE IT RESOLVED BY THE BOARD OF COMMISSIONERS OF THE COUNTY OF CARVER IN REGULAR MEETING ASSEMBLED, that the Board of Commissioners hereby approves payment of \$25,000 to David Zamjahn; Kathleen Fink, fja Kathleen E. Busch; Victoria A. Lundgren and Mark B. Lundgren, fee owners of Acquisition Parcel 6 and remainder, as compensation for the Easement area described in Exhibit A and remainder, attached hereto.

BE IT FURTHER RESOLVED, that the County Attorney and legal counsel retained by the County are authorized and directed to take all steps necessary to acquire the easements described herein in form acceptable to the County Attorney and legal counsel for the County.

Adopted this 1st day of April, 2014 by the Carver County Board of Commissioners.

YES	AE	BSENT		NO
STATE OF MINNESOTA)			
COUNTY OF CARVER) ss.)			
Carver, State of Minnesota, or resolution with the original machine Carver County, Minnesota, and Administration office, and have	lo hereby certi- ninutes of the p t its session he we found the sai	fy that I have convoceedings of the ld on the 1 st day of	npared the Board of O of April, 2	County Commissioners, 014, now on file in the
Dated this 1st day of April, 20)14.			
		Dave Hem	ze	County Administrator
Subscribed and sworn to before this 1st day of April, 2014.	e me			

Notary Public	
My Commission Expires	
Notary Stamp	
	Chair, Board of Commissioners
ATTEST:	
Clerk, Board of Commissioners	

Exhibit A

<u>Property Interests Required for TH 101 Bridge and CSAH 61 "Y" Intersection Project</u> <u>Also known as The Southwest Reconnection Project</u>

(Acquisition Parcel 6) P.I.D. No. 25.035-1000

David B. Zamjahn, Kathleen E. Busch, Victoria A. Lundgren

Taking of permanent easement for right of way purposes over Parcel 6, Carver County Right of Way Plat No. 21, County State Aid Highway No. 61 (containing 0.19 acres, more or less.

Also includes remainder of property.



Agenda Item:				
Neaton Brothers Erosion, LLC - Contractor's Yard				
Primary Originating Division/Dept: Public Health & Environment	nt - Land Mgmt.	Meeting Date: 4/1/2014 Item Type:	4	
Contact: Amanda Schwabe Title: Associate	Planner	Consent		
Amount of Time Requested: minutes Presenter: Title: Strategic Initiative:		Attachments:	• Yes C	No
Growth: Manage the challenges and opportunities resulting from grow	vth and development			
File #PZ20140009. The Planning Commission recommended Contractor's Yard in the Hollywood Rural Service District, ow allow for outside storage and increased operating hours. The 2006 which will be terminated and superseded by this new agriculture by serving farmers, residents of Carver County and general erosion control practices including the installation of construction site street sweeping. The owners also utilize at the business. The Hollywood Town Board recommended approximation of the street sweeping.	wned by Chris & Dan Neatone business currently oper CUP. The applicant states and the surrounding area with food and erosion controlines fields to spread sod re	on - Neaton Broth ates under CUP # that the business with ditch seeding blankets; snow re mnants and grow	pers Erosion, PZ20060015 s supports fa ; pasture see emoval; exca y hay which t	LLC, to is issued in irming and eding, evating and they use in
ACTION REQUESTED: A motion to adopt Findings of Fact and Issue Order #PZ2014000	09 for the issuance of a Cor	ditional Use Perm	it.	
FISCAL IMPACT: None If "Other", specify:	FUNDING County Dolla	rs =		
FTE IMPACT: None	Total			\$0.00
Related Financial/FTE Comments:				φοισσ
Office use only:				
RBA 2014- 2479				

COUNTY OF CARVER PLANNING COMMISSION RESOLUTION

FILE #: PZ20140009

RESOLUTION #: 14-04

WHEREAS, the following application for a Conditional Use Permit has been submitted and accepted:

FILE #: PZ20140009

APPLICANT/OWNER: Chris Neaton/Neaton Brothers Erosion, LLC

SITE ADDRESS: 3480 County Road 21 **PERMIT TYPE:** Contractor's Yard

PURSUANT TO: County Code, Chapter 152, Section(s) 152.097

LEGAL DESCRIPTION: See attached Exhibit "A"

PARCEL #: 06-015-1500

WHEREAS, said application was duly considered at a public hearing held by the Carver County Planning Commission at its regular meeting of March 18, 2014; and,

WHEREAS, the Carver County Planning Commission finds as follows:

- 1. Chris and Daniel Neaton (Neaton Brothers Erosion, LLC) own a 10.95 acre parcel in the East half (E ½) of the Southeast quarter (SE ¼) of Section 15, Hollywood Township. The parcel is improved with a shop/office and a large pole building used in conjunction with Conditional Use Permit (CUP) #PZ20060015 for their existing contractor's yard. The property is in a Rural Service Overlay District (Hollywood) and the CCWMO (Crow River Watershed).
- 2. Since 2006, the existing contractor's yard business has been very successful which results in a need for outside storage and expanded hours of operation pursuant to Section 152.097 C10 of the Carver County Zoning Code.
- 3. The Neaton brothers requested to continue to operate their multi-faceted business (Neaton Brothers Erosion, LLC) from their existing site with expanded hours of operation and outside storage. The site plan and operational plan outlined the details of their operation. According to the applicant, approximately 62% of the business continues to be related to erosion control. Approximately 31% of the business is associated with snow removal and approximately 7% of the business is related to the excavating/construction site activities.
- 4. The applicant stated that the business supports farming and agriculture by serving farmers, residents of Carver County and the surrounding area with ditch seeding; pasture seeding, general erosion control practices including the installation of sod and erosion control blankets; snow removal; excavating and construction site street sweeping. The owners also utilize area fields to spread sod remnants and grow hay which they use in the business.
- 5. According to the applicant, the business would continue to operate from the existing 100' x 141' shop (used to wash and repair equipment) connected to the 40' x 60' office; and the separate 80' x 300' pole building. The primary hours of operation would be increased from 7:00 am 7:00 pm year round to 5:00 am 10:00 pm from May to October and 7:00 am 7:00 pm during the months of November thru April. The nature of the business is such that the hours of operation may be earlier or later at times depending on client emergencies, equipment repairs, snowplowing, and farming activities typically permitted in the "A" district during planting and harvesting; hence the applicant's request for flexibility to operate twenty-four (24) hours a day, seven (7) days a week.

CU-PZ20140009 PID \$\frac{1}{2}6-015-1500

- Activities between the hours of 10:00 pm to 7:00 am would not typically involve the use of back-up beepers or banging end-gates.
- 6. There are five (5) full-time employees and thirty-five (35) part-time/seasonal employees (including family) associated with the business. From November to April, approximately six (6) employees report to the business daily. Of the six (6) employees, four (4) remain at the business and two (2) typically obtain work orders/equipment/supplies and report to the job site. From May to October, approximately three (3) employees report to and remain at the business daily. Approximately 12 15 employees report to the business, obtain work orders/equipment/supplies and report to the job site. On average, 22 employees will report directly to the job site.
- 7. According to the applicant, based on the number of employees and the nature of the business, from November to April the business will have approximately sixteen (16) ADT. The proposed ADT from May to October is anticipated to be sixty-six (66); which reflects approximately eight (8) additional employees accessing the property than in 2006.
- 8. Kate Miner, Carver County Public Works has reviewed the proposed operational plan and ADT and has stated that Public Works is not requiring any roadway improvements with this request.
- 9. The existing pole building provides for the storage of approximately seven (7) business vehicles and equipment including, three (3) semi's, three (3) mid-sized trucks and one (1) hydro seeder. On average, approximately 15 20 pieces of equipment consisting of field work equipment (tractors, trailers, bobcats, excavators, street sweeper, etc.), farm equipment (hay equipment, field cultivator, etc.), four (4) concrete bins which hold job materials, and approximately eighteen (18) employee vehicles may be stored outside on the existing gravel surface. During the months of May thru October, some of the equipment will remain at the job site and not return to the business until the end of the season.
- 10. Paul Moline, Planning and Water Management Department Manager has reviewed the request and stated that the addition of outside storage on existing gravel surface(s) does not trigger new permit requirements or review by the WMO. Review by the WMO and a possible new permit would be required if any outside storage includes rebuilding of the existing impervious surface (e.g. foundations), or any newly constructed impervious areas. It should be noted that outside storage of any hazardous materials or waste would need to be covered to prevent stormwater runoff, and washing of equipment should not occur in these areas. Both of these examples could be subject to regulations by the state MPCA. The applicant is not proposing outside storage of hazardous materials.
- 11. The applicant has indicated three (3) to five (5) private events (i.e. employee gatherings, benefits/fund raisers, wedding receptions, etc.) may be held at the business which would be incidental to the operation. Events would not be allowed to be offered in a commercial nature (i.e. no fees collected). According to the applicant, during events portable restrooms will be utilized and the restrooms in the building will be locked prohibiting use.
- 12. The landscaping which was proposed with the original CUP was completed. Increased screening does not appear to be warranted and may have a negative effect on security.
- 13. The septic system was installed in 2006 and last pumped in 2011. The alternate septic system site must be preserved and protected.
- 14. The applicant will continue to utilize the existing three (3) foot by three (3) foot monument sign.
- 15. At the time of the meeting, one (1) letter of support had been received.
- 16. The Hollywood Town Board reviewed the request at their March 10, 2014 Town Board meeting and recommended approval.

CU-PZ20140009 PID#56-015-1500

THEREFORE, BE IT RESOLVED, THAT The Carver County Planning Commission hereby recommends the issuance of Conditional Use Permit #PZ20140009 for a Contractor's Yard on the land described in Exhibit "A" of the permit application. The Planning Commission further recommends that this permit shall terminate and supersede the prior approved Conditional Use Permit #PZ20060015 (Document # A443391). The Planning Commission further recommends that the following conditions be attached to the permit:

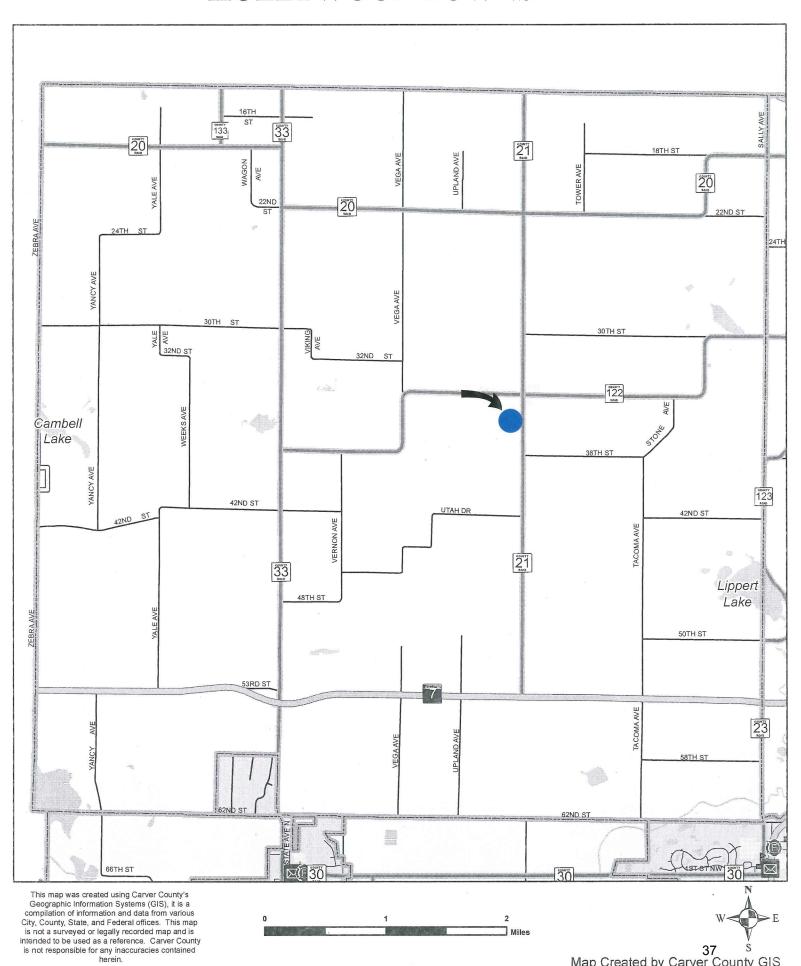
- 1. The permit is subject to administrative review. A change in ownership, operations or operator shall be cause for the permit to be reviewed by Land Management for a determination as to whether an application for an amendment or similar consideration is necessary. Proposed owners and/or operators are encouraged to contact Land Management as early on in the timeline of the proposed change as possible.
- 2. The operation shall be substantially in accordance with the submitted operational & site plans (dated: 3/5/2014). These plans shall be attached to and become part of this permit. The hours of the operation shall typically conform to the hours of 5:00 am 10:00 pm daily from May thru October and 7:00 am 7:00 pm daily from November thru April with the understanding that hours may be earlier or later in the event of a client emergency, equipment repair, snowplowing or typical farming activities that are permitted in the "A" district during planting and harvest.
- 3. All business related trucks, equipment and supplies shall be stored within existing structures or the approved operational area. No additional impervious surfaces shall be created to accommodate outside storage. Washing of equipment shall only occur in structures which have a floor drain connected to a holding tank.
- 4. Private events (i.e. employee gatherings, benefits/fund raisers, wedding receptions, etc.) at the business shall be incidental to the operation and limited to five (5) per year. During events, portable restrooms serviced by a licensed company shall be utilized and the restrooms in the building shall remain locked to prohibit use. Events shall not be offered in a commercial nature (i.e. no fees collected).
- 5. All structures used in conjunction with the contractor's yard operation shall meet the requirements of the Minnesota State Building Code.
- 6. The easements recorded on the property related to the shared driveway as well as drainage and pond maintenance responsibilities shall remain in effect.
- 7. Permittee shall maintain a Hazardous Waste Generator's License if required by the Environmental Services Dept.
- 8. Permittee shall maintain a Certificate of Workers' Compensation Insurance or submit a proper affidavit to the Land Management Department.
- 9. A single family dwelling will not be constructed on the property without an amendment to this permit.

ADOPTED by the Carver County Plan	ning Commission	this 18 th	day of March,	2014

Ted Beise Planning Commission Vice-Chair

CU-PZ20140009 PID**6-015-1500

HOLLYWOOD TOWNSHIP



 $$37\ ^{\rm S}$$ Map Created by Carver County GIS



Agenda Item:					
Retainage reduction on County Pr	oject SP 010-611-006				
Primary Originating Division/Dept:	Public Works - Program Deliv	ery	Meeting Date: 4/1/ Item Type:		
Contact: Scott A. Smith	Title: Design Eng	ineer	Consent		
Amount of Time Requested: Presenter:	minutes Title:		Attachmen	its: O Yes •	No
Strategic Initiative:					
Growth: Manage the challenges and oppor	ortunities resulting from growt	n and development			
BACKGROUND/JUSTIFICATION: Project SP 010-611-006 includes red The original project contract amour 6,061,790.87 and according to the p total amount paid to Duininck, Inc completed by the 5% retainage). The work for this project was comp involves punchlist items and some r Duininck, Inc. is requesting to reduce and based on the project specificati retainage to 1.5% (\$90,926.86).	nt was \$ 6,521,186.81 milliproject specifications, Carvorder of the control of th	on. The total of all wo rer County retains 5% (\$ 5,758,701.33 (this to 2013 season. The mag g work is expected to l %. The request to redu	ork completed to \$303,089.54) of otal is after recipionity of work leads to complete discrete and release	of this total. Preducing the total of the to	esently, the of all work eted
ACTION REQUESTED: Approve reducing the contract reta retainage amount of \$212,162.68 to		11-006 to \$90,926.86 a	and allow the r	elease of the co	rresponding
FISCAL IMPACT: Included in currer	nt budget	FUNDING			
If "Other", specify:		County Dol	lars =	\$2:	12,162.68
FTE IMPACT: None					
FIL INIPACI.		Total		\$2	12,162.68
Related Financial/FTE Comments:					
Office use only:					



Agenda Item:						
Matt Oscarson - Contractor's Yard						
Primary Originating Division/Dept: Public Health & Environme Contact: Jason Mielke Title: Senior Pl		Meeting Date: 4/1/2 Item Type: Consent	2014			
Amount of Time Requested: minutes Presenter: Title:		Attachments	s: • Yes • No			
Strategic Initiative: Growth: Manage the challenges and opportunities resulting from grow	vth and development					
BACKGROUND/JUSTIFICATION: File #PZ20140008. The Planning Commission recommended approval of Matt Oscarson's Conditional Use Permit (CUP) request for a Contractor' Yard (Oscarson Masonry, LLC.) on his 20+ acre property located in Waconia Township. The applicant homesteads the existing residence on the subject property. The business would operate from an approximate 70' x 160' (11,200 sq. ft.) storage building. The hours of operation would typically be 7:00 a.m 6:00 p.m. Monday through Friday and on occasional Saturdays during the summer with varying hours in the winter. There are seven (7) employees associated with the business in addition to the owner and/or family members residing at the property. The business currently utilizes seven (7) business vehicles, mostly trucks and vans; however, the applicant also has one (1) crane truck which usually moves from job site to job site, but may be stored at the subject property. There would be minimal outside storage of business equipment and supplies; however, any outside storage would be screened from neighboring views. The applicant is planning on constructing a berm with tree plantings to further help screen the view from neighboring properties. Approximately ten (10) vehicle trips per day are anticipated as part of the business activity. The structure to be utilized as part of the business activity is required to meet State Building Code. The Carver County Public Works Division has reviewed the request and is not requiring road improvements/upgrades at this time. The Waconia Town Board has recommended approval.						
ACTION REQUESTED: A motion to adopt findings of fact and issue Order #PZ2014000	8 for the issuance of a Cond	litional Use Pei	rmit.			
FISCAL IMPACT: None If "Other", specify:	FUNDING County Dollar	rs =				
FTE IMPACT: None	Total		\$0.00			
Related Financial/FTE Comments:						
Office use only:						

39

COUNTY OF CARVER **PLANNING COMMISSION RESOLUTION**

FILE #: PZ20140008

RESOLUTION #: 14-03

WHEREAS, the following application for a Conditional Use Permit has been submitted and accepted:

FILE #: PZ20140008

APPLICANT/OWNER: Matt Oscarson **SITE ADDRESS:** 12450 Co Rd 32 Waconia

PERMIT TYPE: Contractor's Yard

PURSUANT TO: County Code, Chapter 152, Section 152.079 C10

LEGAL DESCRIPTION: See attached Exhibit "A"

PARCEL #: 09-016-0812

WHEREAS, said application was duly considered at a public hearing held by the Carver County Planning Commission at its regular meeting of March 18, 2014; and,

WHEREAS, the Carver County Planning Commission finds as follows:

- 1. Matt Oscarson owns a 20.04 acre property in the Southeast Quarter (SE½) of the Southwest Quarter (SW½) of Section 16, Waconia Township. The parcel is improved with a residence and a detached accessory structure. The property is in the Agriculture Zoning District and the CCWMO (Carver Creek Watershed).
- 2. The applicant is requesting a Conditional Use Permit (CUP) to operate a Contractor's Yard pursuant to Section 152.079 C10 of the Carver County Zoning Code.
- 3. Mr. Oscarson homesteads the property and is a self-employed owner of Oscarson Masonry, LLC. He currently operates the business from the site; however, there is minimal equipment on the site. The business would operate at the property from 7:00 a.m. to 6:00 p.m. Monday through Friday during the summer and varying hours in the winter. Set hours may fluctuate depending on the weather and the work load. The applicant requested the ability to operate on occasional Saturdays throughout the year in order to satisfy neighborhood questions. There are seven (7) employees associated with the business in addition to the owner and/or family members residing at the property. There are a total of seven (7) business vehicles, mostly trucks and vans, which may be stored on or accessing the property. In addition to the vehicles, Mr. Oscarson also has one (1) crane truck which usually moves from job site to job site, but may be stored at the residence. Approximately ten (10) trips per day associated with the contractor's yard are anticipated. However, there may possibly be a few more throughout the day depending on the need of picking up extra materials/supplies for a job site and/or deliveries. The site will accommodate parking for eight vehicles outside of the proposed structure.
- 4. Mr. Oscarson is proposing to construct an approximate 70' x 160' (11,200 sq. ft.) building to be utilized as part of the contractor's yard business. This structure would allow him to have a heated shop area (approx. 40' x 70') and the remainder of the structure would be utilized as cold storage. The materials to be stored on the site would include aluminum panels, drain tile, baskets, poly, rebar wall ties and vehicles. There may be other items stored in the structure such as a personal boat, fish house, etc. Mr. Oscarson is not planning on having a bathroom or water service in the building. However, if future plans include adding a restroom and/or remodeling the structure the Permittee shall discuss the proposed project with the County Building Official. The exterior of the proposed structure will have approximately 100 feet of red rock around the structure for parking and driving. The structure will also allow him to keep the property and equipment clean and visually appealing to neighbors and the general public driving by on County Road 32. As proposed, the structure will only have one (1) side of the building exposed to neighbors. Mr. Oscarson has stated that he will be constructing a berm with some tree plantings to further help screen the view from neighboring properties.

CU-PZ20140008 1 PID #09-016-0812

Pursuant to the Carver County Zoning Code, any outside storage of equipment and/or supplies will need to be screened from the view of neighboring property owners and the public road.

- 5. At this time, Mr. Oscarson is not planning on having any signage for the business; however, based on the signage regulations pursuant to Chapter 154 of the County Code, he would be allowed an area not to exceed 32 square feet of surface area. The size of the two-sided sign shall be calculated based on the surface area of only one of the sides, provided the sign surfaces are completely flush.
- 6. Kate Miner, Carver County Public Works has reviewed the proposed operational plan and has stated that Public Works is not requiring any roadway improvements with this request. If there is a substantial increase in the average daily trips related to the commercial use may be cause for review in the future by Public Works and possible improvements at the landowner's expense.
- 7. The Waconia Town Board reviewed and recommended approval of the request at their February 10, 2014, Town Board meeting.

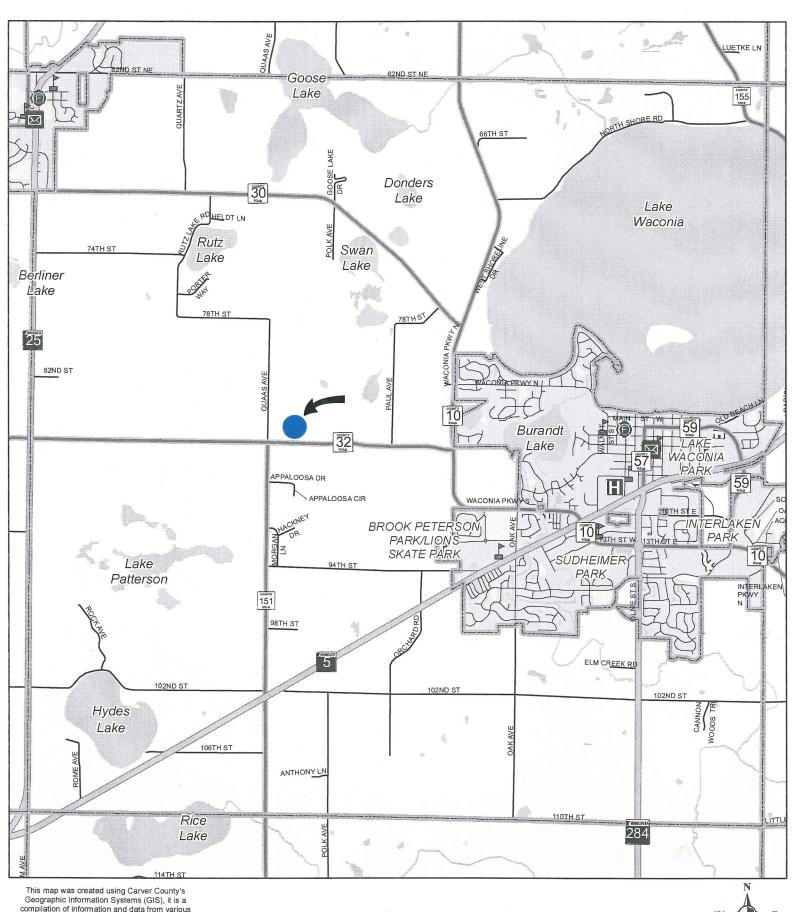
THEREFORE, BE IT RESOLVED, THAT The Carver County Planning Commission hereby recommends the issuance of Conditional Use Permit #PZ20140008 for a Contractors Yard on the land described in Exhibit "A" of the permit application. The Planning Commission further recommends that the following conditions be attached to the permit:

- 1. The permit is subject to administrative review. The Permittee shall maintain homestead status on the property. A change in ownership, operations or operator shall be cause for the permit to be reviewed by Land Management for a determination as to whether an application for an amendment or similar consideration is necessary. Proposed owners and/or operators are encouraged to contact Land Management as early on in the timeline of the proposed change as possible.
- 2. The operation shall be in accordance with the submitted operational plan (dated: 2/10/14) & site plans (dated: 3/6/14). These plans shall be attached to and become part of this permit, with the allowance to operate on occasional Saturdays (approx. 1 per/month) which would be in addition to his normal days of Monday through Friday.
- 3. Permittee shall obtain the appropriate building permit(s) prior to the construction of the approximate 70' x 160' structure. All structures used in conjunction with the contractor's yard operation shall meet the requirements of the Minnesota State Building Code. Any future remodeling and/or additions proposed for the subject building will need to be discussed with the Carver County Building Official to determine whether or not a new permit may be needed.
- 4. A maximum of nine (9) business vehicles may be stored and/or permitted on the site. All outside storage shall be screened from neighboring properties and the public road.
- 5. Permittee shall maintain the Non-generator's Certificate or contact the Environmental Services (E.S.) Department to obtain a Hazardous Waste Generator's License if there is an increase in hazardous waste generated at the site.
- 6. Permittee shall comply with road access requirements as determined by the road authority.
- 7. Permittee shall submit a Certificate of Workers' Compensation Insurance and/or proper affidavit to the Land Management Department.
- 8. Permittee shall implement a landscaping plan to include the construction of a berm with tree plantings (on top) around the south and west sides of the operational area.

ADOPTED by the Carver County Planning Commission this 18th day of March, 2014.

Ted Beise Planning Commission Vice-Chair

WACONIA TOWNSHIP



compilation of information and data from various City, County, State, and Federal offices. This map is not a surveyed or legally recorded map and is intended to be used as a reference. Carver County is not responsible for any inaccuracies contained

42 S Map Created by Carver County GIS



Agenda Item:	
Gail & Glenn Cozine - Indoor Personal Riding Arena	
Primary Originating Division/Dept: Public Health & Environm	Date. 7/1/2014
Contact: Amanda Schwabe Title: Associa	ate Planner Consent
Amount of Time Requested: minutes	
Presenter: Title:	Attachments: • Yes No
Strategic Initiative:	
Growth: Manage the challenges and opportunities resulting from gr	rowth and development
(Indoor Personal Riding Arena) on a 10 acre parcel in Section	approval of a Conditional Use Permit (CUP) for an Equestrian Facility a 31 of Waconia Township. A 60' x 120' indoor riding arena is proposed. wn four horses. Waconia Township has recommended approval.
FISCAL IMPACT: None	FUNDING
If "Other", specify:	County Dollars =
FTE IMPACT: None Related Financial/FTE Comments:	Total \$0.00
Office use only:	
DBA 2014 2483	

43

COUNTY OF CARVER **PLANNING COMMISSION RESOLUTION**

FILE #: PZ20140005

RESOLUTION #: 14-02

WHEREAS, the following application for a Conditional Use Permit has been submitted and accepted:

FILE #: PZ20140005

OWNER/APPLICANT: Glenn & Gail Cozine

SITE ADDRESS: 13850 Highway 5

PERMIT TYPE: Equestrian Facility (Personal Riding Arena) **PURSUANT TO:** County Code, Chapter 152, Section 152.079 C5

LEGAL DESCRIPTION: See attached Exhibit "A"

PARCEL #: 09-510-0101

WHEREAS, said application was duly considered at a public hearing held by the Carver County Planning Commission at its regular meeting of March 18, 2014; and,

WHEREAS, the Carver County Planning Commission finds as follows:

- 1. Glenn & Gail Cozine own 10.00 acres located in Government Lots 4, 5 & 6 in Section 31 of Waconia Township. The property is improved with an existing residence and detached accessory structure, a horse run-in, grazing pasture and a creek with wetlands. The site is located within the Agriculture Zoning District, the Shoreland Overlay District (Hydes Lake) and the CCWMO Carver Creek watershed.
- 2. The applicants requested a Conditional Use Permit (CUP) for a personal riding arena approximately 60' x 120' pursuant to Section 152.079 C5 of the Carver County Code.
- 3. The operational plan (dated 2/7/14) and site plan (dated 1/31/2014) identify the existing structures on the property as: the residence, accessory structure which is used as a stable with four (4) stalls, tack room, hay and personal storage. A 12' x 15' horse run-in is located on the northeast side of the pasture. The proposed approximate 60' x 120' indoor riding arena would be located east of the existing detached structure. According to the applicants, the arena will not have insulation or plumbing. In addition, the applicants are requesting a second 12' x 15' run-in for the other pasture. Any additional buildings associated with the equestrian facility will require discussion with Land Management to determine whether a new CUP will be required.
- 4. The applicants requested the indoor riding arena for personal use. According to the applicants, no event or shows will be associated with the proposed equestrian facility.
- 5. Due to the location of the proposed structure to sensitive areas (creek & wetland), an erosion and sediment control permit will be required prior to the any grading to commencing construction.
- 6. A Certificate of Compliance (COC) for the existing septic system was submitted as part of the property transfer in 2013. However, based on the close proximity of the proposed accessory structure to the alternate septic site, extra precautionary measures must be taken. Therefore, a licensed septic designer must field verify the location of the

PID#09-510-0101

alternate site, stake the outside corners, fence off the area to protect it from construction traffic, and provide a site plan to scale to the Environmental Services Department. The site plan is to show the locations of the soil borings, edge of the alternate septic site, the minimum 20' setback to the proposed accessory structure/land alterations and a minimum of 10 feet from the easterly property line.

- 7. The Carver County feedlot staff has reviewed the site and operational plan. Manure must be managed to meet all stockpiling and land application of manure setbacks and should not create a pollution hazard. The applicants shall comply with the memo from Lori Brinkman, Assistant Feedlot Administrator dated 3/3/2014.
- 8. The applicants homestead the property which is located on a hard surface road. The proposed location meets the required setbacks from Hydes Lake, wetlands, the existing septic system and the easterly property line.
- 9. The Waconia Town Board reviewed this request at their January 27, 2014 Town Board meeting where they recommended approval.

THEREFORE, BE IT RESOLVED, THAT The Carver County Planning Commission hereby recommends the issuance of Conditional Use Permit #PZ20140005 for an Equestrian Facility on the land described in Exhibit "A" of the permit application. The Planning Commission further recommends that the following conditions be attached to the permit:

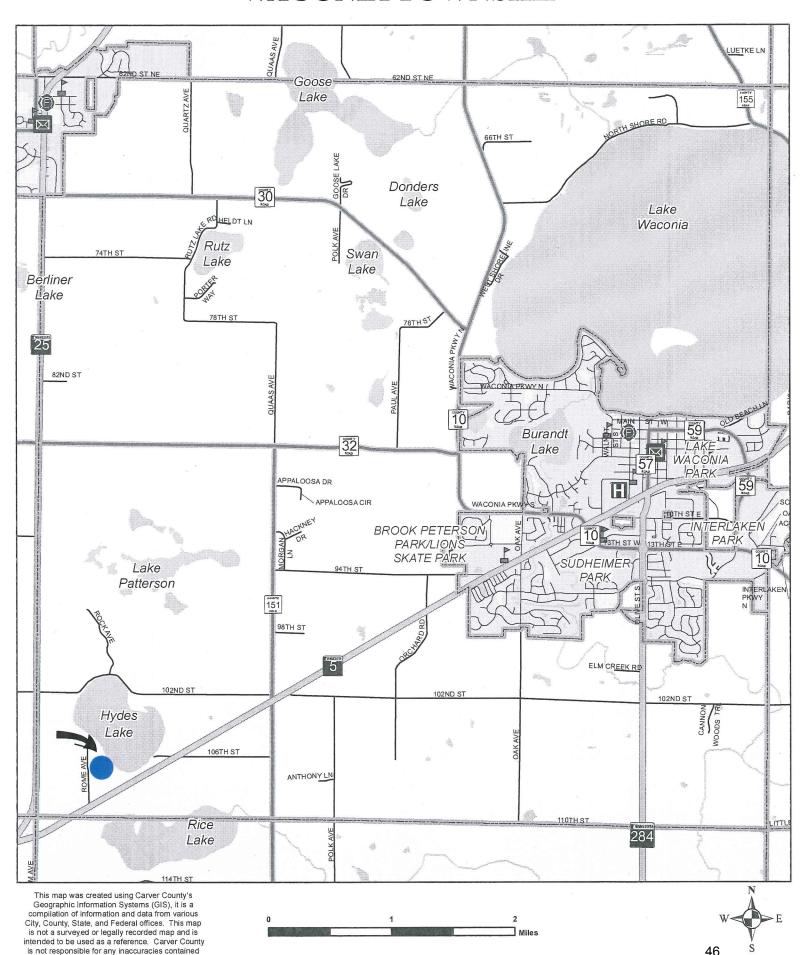
- 1. The permit is for accessory use only and is subject to administrative review. The construction plans and site plan shall be considered part of this permit.
- 2. Permittee shall obtain an erosion and sediment control permit from the Planning and Water Management Department prior to any grading or site alterations.
- 3. Permittee shall obtain all necessary building permits from the Land Management Department prior to constructing the structure.
- 4. A licensed septic designer shall field verify the location of the alternate site, stake outside corners, fence off the area to protect it from construction traffic, and provide a detailed site plan to scale verifying compliance with Chapter 52 including setbacks to the proposed structure and the easterly property line.
- 5. Permittee shall comply with the letter from the Lori Brinkman, Assistant Feedlot Administrator dated 3/3/14.
- 6. The Permittee shall maintain homestead status on the property.

ADOPTED by the Carver County Planning Commission this 18th day of March, 2014.

Ted Beise
Planning Commission Vice-Chair

CU-PZ20140005 PID#09-510-0101

WACONIA TOWNSHIP



46 S Map Created by Carver County GIS



Agenda Item:				
Shirdi Saibaba Prayer Center, Inc Church facility				
rimary Originating Division/Dept: Public Health & Environment - Land Mgmt.		Meeting Date: 4/1/201 Item Type:	.4	
Contact: Steve Just Title: Dept.	Manager	Consent		
Amount of Time Requested: minutes Presenter: Title:		Attachments:	• Yes	○ _{No}
Presenter: Title: Strategic Initiative:				
Growth: Manage the challenges and opportunities resulting from g	owth and development			
Saibaba Prayer Center, Inc. (represented by Kiran Buddi a parcel, which is the portion located on the southerly side authorizing reduced parcel width and access separation. with an approximate 25,000 square-foot single story stru proposed assembly/worship hall would be approximately worshippers. The service kitchen area would be approximately would consist of approximately 7,000 square feet. The La	of Co Rd 10. The Board of Ad The applicant is proposing the cture and associated parking 13,000 sq. ft., designed to p nately 5,000 sq. ft. and the g	djustment issued ne development to accommodat provide seating fo athering areas an	Order #PZ of a place of e 200 vehic or up to 600 and adminis	20140001 of worship cles The O trative offices
A motion adopting findings of fact and issuing Order #PZ201	10007 for the issuance of a Co	onditional Use Per	mit.	
FISCAL IMPACT: None If "Other", specify:	FUNDING County Dolla	rs =		
FTE IMPACT: None	Total			\$0.00
Related Financial/FTE Comments:				
Office use only:				
RBA 2014 - 2486				

COUNTY OF CARVER PLANNING COMMISSION RESOLUTION

FILE #: PZ20140007

RESOLUTION #: 14-05

WHEREAS, the following application for a Conditional Use Permit has been submitted and accepted:

FILE #: PZ20140007

APPLICANT: Shirdi Saibaba Prayer Center, Inc.

OWNER: Victoria Properties, LLC

SITE ADDRESS: 56xx Co Rd 10 (vacant land) **CUP TYPE:** Large Scale Activity, Church

PURSUANT TO: Carver County Code: Sections 152.080 (C) 2

LEGAL DESCRIPTION: See attached Exhibit "A"

PARCEL #: 07-035-0320

WHEREAS, said application was duly considered at a public hearing held by the Carver County Planning Commission at its regular meeting of March 18, 2014; and,

WHEREAS, the Carver County Planning Commission finds as follows:

- 1. Victoria Properties, LLC owns an approximate 96.62 acre parcel located in the E1/2 of the SE1/4 of Section 35 of Laketown Township, The property is land only, located in the Transition Area Overlay District (Victoria future land use) and CCWMO- West Chaska Creek watershed.
- 2. The applicant, Shirdi Saibaba Prayer Center, Inc. (represented by Kiran Buddi and Sirish Samba), is proposing to purchase 42.4 acres of the subject parcel, which is the portion located on the southerly side of Co Rd 10. The Board of Adjustment issued Order #PZ20140001 authorizing reduced parcel width and access separation. The applicant has submitted the Conditional Use Permit application for the proposed development of a place of worship. The applicant's letter describes the facility and type of non-profit operation(s) in detail.
- 3. Section 152.080 (C) 2 of the Zoning Code addresses the standards for a Large Scale Activity "Churches" Conditional Use Permit.
- 4. The applicant's request meets the standards of the Zoning Code. A boundary and topographical survey of the proposed 42.4 acre parcel has been completed and submitted. The Conditional Use Permit would allow the applicant to construct an approximate 25,000 square-foot single story facility and associated parking to accommodate approximately 200 vehicles. Development of the site would begin with the access and driveway construction, and the main structure would likely be built in 2 to 3 years, depending on financial means. Landscaping and screening would be provided along both sides of the driveway and around the perimeter of the operational area. The Zoning Code standard for screening is: *Plantings may be utilized for screening purposes provided the plantings are of a type that will attain six to eight feet in height and 50% opacity throughout the year within two growing seasons after planting.*
- 5. The applicant has submitted a conceptual access plan, including proposed turn lanes located within the CSAH 10 right-of-way. Based on the most recent site plan, the access would be centered on the property within the existing 277.84' parcel width. Kate Miner, Carver County Traffic Engineer, has provided the applicant with the applicable standards including turn lanes, which have been incorporated into the access plan.
- 6. The applicant has submitted the conceptual drainage plan for the site. Kent Torve, the County's consulting engineer, has reviewed the plan and has submitted a memo stating that it is feasible for the applicant "to meet the County's rate,

CU-PZ20140007 1 PID #07-035-0320

water quality, and volume requirements on site."

- 7. The applicant has provided details on the typical hours of operation for the facility (generally open from 9 a.m. to 9 p.m.). Thursday evenings would be the busiest day with an estimated 100-140 vehicle trips (ADT). However, the applicant notes that traffic is spread throughout the service hours because their services are typically not conducted at a set time.
- 8. There are no existing buildings on the property. The proposed Prayer Center (temple) would be a total of approximately 25,000 sq. ft. The applicant has provided an illustration of a comparable facility located in Plano, Texas. The proposed assembly/worship hall would be approximately 13,000 sq. ft., designed to provide seating for up to 600 worshippers. The service kitchen area would be approximately 5,000 sq. ft. and the gathering areas and administrative offices would consist of approximately 7,000 square feet.
- 9. The County parking standards require one parking space per three seats based upon the design capacity of the main assembly/worship hall. The applicant has indicated the worship hall will be designed for 600 seats; therefore, requiring 200 parking spaces, as proposed.
- 10. A letter has been submitted by John White, the neighboring landowner to the east of the proposed driveway. In response to Mr. White's comments and concerns, the applicant has met with him on-site and modified the original site plan to increase setbacks, center the access, and to illustrate the proposed landscaping.
- 11. The Laketown Town Board has reviewed the request at their March 10, 2014 Town Board meeting and has recommended approval of the CUP.
- 12. Holly Kreft, City of Victoria Community Development Director, has submitted a memo which discusses the City's 2030 Comprehensive Plan, Future Land Use Map, and typical city zoning requirements. Ms. Kreft has recommended that development would accommodate future expansion, eventual connections to City services, additional landscaping and/or berming, and an appropriate location for a future playground.

THEREFORE, BE IT RESOLVED, THAT The Carver County Planning Commission hereby recommends the issuance of Conditional Use Permit #PZ20140007 for a Large Scale Activity —Church, on the land described in Exhibit "A" of the permit application. The Planning Commission further recommends that the following conditions be attached to the permit:

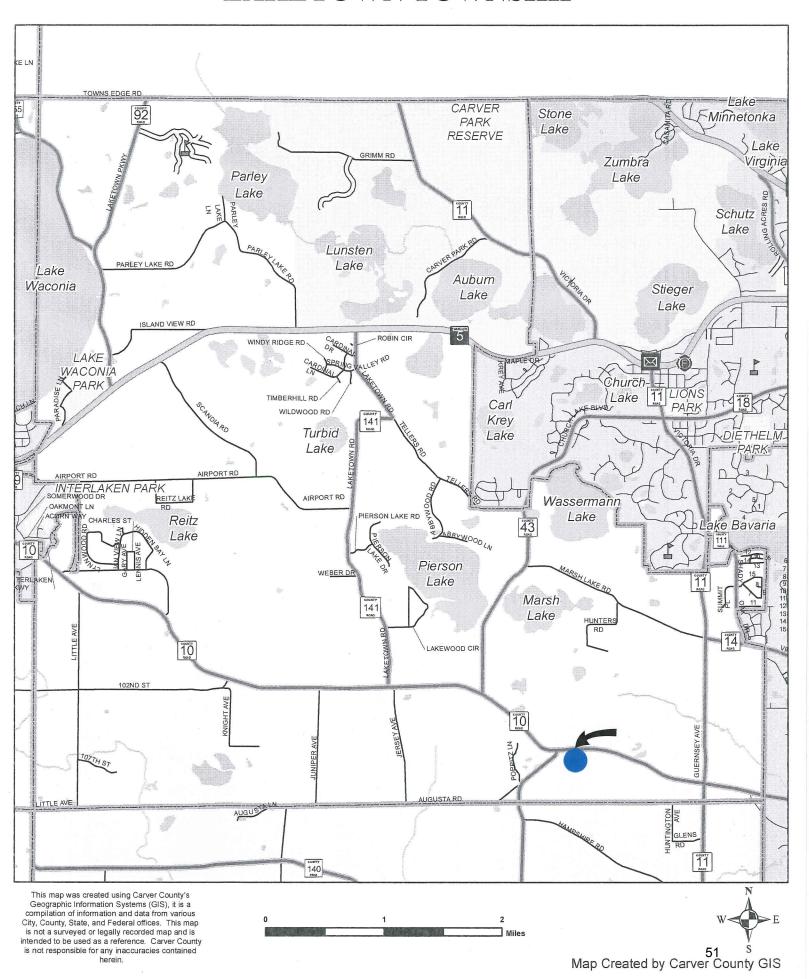
- A Minor Subdivision application shall be submitted and approved prior to the recording of any deed(s). The parcel shall be subdivided in accordance with Board of Adjustment Order #PZ20140001 and applicable County Code requirements
- 2. The permit is subject to administrative review. A change in ownership, operations or operator shall be cause for the permit to be reviewed by Land Management for a determination as to whether an application for an amendment or similar consideration is necessary. Proposed owners and/or operators are encouraged to contact Land Management as early on in the timeline of the proposed change as possible.
- 3. The development and operation of the facility shall be substantially in accordance with the submitted operational plan and letter, dated 2/18/14), and the approved conceptual site plan. These plans shall be attached to and become part of this permit. The landscaping plan shall be implemented as soon as practicable, and the plantings must be of a type that will attain six to eight feet in height and 50% opacity throughout the year within two growing seasons. The landscaping plan shall be updated and implemented to also include the southerly and westerly portions of the property, such that, the tree plantings are extended around the entire perimeter of the operational area.
- 4. The access shall be designed in accordance with the standards specified by Carver County Public Works. An appropriate permit(s) shall be obtained before any work commences within the CSAH 10 right-of-way.

- 5. Any grading and/or filling activity on the property shall be completed in accordance with the Carver County Water Management guidelines and the Wetland Conservation Act (WCA), if applicable. Any and all site improvements shall be completed pursuant to Chapter 153 Water Resource Management.
- 6. Permittee shall comply at all times with the County standards as detailed in Chapter 152 Zoning Code and Chapter 154 Sign Regulations. These regulations include, but are not limited to, standards for parking and signage.
- 7. Permittee shall obtain the required building permits and SSTS (septic system) permits prior to construction. The facility shall be designed to allow for future connection to city sewer and water. All structures utilized as part of the Prayer Center facility shall meet the applicable State Building Code requirements, and SSTS standards pursuant to Chapter 52 of the County Code.
- 8. Any existing drain tile(s) on the site must be maintained and/or re-routed, such that flow through the property is not hindered or adversely altered.
- 9. Permittee shall submit a copy of the Certificate of Workers' Compensation Insurance or sign an appropriate affidavit regarding employee status and submit it to the Land Management Department.

ADOPTED by the Carver County Planning Commission this 18th day of March, 2014.

Ted Beise Planning Commission Vice-Chair

LAKETOWN TOWNSHIP





		-			COUNTY	
Agenda Item: Approval of the 2014 – 2015 Minne Agreement	sota Public Employees Association She	eriff's Office L	icensed Deputio	es Collective	e Bargaining	
Primary Originating Division/Dept:	Employee Relations		Meeting Date:	4/1/2014		
Contact: Kerie Anderka	Title:		Item Type: Consent			
Amount of Time Requested: r Presenter:	ninutes Title:		Attachments:	C Yes G	No	
Strategic Initiative: Culture: Provide organizational culture fo	stering accountability to achieve goals & su	stain public tru	st/confidence in C	ounty govern	ment	
BACKGROUND/JUSTIFICATION: Minnesota Public Employees Association (MNPEA) Licensed Deputies and the County have completed negotiations for the successor collective bargaining agreement (CBA) and the membership has ratified the 2014 – 2015 CBA. The major changes in terms and conditions are: • Effective 7/14/2014, employees at top of range receive 1.25% wage increase; employees within range receive 1.75% increase. • Effective 3/9/2015, employees at top of range receive 1.25% wage increase; employees within range receive 1.75% increase. • Addition of part-time language and provisions to the agreement. • In the event the health insurance provisions of the Agreement fail to meet requirements of the Affordable Care Act, additional language providing for the parties to meet and negotiate over alternative provisions so as to comply with the Act and avoid penalties, taxes or fines. • Updated savings clause language. • Implement Performance Based Retention Increases Program. Employees who reach the following milestones and successfully meet performance criteria including receiving a "meets expectations" performance rating or higher will receive the following: • Field Training Officer (FTO) completion (typically 4 months employment) – Base wage increase of \$0.40 per hour • Ormpletion of 36 months employment – Base wage increase of \$0.55 per hour • Completion of 60 months employment – Base wage increase of \$0.55 per hour • In recognition of implementation of Performance Based Retention Increase Program and to incent retention of current employees, implement on wage scale.						
ACTION REQUESTED: Motion to approve the Minnesota P	ublic Employees Association (MNPEA	A) Licensed De	puties 2014 – 2	015 Collect	tive	
Bargaining Agreement						

FISCAL IMPACT: Included in current budget

If "Other", specify:

FUNDING

County Dollars = \$88,000.00

FTE IMPACT: None

Total \$88,000.00

Office use only:

RBA 2014 - 2491



Agenda Item: Approval to hire a Behavioral Health Manager and transition period with the Incumbent						
Approval to fille a behavioral nealth Manager and transit						
Primary Originating Division/Dept: Community Social Services		Meeting Date: 4/1/2014				
Contact: Gary Bork Title: Director		tem Type:				
		Regular Session				
Amount of Time Requested: 5 minutes		Attachments: Yes No				
Presenter: Gary Bork Title: Director		Attacimients. Fes No				
Strategic Initiative:						
Culture: Provide organizational culture fostering accountability to ach	nieve goals & sustain public trust/o	onfidence in County government				
BACKGROUND/JUSTIFICATION:						
Behavioral Health Manager while the current incumbent is here. The new Manager will hire the Clinical Director and manage First Street Center. The incumbent will transition the managerial duties to the new Manager and focus on the implementation of the jail mental health unit, the new housing coordinator position and explore alternative staffing for the Crisis Program. The incumbent Manager and Jail Administration applied for and were awarded a Department of Justice Grant to implement a small on- site jail mental health services. Currently, the jail inmates receive mental health services from the First Street Center's psychiatrists, therapists and crisis therapists. On site mental health services need to be coordinated with jail staff and the jail nurses. When the jail mental health unit is operational, the unit will be transitioned to the Outpatient Program and be supervised by the Clinical Director. The incumbent Manager has been handling many of the housing duties and will transition those duties to the new position. The incumbent Manager will work with the Crisis Program Supervisor and the Director to explore alternative staffing models to mitigate the impacts of long term vacancies on the Crisis Program. The Division is requesting approval to hire a replacement for the incumbent Behavioral Health Manager and have an extended transition period.						
ACTION REQUESTED: Motion to approve hiring a Behavioral Health Manager and a transition period between the new Behavioral Health Manager and the incumbent until August 31, 2014.						
FISCAL IMPACT: Included in current budget	FUNDING					
If "Other", specify:	County Dollars	=				
ij Galet , specijy.						
FTE IMPACT: None	Total	¢0.00				
	iotai	\$0.00				
Related Financial/FTE Comments:						
The Behavioral Health Manager position is a Pay Grade 19 and the incumbent is currently at the top of the grade. The						
Division believes that the vacancy savings generated from t vacancies prior to August 31,2014 will more than cover the						



Agenda Item:					
Resolution Supporting Free and Open GIS Data					
Administrative Convices IT		Meeting			
Primary Originating Division/Dept: Administrative Services - IT		Date: 4/1/2014			
		Item Type:			
Contact: Peter Henschel Title: GIS Superv	risor	Regular Session			
Amount of Time Requested: 10 minutes		6			
Presenter: Peter Henschel Title: GIS Supervi	sor	Attachments: • Yes	○ No		
Strategic Initiative:					
Connections: Develop strong public partnerships and connect people to	services and information				
BACKGROUND/JUSTIFICATION:					
MN government organizations are moving towards "free and open" GIS data	sharing, removing the cost to a	acquire GIS data and eliminating l	icensing		
associated with restrictions on the use of the data. Public GIS data increases		-	-		
Citizens can obtain the data and perform their own analysis.					
The MetroGIS Policy Board, including County Commissioners from the seven	metro counties, recommends t	hat all local government entities	in the metro		
area take action to make public geospatial data more freely and openly avail					
Workgroup.					
Carver County does not charge for public GIS data, but currently license and	copyrights datasets restricting v	what citizens can do with the dat	a. There is a		
County fee for assembling the GIS data and licensing administration for data	•				
on the County's website. After the user accepts our terms and disclaimer, the approved by the County Attorney's Office. This resolution is in support of the					
open to all.	,				
Paccently Hannonin Pamery and Dakota County Poard of Commissioners have	vo naccod a cimilar recolution, w	hilo romaining motro counties a	ro working		
Recently Hennepin, Ramsey and Dakota County Board of Commissioners have towards getting their own resolution passed.	e passed a similar resolution, w	Tille Fernanting metro counties at	e working		
ACTION REQUESTED:					
Motion to adopt the Resolution Supporting Free and Open GIS D	ata.				
FISCAL IMPACT: None	FUNDING				
If "Other", specify:	County Dollars	s =			
FTE IMPACT: None	Total		\$0.00		
Related Financial/FTE Comments:					
Eliminating revenue for cost recovery of staff time in distributing GIS data. Under \$1,000 per year.					
Office use only:					
RBA 2014- 2468					

BOARD OF COUNTY COMMISSIONERS CARVER COUNTY, MINNESOTA

Date:	Resolution #
Motion by Commissioner	Seconded by Commissioner

.....

A RESOLUTION FOR FREE AND OPEN GIS DATA

WHEREAS, Carver County creates, maintains and possesses valuable geographic information systems (GIS) data to support its various business purposes; and

WHEREAS, Carver County recognizes that this GIS data is also a public resource and there are significant benefits to making this data freely and openly available; and

WHEREAS, the emergence and continued refinement of new information technology has dramatically changed the way citizens search for and expect to find, consume and utilize information, and such technology can aggregate ever larger quantities of data and allow government to provide information to the public with increasing efficiency; and

WHEREAS, Carver County can leverage this technology to meet the public demand for information, enhance public access to government data and make government processes transparent in order to promote public trust; and

WHEREAS, ensuring the quality, consistency and availability of such data is a core function of government and is essential to maintaining the data's value and utility;

NOW, THEREFORE, BE IT RESOLVED, that the Carver County Board of Commissioners hereby authorizes the Information Technology Department to publish its public geospatial data on its website in a commonly recognized and easily produced form, available for download by anyone at no cost, subject to accepting the terms of the data disclaimer GIS data usage agreement; and

BE IT FURTHER RESOLVED, that the Carver County Board of Commissioners hereby reserves the right for county business units to charge fees for GIS data provided in other forms and to accommodate special requests for maps, data, and analysis under the applicable rules and statutes that govern said requests; and

BE IT FURTHER RESOLVED, that the Carver County Board of Commissioners hereby authorizes qualified members of its staff to coordinate with other counties, cities, governments and agencies through the MetroGIS collaborative or through state agencies to share and publish its GIS data in common formats through common websites and public data portals to increase public awareness of its availability and promote its use.

YES		ABSENT	NO
STATE OF MIN COUNTY OF C			
Carver, State of resolution with Carver County,	Minnesota, do h the original minu Minnesota, at its	hereby certify that I have notes of the proceedings as session held on the	County Administrator of the County of e compared the foregoing copy of this of the Board of County Commissioners, now on file in the true and correct copy thereof.
Dated this	day of	, 201	14
County Adminis	strator		



Agenda Item:			
Sheriff's Office Proclamations			
n		Meeting	
Primary Originating Division/Dept: Sheriff		Date: 4/1/201	4
		Item Type:	
Contact: Leslie Michel Title: Administrative Service	ces Mana	Regular Session	n
Amount of Time Requested: 10 minutes		A., 1	● Yes ○ No
Presenter: Jim Olson Title: Sheriff		Attachments:	Yes No
Strategic Initiative:			
Communities: Create and maintain safe, healthy, and livable communities			
BACKGROUND/JUSTIFICATION:			
•			
April 13th - 19th is National Public Safety Telecommunications Week. The men and women who provide the vital link between those in need of			
The first full week in May is National Corrections Officers Week. This we	ook has hoon dos	ignated to reco	ognize and honor the
men and women who perform the difficult task of supervising the Coun		-	•
effective administration of justice.			
May 5th - 11th is designated as National Nurses Week by the American demonstrated to be an indispensable component in the safety and qual			
May 11th - 17th is designated as National Police Week by the Cong designated as Peace Officer Memorial Day. This is a time to honor our laproperty and their dedication to the preservation of life, liberty and the	aw enforcement	officers, the gu	
ACTION REQUESTED:			
Motion to approve and authorize the attached Proclamations.			
FISCAL IMPACT: None	FUNDING		
If "Other", specify:	County Dollars	=	
FTE IMPACT: None	Total		\$0.00
			, , , ,
Related Financial/FTE Comments:			

Office use only:

PROCLAMATION PUBLIC SAFETY TELECOMMUNICATIONS WEEK 2014

WHEREAS, Carver County's dedicated 9-1-1 dispatchers serve the citizens of the Carver County area 24 hours a day, 7 days a week, by answering calls for police, fire and emergency medical services, by coordinating and dispatching the appropriate public safety assistance as quickly as possible; and

WHEREAS, professional 9-1-1 dispatchers work to improve the emergency response capability of these communications systems through their dedication, leadership, training and participation in related public safety activities that enhance 9-1-1 services; and

WHEREAS, the services and functions performed by 9-1-1 dispatchers is a vital link between our citizens and our emergency services providers; and

WHEREAS, the week of **April 13**th – **19**th, **2014** has been set aside nation-wide to recognize 9-1-1 telecommunicators, call takers and dispatchers for the crucial role they play in the protection of life and property for all citizens.

NOW, THEREFORE, BE IT RESOLVED that we, the Carver County Board of Commissioners, do hereby acknowledge the week of April 13th – 19th, 2014 as "Public-Safety Telecommunicators Week" in Carver County in honor and recognition of the valuable contribution made by our 9-1-1 Dispatchers to the safety and well being of our citizens.

PROCLAMATION NATIONAL CORRECTIONAL OFFICERS WEEK 2014

WHEREAS, the first full week of May is officially designated as National Correctional Officers Week by the American Jail Association;

WHEREAS, the Carver County Sheriff's Office supports the proposition that the men and women who perform the difficult task of supervising the County's inmates deserve this recognition;

WHEREAS, the Carver County Sheriff's Office recognizes that our detention staff are professionals equal in status and importance to other professionals in the effective administration of justice.

NOW, THEREFORE, BE IT RESOLVED that we, the Carver County Board of Commissioners, do hereby acknowledge the first full week of May as "National Correctional Officers Week" in Carver County in honor of the dedicated professionals who supervise the County's inmate population.

PROCLAMATION NATIONAL NURSES WEEK 2014

WHEREAS, the nearly 3.1 million registered nurses in the United States comprise our nation's largest health care profession, and

WHEREAS, the depth and breadth of the registered nursing profession meets the different and emerging health care needs of the American population in a wide range of settings, and

WHEREAS, the Carver County Jail is mandated to provide medical care to our inmate population, and

WHEREAS, in April of 2009, the jail health nurses became an important part of the Carver County Sheriff's Office and the delivery of medical services to the inmates, and

WHEREAS, professional nursing has been demonstrated to be an indispensable component in the safety and quality of care of incarcerated inmates, and

WHEREAS, along with the American Nurses Association, the Carver County Sheriff's Office has declared the week of May 5th – May 11th, 2014 as NATIONAL NURSES WEEK with the theme *Nurses: Caring Today for a Healthier Tomorrow* in celebration of the ways in which registered nurses strive to provide safe and high quality patient care and map out the way to improve our health care system.

NOW, THEREFORE, BE IT RESOLVED that we, the Carver County Board of Commissioners, ask that all residents of this state/community join them in honoring the registered nurses who care for all of us.

NOW, THEREFORE, BE IT RESOLVED that we call upon the citizens of Carver County to celebrate registered nursing's accomplishments and efforts to improve our health care system and show our appreciation for the nation's registered nurses not just during this week, but at every opportunity throughout the year.

PROCLAMATION POLICE WEEK 2014

WHEREAS, the Congress and President of the United States have designated May 15th, as Peace Officers' Memorial Day, and the week in which May 15th falls as National Police week; and

WHEREAS, the members of the Carver County Sheriff's Office play an essential role in safeguarding the rights and freedoms of Carver County; and

WHEREAS, it is important that all citizens know and understand the duties, responsibilities, hazards, and sacrifices of their law enforcement officers, and that members of our law enforcement agency recognize their duty to serve the people by safeguarding life and property, by protecting them against violence and disorder, and by protecting the innocent against deception and the weak against oppression; and

WHEREAS, the men and women of the Carver County Sheriff's Office unceasingly provide a vital public service.

NOW, THEREFORE, BE IT RESOLVED that we, the Carver County Board of Commissioners, call upon all citizens of Carver County to observe the week of May 11th – 17th, 2014 to be Police Week in which all of our people may join in commemorating law enforcement officers, past and present, who, by their faithful and loyal devotion to their responsibilities, have rendered a dedicated service to their communities and in so doing have established for themselves an enviable and enduring reputation for preserving the rights and security of all citizens.

NOW, THEREFORE, BE IT RESOLVED that we call upon all citizens of Carver County to observe May 15th, as Peace Officers' Memorial Day in honor of those law enforcement officers who, through their courageous deeds, have made the ultimate sacrifice in service to their community or have become disabled in the performance of duty, and let us recognize and pay respect to the survivors of our fallen heroes.



Agenda Item:			
Proclamation to Recognize National Public Health Week as the Comm	unity Health Boa	ard	
Primary Originating Division/Dept: Public Health & Environment - Public He Contact: Marcee Shaughnessy Title: Public Health Dept M	alth	Meeting Date: 4/1/2014 Item Type: Regular Session	
Amount of Time Requested: 10 minutes Presenter: Randy Wolf Title: Public Health & Environment	onment D	Attachments:	• Yes • No
Strategic Initiative: Communities: Create and maintain safe, healthy, and livable communities			
BACKGROUND/JUSTIFICATION: The Carver County Board of Commissioners, as the Community Health E as "Public Health Week" in Carver County, in honor of the dedicated procommunity in Carver County (see attached Proclamation). This year, National Public health Week will focus on guiding communities theme "Public Health: Start Here." The public health system that keeps our communities healthy and safe it toward health shift, and more health and safety options become availab are the guides of this system, helping our communities navigate the maresearch, data collection, health education, policy change or direct servic conditions that put healthy choices within reach. National Public Health Week is an opportunity for public health and clinic communities in the changing world of public health. It is important to raprevention play in keeping communities healthy. Public health professionals and organizations are the key to empowering public health system to improve the health and wellness of the whole continuation.	fessionals who was through the event of the	concluding public he chnologies advarances. Public the way. Whet hays the found sionals to engage of the critical role	ealth system with the earce, public attitudes c health professionals ther it's through dation and creates the ge individuals and a that public health and
ACTION REQUESTED: Motion to adopt the attached Proclamation.			
Motion to adopt the attached Proclamation.			
If "Other", specify:	FUNDING County Dollars	=	
FTE IMPACT: None	Total		\$0.00
Related Financial/FTE Comments:			
Office use only: RBA 2014- 2490			

62



PROCLAMATION

National Public Health Week: April 7-11, 2014

WHEREAS, National Public Health Week was established by the American Public Health Association in 1995 as a way to educate the public, policy-makers and public health professionals about issues important to improving the public's health; and

WHEREAS, For more than a decade, communities around the country have celebrated National Public Health Week each April to help protect and improve our nation's health. This year, National Public Health Week is April 7-11, 2014; and

WHEREAS, Carver County Public Health's mission is to engage community partners in mutual efforts to strengthen the health and well-being of Carver County; and

WHEREAS, The work of Carver County Public Health staff revolves around the national public health theme "Prevent. Promote. Protect." as they focus on fulfilling the Minnesota Department of Health's Six Areas of Public Health Responsibility, which are:

- Assure an adequate local public health infrastructure
- Promote healthy communities and healthy behaviors
- Prevent the spread of infectious disease
- Protect against environmental health hazards
- Prepare for/respond to disasters, assist communities in recovery
- Assure the quality and accessibility of health services

THEREFORE, BE IT RESOLVED, that we the Carver County Board of Commissioners, acting as the Community Health Board, do hereby acknowledge the week of **April 7-11, 2014 as "Public Health Week"** in Carver County, in honor of the dedicated professionals who work to create a safer and healthier community in Carver County.

Carver County Community Health Board/ Board of Commissioners

Gayle Degler, Chair Randy Maluchnik, Vice Chair Tom Workman Tim Lynch James Ische Carver County Community Health Board Chair

April 1, 2014



Agenda Item:	
2014 Aquatic Invasive Species Services Program	
Primary Originating Division/Dept: Public Works - Parks	Meeting Date: 4/1/2014
Contact: Sam Pertz Title: Parks & Trails Supervisor	Item Type: Regular Session
Amount of Time Requested: 15 minutes Presenter: Marty Walsh, Sam Pertz Title: Parks Director, Parks & Trails S	Attachments: Yes No
Strategic Initiative:	
Communities: Create and maintain safe, healthy, and livable communities	
BACKGROUND/JUSTIFICATION:	
Since 2012, Carver County has administered inspection services to help prevent the spread public water accesses within the County. Staff will present how the 2014 budgeted funds fr and funds from the Friends of Lake Bavaria home owners association would be utilized for	rom Carver County, grants from agencies

ACTION REQUESTED:

Approve the 2014 Aquatic Invasive Species inspection program; authorize the Board Chair to sign agreements upon review and approval Risk Management and County Attorney's Office.

FISCAL IMPACT: Budget amendment request form	FUNDING	
If "Other", specify:	County Dollars =	\$20,000.00
	MCWD	\$54,000.00
FTE IMPACT: None	DNR Grant	\$4,000.00
	DNR in-kind services	\$4,000.00
	Friends of Lake Bavaria	\$7,000.00
	Carver County WMO	\$30,000.00
	Total	\$119,000.00
Related Financial/FTE Comments:		

Office use only:

RBA 2014 - 2449

Budget Amendment Request Form



Agenda Item: 2014 Aquatic II	nvasive Species Services Prog	gram_					
Department:			Meeting Date:	Meeting Date: 4/1/2014			
Requested By: Mary Kaye Wahl Mary Kaye Wahl							
Description of Accounts	Acct #	Amount	Description of Accounts	Acct #	Amount		
Salaries & Benefits	01-520-000-5021-61	\$65,000.00	Local Funding	01-520-000-5021-52	\$54,000.00		
TOTAL		\$65,000.00	DNR grant	01-520-000-5021-53	\$4,000.00		
			Local Funding-lake Bavaria	01-520-000-5021-52	\$7,000.00		
			TOTAL		\$65,000.00		
Reason for Request: Increase 2014 current budget for outside AIS funding. The \$20k county levy contribution and \$30k WMO contribution is included in the adopted 2014 budget. \$4k for DNR in-kind services match is included in the adopted budget as well.							



Agenda Item:						
Land Acquisition for CSAH 10 Bridge Repla	cement and Roadway Impr	ovement Projec	t # SAP 010-	610-047		
			Meeting			
Primary Originating Division/Dept: Public Works			Date: 4/1/2	2014		
			Item Type:			
Contact: Patrick Lambert	Title: Right of Way Agent		Closed Sess	sion		
Amount of Time Requested: 25 minute	es			O v (•	
Presenter: Lyndon Robjent	Title: Public Works Director	/County	County Attachments:		s: Yes No	
Strategic Initiative:						
Communities: Create and maintain safe, healthy, a	and livable communities					
BACKGROUND/JUSTIFICATION:						
in Watertown, MN along with some roadway acquisition of additional right-of-way from nu have been acquired with negotiated settleme. In order to secure possession of the property eminent domain proceedings for the remaining there are several options for a settlement that ACTION REQUESTED:	umerous property owners alor ents. needed to build the project ir ng parcel, PID #85.0503420. N	ng the CSAH 10 and a second se	nd CSAH 27 c	orridors. All pa	arcels but one	
Motion to enter into closed session according and to develop counteroffers for the purchase					aisal data	
FISCAL IMPACT: None		FUNDING				
If "Other", specify:		County Dollars	=			
ij Giner , specijy.		, i				
FTE IMPACT: None		Total			\$0.00	
		Total			ŞU.UU	
Related Financial/FTE Comments:						
Office use only:						
RBA 2014 - 2451						

66



Agenda Item:					
Land Acquisition/Donation of Services at	t Lake Waconia Reg	ional Park			
Primary Originating Division/Dept: Public Works - Parks			Meeting Date: 4/1/ Item Type:		
Contact: Marty Walsh	Title: Parks Dire	ctor	Closed Ses		
Amount of Time Requested: 30 minute Presenter: Marty Walsh/Bob McGillivary		or/Senior Project	Attachmen	ts: O Yes O	lo
Strategic Initiative:			•		
Communities: Create and maintain safe, healthy,	and livable communiti	es			
BACKGROUND/JUSTIFICATION:					
Staff desires to update the County Board with information concerning the possible purchase of real property related to parcel 093000081. The acquisition of the parcel is consistent with County and Regional planning documents.					
ACTION REQUESTED: Motion to enter into closed session according to Minnesota Statutes Section 13D.05, Subd. 3(c)(3) in order to develop or consider offers or counteroffers for the purchase or sale of real property to the County.					
FISCAL IMPACT: None		FUNDING			
If "Other", specify:		County Dol	lars =		
FTE IMPACT: None		Total			\$0.00
D					
Related Financial/FTE Comments:					
Office use only:					
RBA 2014 - 2484					