

Carver County Board of Commissioners June 6, 2017 Regular Session County Board Room Carver County Government Center Human Services Building Chaska, Minnesota

PAGE

9:00 a.m.	1.	a) b) c) d)	CONVENE Pledge of allegiance Public comments - Anyone wishing to address the Board of Commissioners on an item not on the agenda may come forward at this time. Please limit your comments to five minutes. New Employee Introduction
	2.		
	۷.	Agen	da review and adoption
	3.	Appro	ove minutes of May 16, 2017, Regular Session2-4
	4.	Comr	nunity Announcements
9:05 a.m.	5.	CONS	SENT AGENDA
		Comr 5.1 5.2 5.3 5.4 5.5 5.6 5.7 5.8	munities: Create and maintain safe, healthy and livable communities Professional Services Agmt. with Braun Intertec for the CSAH 61 Reconstruction Project - West Chaska Creek Phase 5 Request for approval to contract with MN DEPT OF CORRECTIONS 6 Request for approval to contract with BOLTON AND MENK INC for the 6 CSAH 61 Reconstruction Project - West Chaska Creek Phase 7 Bid Award for the 2017 Pavement Marking Contract with 8-11 Joint Powers Agreement for Construction on County Highway 34 12 Request for approval to contract with MN DEPT OF CORRECTIONS 12 Request for approval to contract with MN DEPT OF CORRECTIONS 13 Settlement Agreement for Right of Way Acquisition for CSAH 30 Safety 14-17 Improvement Project. 14-17 Issuance of Special Use Permits - Public Events in County Regional 18-19
		servia 5.9 Grow	ections: Develop strong public partnerships and connect people to ces and information 20 th: Manage the challenges and opportunities resulting from growth levelopment Professional Services Agreement with Bolton and Menk Inc. for CSAH 61 Reconstruction Project - Brickyard Clayhole Phase 21 Amendment 2 to Joint Powers Agreement for the Highway 41/61 Corridor Study with the STATE OF MN 22 Contract with Greystone Construction 23

		5.14 Authorize Offers for Right-of-way Acquisition for the TH 41 Expansion Project - Jonathan Area Phase
		5.15 Timothy Geyen - Request for 3 High Amenity Lots
		5.16 Right of Way Services with Henning Professional Services, Inc. for TH 41
		Expansion Project - Jonathan Area Phase
		5.17 Resolution to approve Carver County Right of Way Plat No. 26 for the
		Highway 41 Expansion Project - Jonathan Area Phase
		5.18 Application for Schram Winery LLC dba Schram Vineyards to add
		Sunday On Sale Liquor to their current On Sale Liquor
		5.19 Amendment to Accept Larger MPCA Grant for Organic Composting
		Research
		5.20 Amendment 3 to Professional Services Agmt. for CSAH 61/TH 41 Corridor
		Study with Bolton & Menk 44
		Culture: Provide organizational culture fostering accountability to achieve goals and
		sustain trust/confidence in County government
		5.21 Work Stations for Social Service Annex
		5.22 Approval of the 2017-2018 Teamsters Sheriff's Office Detention Sergeants
		Collective Bargaining Agreement
		5.23 Approval of the LELS Local 289 Licensed Sergeants Unit Collective
		Bargaining Agreement
		Finances: Improve the County's financial health and economic profile
		5.24 Abatements/Additions
		5.25 Review Social Services/Commissioners Warrants NO ATT
9:05 a.m.	6.	COMMUNITIES: Create and maintain safe, healthy and livable communities
		6.1 Withdrawal from the Solid Waste Management Coordinating Board . 51-52
9:25 a.m.		ADJOURN AS COUNTY BOARD AND CONVENE AS CARVER COUNTY
		REGIONAL RAIL AUTHORITY
9:25 a.m.	7.	CONNECTIONS: Develop strong public partnerships and connect people to
0.20 a.m.		services and information
		7.1 City of New Germany, Request to Install an Electronic Message
		Board
9:30 a.m.		ADJOURN AS CARVER COUNTY REGIONAL RAIL AUTHORITY
		WORK SESSION
9:30 a.m.	Α.	COMMUNITIES: Create and maintain safe, healthy and livable communities 1. Buffer Law Update

10:15 a.m.

BOARD REPORTS

- 1. Chair
- 2. Board Members
- 3. Administrator
- 4. Adjourn

David Hemze County Administrator

UPCOMING MEETINGS

June 13, 2017No MeetingJune 20, 20174:00 p.m. Board MeetingJune 27, 20179:00 a.m. Board Work SessionJune 27, 20171:00 p.m. Board of EqualizationJuly 4, 2017No MeetingJuly 11, 20179:00 a.m. Board Meeting

Carver County Board of Commissioners Request for Board Action								
Agenda Item:								
Employee Introductions - AIS Lead Ir	ispectors							
Primary Originating Division/Dept: P	ublic Services - Planning & W	/ater Mgmt	Meeting Da	te: 6/6/2017				
Contact: Drew Dickhart	Title: AIS Coordin	ator	Item Type: New Employee Intro 🔽					
Amount of Time Requested: 5 r Presenter: Drew Dickhart	ninutes Title: AIS Coordina	tor	Attachmen	ts: ○Yes ●No				
Strategic Initiative: Culture: Provide organizational culture fost			t/confidence in	County government	~			
BACKGROUND/JUSTIFICATION:								
The Aquatic Invasive Species (AIS) pro their 2nd season as Lead Inspectors a	-		-		-			
ACTION REQUESTED:								
Welcome Cassandra and Alex to the	County.							
FISCAL IMPACT: Included in current	budget 🗸	FUNDING						
If "Other", specify:		County Dollar	rs =					
None								
FTE IMPACT: None		🚩 Total		\$0	0.00			
Related Financial/FTE Comments:								
Office use only:								
RBA 2017-4731								

A Regular Session of the Carver County Board of Commissioners was held in the County Government Center, Chaska, on May 16, 2017. Chair Tim Lynch convened the session at 4:09 p.m.

Members present: Tim Lynch, Chair, James Ische, Vice Chair, Gayle Degler and Tom Workman.

Members absent: Randy Maluchnik.

Under public participation, Karen Johnson Leuthner, 15735 38th Street, Mayer, clarified she did not represent the Hollywood Township Board and was present as a public watchdog. She responded to the comments made on Commissioner salaries last week and her objections to the increase. She pointed out the population differences between Hennepin and Carver County and questioned how they could compare themselves to larger counties.

She displayed photos of the Hollywood Township radio tower site and the generator. She pointed out changes that were being made at the site at the time of construction. She explained she made calls to alert authorities to make them aware of what was going on but no one helped. She stressed this was making people sick, that the County was responsible for the CUP and handed photos to the County Attorney.

Degler moved, Workman seconded, to approve the agenda. Motion carried unanimously.

Ische moved, Degler seconded, to approve the minutes of the May 2, 2017, Regular Session. Motion carried unanimously.

Community announcements were made by the Board.

Ische moved, Workman seconded, to approve the following consent agenda items:

Awarded contract to Henry G. Meigs LLC in the amount of \$383,568.24 for bituminous seal coat materials, pending finalization of the contract review process.

Resolution #27-17, Supporting the Metro Municipal Agreement Program Grant Application for the Highway 212 Flashing Yellow Arrow Retrofit.

Resolution #28-17, Authorizing Offer of Compensation to Landowner for an Easement Required for the CSAH 30 Safety Improvement Project, Project #158789.

Accepted \$1,000 donation for Encore Adult Day Services Program.

Resolution #29-17, Supporting the Metro Municipal Agreement Program Grant Application for the Improvements on CSAH 18 (Lyman Blvd.) from CSAH 15 (Galpin Blvd.) to a Quarter Mile West of TH 41.

Resolution #30-17, County Board Acknowledgment Project 108609-Bridge No. 10548 Construction Project Final Payment.

Approved a joint powers agreement with the City of Chaska for the CSAH 61 Reconstruction-West Chaska Creek Phase Project pending finalization of the contract review process.

Authorized Park staff to proceed with finalizing and issuing the special use permit to Podium Sports Marketing.

Approved an agreement with TC&W Railroad Company for the railroad crossing replacement at CSAH 11, pending finalization of the contract review process.

Approved the purchase of a Ford truck from Waconia Ford, truck accessory equipment from Towmaster and Aspen Equipment and approved the purchase of Ingersoll Rand Compactor from Joe Welch Equipment and Pro Patch wagon from Ruffridge Johnson, Inc., for \$185,018.

Approved out of state travel for Andrew Edgcumbe to attend the 2017 Aquatic Plant Identification Training in Wisconsin.

Approved Veterans Services STOC employee position adjustment.

Resolution #31-17, Authorizing Payment of a Settlement of Compensation to Landowner for Easements Required for the CR 110 Road Construction, Project #148765.

Resolution #32-17, Authorizing Payment of a Settlement of Compensation to Landowner for Easements Required for the CR 110 Road Construction, Project #148765.

Approved issuing temporary and permanent utility easements to Parkside Church, approved amending agreements with the Metropolitan Council and LCCMR and authorize the Board Chair to sign and have all necessary documents recorded contingent upon:

•Payment of \$1,395 to ENRTF per the LCCMR action December 6, 2016

•Agreement for restoration of the easement area to an improved ecological condition

•Issuance of "first right of refusal" to Carver County for Waconia Alliance Church property

•Receipt of Consent to Easement Agreement from the Metropolitan Council

•Approval of Risk and Attorney Offices

Approved joint powers agreement with City of Carver for the CSAH 11 Corridor Study, pending finalization of the contract review process.

Professional services agreement with Braun Intertec Corporation for material testing for the CR 110 construction-Waconia School Phase Project in the amount of \$104,635.40, pending finalization of the contract review process.

Professional services agreement with WSB & Associates, Inc., for \$160,000.00 for the CSAH 11 Corridor Study-West Carver Area, pending finalization of the contract review process.

Appointed Kelly Miller as Carver County Deputy Director of Emergency Management in accordance with Minnesota Statutes Chapter 12.

Resolution #33-17, Master Partnership Contract Between State of Minnesota and County of Carver.

Reviewed May 9, 2017, Community Social Services' actions/Commissioners' warrants in the amount of \$278,315.89 and reviewed May 16, 2017, Community Social Services' actions/Commissioners' warrants in the amount of \$529,018.12.

Motion carried unanimously.

Jackie Hamre, Employee Relations, requested the Board recognize the County's 2016 retirees. The retirees recognized and thanked for their service included Brenda Dehmer, Katherine Paulsen, Charles Churchill, Daniel Koziolek, Sandra Kopel, Lester Crowl, Jan Radde, Mary Barrett, Helen Manion, Kathy Perschmann, Linda Prybylo, George Borchardt, Melvin Cain, James O'Connell; Linda Jansen, Bernard Karnes, Pam Schulz and James Shelhamer.

Lyndon Robjent, Public Works, appeared before the Board to recognize the awards the County received for the Southwest Reconnection Project and to recognize Darin Mielke for receiving the national County Project Manager of the Year award. He highlighted the project and pointed out the County's financing allowed them to complete the project. He noted this solved the seasonal flooding issue that had shut down the roadway in the past.

Robjent stated this was a shining achievement for the County and he was proud of his deputy engineer who was instrumental in getting the project completed on time and on budget. He stated Mr. Mielke received the award at the County Engineer's Conference and wanted to recognize him and the awards the project received.

Chair Lynch concurred Mr. Mielke did an outstanding job and thanked him.

Workman moved, Degler seconded, to adjourn the Regular Session at 4:40 p.m. and go into a work session to review findings on the assessment related to the Solid Waste Management Coordinating Board. Motion carried unanimously.

David Hemze County Administrator

(These proceedings contain summaries of resolutions/claims reviewed. The full text of the resolutions and claims reviewed are available for public inspection in the office of the county administrator.)

Carver County Board of Commissioners Request for Board Action								
Agenda Item: Professional Services Agmt. with Braun	Agenda Item: Professional Services Agmt. with Braun Intertec for the CSAH 61 Reconstruction Project - West Chaska Creek Phase							
Primary Originating Division/Dept: Publi	c Works - Program Delivery	V	Meeting Date:	6/6/2017				
Contact: Jeff Evens	Title: Construction Coor	dinator	Item Type: Consent	V				
Amount of Time Requested: min	Title:		Attachments:	⊖Yes				
Strategic Initiative: Communities: Create and maintain safe, health	ny, and livable communities		·	V				
BACKGROUND/JUSTIFICATION: Braun Intertec has submitted a proposal to provide construction materials testing services during site grading, utility installation, bridge construction, general concrete placement, and bituminous paving for the CSAH 61 Reconstruction Project for Carver County in the City of Chaska. Due to the demands of other projects this summer, we do not have adequate internal staffing to complete this work in-house. Carver County has worked successfully with Braun Intertec in the recent past and the proposal is reasonable based on past work with them. ACTION REQUESTED: Approve a Professional Services Agreement with BRAUN INTERTEC CORPORATION for \$36,966.00 for construction materials testing services on the CSAH 61 Reconstruction Project - West Chaska Creek Phase, pending finalization of the contract review process.								
FISCAL IMPACT: Included in current budget If "Other", specify: County Dollars = MnDOT Turnback Funds \$36,966.00 Total \$36,966.00								
Insert additional funding source Related Financial/FTE Comments: It is anticipated that MnDOT Turnback funding will cover all of the engineering costs for this project.								
Office use only:								



Agenda Item:							
Request for approval to contract with Minnesota Department of Corrections							
Primary Originating Division/Dept: Court S	ervices	Meeting Da	te: 6/6/2017				
Contact: Eric Johnson	Title: Court Services Supervisor	Item Type: Consent	~				
Amount of Time Requested: minut	es	Attachment	s: ○Yes ●No				
Presenter:	Title:	Attachment	s. Tes Ono				
Strategic Initiative:							
Communities: Create and maintain safe, healthy,	and livable communities		✓				
BACKGROUND/JUSTIFICATION:							
Agreement with the State of Minnesota to the community while providing communit		nty to supervise adu	It and juvenile offenders in				
Carver County has contracted for STS services with the MN Department of Corrections since 1990. Each year, the STS Crew Leader supervises groups of offenders on probation and those released from the jail for the purpose of reducing jail sentences and fulfilling court orders. As a result, Carver County benefits from the labor provided by non-violent offenders. STS crews have worked directly with Carver County Parks, Public Works, Environmental Services, Carver County Facilities, Sheriff's Office, Three Rivers Park District, and many other entities, including cities and townships. In 2015-2016, STS crews completed over 10,000 hours of work in Carver County. The State of Minnesota covers 25% of the total cost of the program each year, including management and training for crew leaders, maintenance of vehicles and equipment, fuel costs, insurance and liability. Court Services also receives additional outside revenue over \$10,000 through a service contract with Three Rivers Park District, and through other user fees.							
ACTION REQUESTED: Motion to approve contract with Minneso	ta Department of Corrections for the	Sentence to Service	(STS) program in Carver				
County for FY 2018-19.							
FISCAL IMPACT: Included in current budg	et 🔽 FUNDII	NG					
If "Other", specify:	County	v Dollars =	\$131,595.75				
	FYs 20	18-19					
FTE IMPACT: None	Total		\$131,595.75				
Related Financial/FTE Comments:	🔄 Inse	ert additional funding					
FY 2018= \$63,881.43 FY 2019= \$67,714.32							
1 2010 903,001.43 11 2013- 907,714.32							
Office use only:							



Item Type:	ek P						
Primary Originating Division/Dept: Public Works - Program Delivery							
Item Type:							
Contact: Scott Smith Title: Design Engineer Consent							
Amount of Time Requested: minutes Presenter: Title: Attachments: •Yes ONo							
Strategic Initiative: Communities: Create and maintain safe, healthy, and livable communities	>						
BACKGROUND/JUSTIFICATION: Bolton and Menk, Inc. (BMI) has completed the design of the CSAH 61 Reconstruction Project - West Chaska Creek Phase, and the county will be in need of assistance with performing the various professional services that are required as part of construction portion of this project. Most of these professional services will occur during the 2017 construction season, but, as part of finalizing a project, are expected to extend into 2018 as well. BMI has prepared a proposal that will provide all the necessary services to fullfil the required construction inspection, documentation and adminstration professional services for this project. This proposal is in accordance with the County's needs and past discussions that have occurred as part of the project. Due to other staffing demands this summer, we are not able to provide the internal staffing needed for the project. ACTION REQUESTED: Motion to contract with BOLTON AND MENK INC for construction professional services for the CSAH 61 Reconstruction Project - West Chaska Creek Phase, pending finalization of the contract review process.							
FISCAL IMPACT: Included in current budget FUNDING If "Other", specify: County Dollars = MnDOT Turnback Funds \$358,944.00							
FTE IMPACT: None MnDOT Turnback Funds \$358,944.00 FTE IMPACT: None \$358,944.00							
Related Financial/FTE Comments:							
It is anticipated that all of the engineering costs for this project will be reimbursed with MnDOT Turnback funding.							

Office use only: RBA 2017- 4763



Agenda Item:					
Bid Award for the 2017 Pavement Markin	g Contract with SI	R LINES-A-LOT			
Primary Originating Division/Dept: Public V	Vorks - Program Deli	very	Meeting Da	te: 6/6/2017	
Contact: Dan McCormick	Title: Transport	ation Manager	Item Type: Consent	V	
Amount of Time Requested: minut Presenter:	es Title:		Attachmen	ts: ●Yes ○No	
Strategic Initiative: Communities: Create and maintain safe, healthy,	and livable communit	ties			~
BACKGROUND/JUSTIFICATION: This project includes annual maintenance : highways and conform to the MNMUTCD. 2017 Application of Pavement Markings. A Lot, Inc. (Edina, MN) with a total bid of \$24 Estimate was \$281,185.55. The Bid Summ	Carver County Pul total of three (3) I 49,041.75, which w	blic Works held a bi bids were received	id opening on Thur and the low respor	sday May 4th, 2017 Isibile bidder is Sir L	for the ines-A-
ACTION REQUESTED:					
Motion to adopt a resolution to award a co County 2017 Application of Pavement Mar process.					
FISCAL IMPACT: Included in current budg If "Other", specify:	jet 🔽	FUNDIN County	IG Dollars =	\$249,0	941.75
FTE IMPACT: None		🔽 Total		\$249,0	11 75
Related Financial/FTE Comments:			rt additional fundin		,41.75
Office use only:					

5/16/2017



CCHD Project Bid Summary

Project Name: 2017 Pavement Marking Program Contract No.:Client: CARVER COUNTYProject No.:178016Bid Opening: 05/16/2017 2:00 PMOwner:CARVER COUNTY

Vendor Number	Business Name	Total Bid Amount	Percent Over/Under Estimate
	Engineers Estimate	\$281,185.55	
N/A	Sir Lines-A-Lot	\$249,041.75	11.43% UNDER ESTIMATE
N/A	Traffic Marking Service, Inc.	\$260,293.36	7.43% UNDER ESTIMATE
5087	AAA STRIPING	\$270,080.04	3.95% UNDER ESTIMATE

BOARD OF COUNTY COMMISSIONERS CARVER COUNTY, MINNESOTA

 Date:
 June 6, 2017
 Resolution No:

 Motion by Commissioner:
 Seconded by Commissioner:

Awarding of the 2017 Application of Pavement Markings Project Carver County Contract 17-236

WHEREAS, The County Engineer has secured and designated funding for this contract in the current fiscal year Road and Bridge budget; and

WHEREAS, On Thursday, May 4th, 2017 at 2:00 p.m. at Carver County Public Works, 11360 Highway 212, Cologne, Minnesota, three (3) sealed electronic bids were received by Carver County Public Works and opened by two (2) representatives of Carver County Public Works for the 2017 Application of Pavement Markings Project, said bids for the responsible bidders are summarized as follows:

<u>Contractor</u>	<u>Total Bid</u>	Over/Under Engineers Estimate
Sir Lines-A-Lot, Inc.	\$249,041.75	-11.43%
Traffic Marking Service, Inc.	\$260,293.36	-7.43%
AAA Striping	\$270,080.04	-3.95%
Engineers Estimate	\$281,185.55	

And WHEREAS, after examination of the bids by Carver County Public Works, Sir Lines-A-Lot, Inc. is the successful low responsible bidder;

NOW THEREFORE, BE IT RESOLVED that the Carver County Board of Commissioners hereby authorizes and directs the Carver County Board Chairman and Carver County Administrator to enter into Carver County Contract 17-236 with Sir Lines-A-Lot, Inc. of Edina, MN, in the name of the County of Carver for the construction of the 2017 Application of Pavement Markings Project in accordance with the construction plans and specifications contained in the project manual; and

BE IT FURTHER RESOLVED that Carver County Public Works is hereby authorized and directed to return the proposal guaranty to the bidders, except that of the successful low responsible bidder and second and third lowest bidder, which shall be retained until the construction contract has been signed and the performance and payment bonds of the low responsible bidder have been executed; and

BE IT FURTHER RESOLVED that Carver County Engineer, or his designee, is hereby authorized to take actions necessary and to enter into work orders, change orders or supplemental agreements on behalf of Carver County with an amount less than twenty thousand dollars (\$20,000.00) and an increased aggregate project total of all project changes of forty-five thousand dollars (\$45,000.00), when time is of

the essence to make contract changes due to unforeseen construction conditions in order to minimize construction delays and to efficiently carry out the planned project improvements.

YES	ABSENT	NO

STATE OF MINNESOTA COUNTY OF CARVER

I, Dave Hemze, duly appointed and qualified County Administrator of the County of Carver, State of Minnesota, do hereby certify that I have compared the foregoing copy of this resolution with the original minutes of the proceedings of the Board of County Commissioners, Carver County, Minnesota, at its session held on the 6^{th} day of June, 2016, now on file in the Administration office, and have found the same to be a true and correct copy thereof.

Dated this 6th day of June, 2017.

Dave Hemze

County Administrator

	unty Board of Co quest for Board A			CARVER		
Agenda Item:						
Joint Powers Agreement for Co	nstruction on County Highway	34 with MicLeod County				
Primary Originating Division/Dep	ot: Public Works - Program Deliver	ry 🔽 M	Neeting Date:	6/6/2017		
Contact: Darin Mielke	Title: Assistant Pu	hlic Works Director	tem Type: Consent	\checkmark		
Amount of Time Requested:	minutes					
Presenter:	Title:	Δ	Attachments:	⊖Yes ●No		
Strategic Initiative:						
Communities: Create and maintain sa	ife, healthy, and livable communities			\checkmark		
BACKGROUND/JUSTIFICATION: McLeod County is planning to reconstruct McLeod County Highway 3 from McLeod County Highway 9 to approximately 500 feet east of the Carver County line in 2017. Work on Carver County Highway 34 is needed in order to correct the cross slope of the highway and to properly transition to the work occuring in McLeod County. McLeod County is proposing to pay for all of the project development costs, such as engineering and construction administration. Carver County would pay for the actual construction costs incurred for work performed on Carver County Highway 34. A joint powers agreement has been developed by McLeod County that includes these proposed conditions between Carver County and McLeod County. ACTION REQUESTED: Approve a Joint Powers Agreement with McLeod County for Construction on County Highway 34, pending finalization of the contract review process.						
FISCAL IMPACT: Included in cur	rrent budget 🔽	FUNDING				
If "Other", specify:		County Dollars =				
FTE IMPACT: None		CSAH Reg. Cons	t.	\$55,167.25		
FIE INIPACI.		Total		\$55,167.25		
Related Financial/FTE Comments	5:	Insert additic	onal funding so	ource		
Office use only:						
RBA 2017- 4735						

Carver County Bo Request fo	oard of Commiss or Board Action	ioners		CARVE	ER TY
Agenda Item: Request for approval to contract with MN D	EPT OF CORRECTIONS				
Primary Originating Division/Dept: Court Serv		>	Meeting Date:	6/6/2017	
Contact: Eric Johnson T	Title: Court Services Director		Item Type: Consent	\checkmark	
Amount of Time Requested: minutes Presenter: Tit	tle:		Attachments:	OYes ⊙No	
Strategic Initiative: Communities: Create and maintain safe, healthy, and	d livable communities				\checkmark
BACKGROUND/JUSTIFICATION: Biennial grant from MN Department of Corre	ections for caseload relief.				
ACTION REQUESTED: Motion to contract with MN DEPT OF CORRE	CTIONS to receive grant dolla	rs for caseloa	d relief.		
FISCAL IMPACT: Included in current budget		INDING ounty Dollars	_	\$196,908	00
If "Other", specify: FTE IMPACT: None					
Related Financial/FTE Comments:		o tal Insert additi	onal funding sc	\$196,908 purce	.00
\$98,454 per year					
Office use only: RBA 2017- 4743					



Agenda Item: Settlement Agreement for Right of Way Acquistion for CSAH 30 Safety	/ Improvement P	roject		
	-	Veeting Date:	6/6/2017	
Primary Originating Division/Dept: Public Works - Program Delivery		vieeting Date:	0/0/2017	
		tem Type:		
Contact: Patrick Lambert Title: Right-of-Way Agent		Consent	\checkmark	
Amount of Time Requested: minutes	Ī		0	
Presenter: Title:	/	Attachments:	●Yes ○No	
Strategic Initiative:				
Communities: Create and maintain safe, healthy, and livable communities				\checkmark
BACKGROUND/JUSTIFICATION:				
The 2017 construction season includes safety improvements to CSAH 3	0 from the City of	f New Germany	y on the west to th	e City
of Mayer on the east. Additional right-of-way is needed to complete th	is project. Carve	r County has o	btained Minimum	
Damages Assessments completed by the County's Right-of-Way Agent	for the acquisitio	n of permanen	t roadway and	
temporary easements along the construction corridor. The County Boa	rd previously aut	horized initial	offers to property	
owners based on the values in the minimum damage acquisition asses	sments.			
The Carver County Right of Way Agent has negotiated a settlement wit	h tha proparty av	wher of the har		10400
The Carver County Right of Way Agent has negotiated a settlement wit	in the property ov	viter of the par	cei oli Pid # 50.00	10400.
ACTION REQUESTED:				
Adopt a resolution authorizing payment of negotiated settlements with	the property ow	ners of PID # 5	0.0010400 for	
easements required for the CSAH 30 Safety Improvement Project (1587	'89).			
FISCAL IMPACT: Included in current budget				
	FUNDING County Dollars	_		
If "Other", specify:	-		\$4,512	00
FTE IMPACT: None	CSAH Reg. Cons			
			\$4,512	.00
Related Financial/FTE Comments:	Insert addition	onal funding so	urce	
Office use only:				

BOARD OF COUNTY COMMISSIONERS CARVER COUNTY, MINNESOTA

Date: June 6, 2017_____ Motion by Commissioner: _____

Resolution No: _________Seconded by Commissioner: ______

Resolution Authorizing Payment of Settlements of Compensation to Landowners for Easements Required for the CSAH 30 Safety Improvement Project, Project Registry # 158789

- WHEREAS, the Board of Commissioners of Carver County is the official governing body of Carver County ("County"); and
- WHEREAS, the County, acting by and through its Board of Commissioners, is authorized by law to acquire land and other interests in real estate which are needed for public use or purpose; and
- WHEREAS, Carver County wishes to make safety improvements to CSAH 30, Project #158789, ("Project"); and
- WHEREAS, in order to complete the Project it is necessary for the County to purchase property interests from the property described in Exhibit A attached hereto; and
- WHEREAS, the County's Right-of-Way Agent has completed Minimum Damages Acquisition Reports, (MDA's) to provide the County with the right-of-way agent's estimates of the damages caused by the County's acquisition of the property interests required for the Project; and
- WHEREAS, upon completion of the MDA's, the County made offers of compensation to the land owners for the needed property interests consistent with the right-of-way agent's estimate of the damages being incurred by the various owners as a result of the County's acquisitions; and
- WHEREAS, a settlement has been reached with a property owner impacted by the project.
- NOW, THEREFORE, BE IT RESOLVED by the Carver County Board of Commissioners as follows:
 - 1. The Board of Commissioners finds that it is necessary and for a public purpose for the County to acquire the property interests described in <u>Exhibit A</u> for the Project.

2. Based upon Minimum Damages Acquisition Reports completed by the County Rightof-Way Agent and negotiations with the affected property owners by the Director of Public Works or agents under his supervision pay to said property owner the negotiated settlements amounts in total of \$4,512.00.

YES	ABSENT	NO

STATE OF MINNESOTA)) ss. COUNTY OF CARVER)

I, Dave Hemze, duly appointed and qualified County Administrator of the County of Carver, State of Minnesota, do hereby certify that I have compared the foregoing copy of this resolution with the original minutes of the proceedings of the Board of County Commissioners, Carver County, Minnesota, at its session held on the 6th day of June, 2017, now on file in the Administration office, and have found the same to be a true and correct copy thereof.

Dated this 6th day of June, 2017.

Dave Hemze

County Administrator

Subscribed and sworn to before me this _____ day of ______, 2017.

Notary Public _____

My Commission Expires _____

Notary Stamp

Exhibit A

Property Interests Required for Safety Improvements on CSAH 30 From New Germany to <u>Mayer</u> Project #158789

(Acquisition) P.I.D. No. 50.0010400

Margaret Courtney

Taking of permanent roadway easement for right of way purposes over CSAH 30 (containing 1,483.33 sq. ft., more or less).

Settlement Amount: \$4,512.00.



Agenda Item:						
Issuance of Special Use Permits - Public Eve	nts in Cour	nty Regional Parks Systen	ו			
Primary Originating Division/Dept: Public	Works - Pa	arks	~	Meeting Date:	6/6/2017	
Contact: Sam Pertz	Title: Pa	rks & Trails Supervisor		Item Type: Consent	~	
Amount of Time Requested: minute	s				0	
Presenter:	Title:			Attachments:	○ Yes ● No	
Strategic Initiative:						
Communities: Create and maintain safe, healthy	, and livable	communities				~
BACKGROUND/JUSTIFICATION:						
By County Ordinance Chapter 91: Use perr	nits shall b	be required for the exclus	ive or sp	ecial use of all	or portions of park	areas
and facilities when they are closed to the	public; to c	conduct certain activities	not norn	nally permitted	as per conditions of	ofthis
chapter; for regulation of large group acti	vities, as de	efined herein, or to reduc	e or elim	inate certain u	ser fees for groups,	as
defined herein.						
Below are the details for upcoming events	planned w	vithin the the County Regi	onal Parl	k System that ha	ave requested Speci	al Use
Permits.	promeerin					
Final Stretch Endurance Events (Endurance)					
 Sunday June 25th 2017 - Waconia Endurance event for adult athletes 500-600 in total for attendance Use of beach area for swim, run & Insurance requirements obtained All portions of the park remain ope Special use fees are charged to hos This event has been permitted by the 	bike routes on to the pu of the event	s in/out of the park ublic t in the park consistent w			e	
Waconia Chamber of Commerce (Firework	(s Display)					
 Tuesday, July 4th 2017 - Waconia I 4th of July fireworks display 3,000+ spectators in attendance Fireworks display is launched eas park remain open Insurance requirements obtained Special use fees are not charged fo This event has been permitted by the 	t of the Wa r pubic fire	aconia Event Center. This eworks displays consiste	nt wiht tł	ne 2017 Fee Sch	-	of the
USA Compliance (Fireworks Display)						
 Tuesday, July 4th 2017 - Minnewas 4th of July firework display 2,000+ spectators in attendance Display is launched from former pareas of the park remain open 			s closed t	to the public du	ring the event. Othe	۶r

- Insurance requirements obtained
- Special Use fees are not charged to for public fireworks display consistent with the 2017 Fee Schedule
- This event has been permitted by the Parks Department for 8+ years with no issues reported

SISU Endurance (Running Event)

- Friday, July 7th 2017 Minnewashta Regional Park
- 5k running challenge for Adult Athletes
- 400-500 total in attendance
- Route will use portions of the multi-use trail system within the park and base the event out of Shelter #5.
- Insurance requirements obtained
- All portions of the park remain open to the public
- Special use fees are charged to host the event in the park consistent with the 2017 Fee Schedule
- · This event is new to the Parks Department, but has a good track record with the City of Excelsior Parks Department

The Park Commission recommended approval of issuing Special Use Permit(s) for the above listed events at its May 10, 2017

regular meeting. ACTION REQUESTED: Authorize the Park Staff to proceed with finalizing and issuing the Special Use Permit(s) to the organized groups listed. V FISCAL IMPACT: None FUNDING County Dollars = \$0.00 If "Other", specify: \sim FTE IMPACT: None Total \$0.00 Insert additional funding source Related Financial/FTE Comments: Office use only: RBA 2017- 4754

Carver County Board of Commissioners Request for Board Action					
Agenda Item: Lobbying Services Agreement					
Primary Originating Division/Dept:	Administration (County)		Meeting Da	nte: 6/6/2017	
Contact: David Hemze	Title: County Adr	ninistrator	Item Type: Consent	~	
Amount of Time Requested: Presenter:	minutes Title: County Adm	inistrator	Attachmen	ts: ○Yes ●No	
Strategic Initiative: Connections: Develop strong public partn	erships and connect people to	services and information	1	V	
BACKGROUND/JUSTIFICATION: The purpose of this Board Action is three years. The agreement takes a provides lobbying services at an ecc The cost for 2018 will be \$6,945.75 inflation. ACTION REQUESTED:	advantage of the similar le nomical rate.	gislative interest and	efforts betweer	Scott and Carver County and	
1. Motion to approve the amer	ndment to the Lobbying Se	rvices Agreement wi	th Scott County.		
FISCAL IMPACT: Other If "Other", specify:		FUNDING County Do	llars =	\$6,945.74	
FTE IMPACT: None Related Financial/FTE Comments:		Total	additional fundin	\$6,945.74 g source	
Part of 2018 budget request.					
Office use only: RBA 2017- 2774					

Carver County E Request	Board of Comm for Board Actio		CARVER
Agenda Item:			
Professional Services Agreement with Bo	Iton and Menk Inc. for CSAI	H 61 Reconstruction Project	- Brickyard Clayhole Phase
Primary Originating Division/Dept: Public V	Norks - Program Delivery	Meeting D	ate: 6/6/2017
Contact: Darin Mielke	Title: Assistant Public Wo	orks Director Consent	V
Amount of Time Requested: minut Presenter:	tes Title:	Attachmer	its: ○Yes ●No
Strategic Initiative:			
Growth: Manage the challenges and opportunitie	es resulting from growth and dev	elopment	\checkmark
BACKGROUND/JUSTIFICATION: Bolton and Menk is nearing completion of Works has requested a proposal for prelim the vision established as part of the Highw Downtown Chaska. This proposal is in acco the Highway 41/61 Corridor Study. ACTION REQUESTED: Approve a Professional Services Agreemen Brickyard Clayhole Phase, pending finaliza	hinary design of CSAH 61 fro yay 41/61 Corridor Study an ordance with the County's n ht with BOLTON AND MENK tion of the contract review p	om approximately TH 41 to Ye d to solidify the layout and d eeds and on past discussions INC. for \$49,860.00 for CSAH	ellow Brick Road to further etails for CSAH 61 in that have occurred as part of
FISCAL IMPACT: Included in current budg	get 🔽	FUNDING	¢ 40.000.00
If "Other", specify:		County Dollars =	\$49,860.00
FTE IMPACT: None		Total Insert additional fundir	\$49,860.00 g source
Related Financial/FTE Comments:			
The funding is listed as County Dollars, how	wever, this cost is eligible fo	r MnDOT Turnback Funding.	
Office use only:			



Agenda Item:				
Amendment 2 to Joint Powers Agreement for the Highway 41/61 C	orridor Study with	the STATE OF I	MN	
		Meeting Date:	6/6/2017	
Primary Originating Division/Dept: Public Works - Program Delivery	\checkmark	wieeting Date.	0,0,001	
		Item Type:		
Contact: Darin Mielke Title: Deputy County En	gineer	Consent	\checkmark	
Amount of Time Descented.		<u></u>		
Amount of Time Requested: minutes		Attachments:	⊖Yes ●No	
Presenter: Title:				
Strategic Initiative:	valannant			
Growth: Manage the challenges and opportunities resulting from growth and de	velopment			\checkmark
BACKGROUND/JUSTIFICATION:				
Carver County and MnDOT entered into a joint powers agreement for				
City of Carver, City of Chaska and the City of Chanhasen. More effor				
to secure municipal consent with the City of Chaska for the Downtov				
was undertaken to fully understand future transportation and pedes		Downtown suba	area, which resulted	in
agreement from all of the agency partners on the preferred alternati	ve.			
This amendment provides for an increase in layout and preliminary c	osts due to the am	ount of coordir	nation and design	
iterations beyond what was anticipated, in order to gain municipal co			-	by
the County requires additional compensation from MnDOT for the St				-
scope of work, other than the additional consultant effort and delive	ry dates of require	d tasks.		
ACTION REQUESTED:				
Approve an amendment with the STATE OF MN for \$65,000.00 for a	ditional services for	or the Highway	41/61 Corridor	
Study, pending finalization of the contract review process.				
FISCAL IMPACT: None	FUNDING			
If "Other", specify:	County Dollars	=		
	MnDOT		\$65,000.0	00
FTE IMPACT: None	Total		\$65,000.0	00
	🗖 Incert addit	ional funding so		
Related Financial/FTE Comments:			uice	
MnDOT has agreed to pay for additional resources needed and part of	of the State Highwa	av 41 portion of	the study.	
		.,		
Office use only:				

Carver County Board of Com Request for Board Ac		5	CARVER	
Agenda Item:				
Contract with Greystone Construction				
Primary Originating Division/Dept: Public Services	>	Meeting Da	te: 6/6/2017	
Contact: Jim Kuchelmeister Title: Facilities Servic	es Manager	Item Type: Consent	V	
Amount of Time Requested: minutes Presenter: Title: Facilities Manage	er	Attachment	s: ○Yes ●No	
Strategic Initiative:				
Growth: Manage the challenges and opportunities resulting from growth and	l development			V
Services Office space. Facility Services is recommending a contract Government Center to provide the best environment for the new carpeting, painting, and lighting, the construction of two new office Facility Services received two quotes on the project: Greystone Co Facility Services is recommending the Greystone quote plus a proj ACTION REQUESTED: Motion to contract with Greystone Construction pending complet	Veteran Services Of ces, and new admin instruction at \$54,3 ect contingency of s	fice. This pro istrative and v 00 and Core C \$8,000.	ect will include new vaiting areas. onstruction at \$57,723.	
FISCAL IMPACT: Included in current budget	FUNDING			
If "Other", specify:	County Dolla	rs =	\$62,300.00	
FTE IMPACT: None	✓ Total		\$62,300.00	
Related Financial/FTE Comments:	🔄 Insert add	litional funding	j source	
The project includes \$54,300 for the construction contract plus a c	contingency of up to	\$8,000 for a	total of \$62,300. If approv	ed,
the project will be funded by dollars rolled over from the 2016 fac	ility services budget			
In addition, there will be a separate contract for furniture.				
Office use only:				



Agenda Item:						
Resolution to Approve a Right of Way Se	ttlement for Parce	els 4, 4A, 4B 8	& 4C of the So	outhwest Recon	nection Project	
Primary Originating Division/Dept: Public V	Norks - Program Deli	ivery	Y	Meeting Date:	6/6/2017	
Contact: Patrick Lambert	Title: Right-of-V	Nay Agent		Item Type: Consent	~	
Amount of Time Requested: minut Presenter:	es Title:			Attachments:	●Yes ○No	
Strategic Initiative:						
Growth: Manage the challenges and opportunitie	es resulting from grow	th and develop	ment			\checkmark
BACKGROUND/JUSTIFICATION:						
Carver County is the lead agency for the Se	outhwest Reconne	ction Proiect	. the construc	tion of the TH 1	01 bridge over tl	he
Minnesota River Valley from Shakopee to		-			-	
Chanhassen. Several easements were requ				<i>"</i> (1)01/101		
channassen. Several casements were requ		the project.				
#25.0350500, for the right of way/easeme prepared that describes the terms of the s		e project. A Si	tipulation of F	inal Settlement	Agreement has l	been
ACTION REQUESTED:						
Adopt a resolution approving payment of	\$55,000 to proper	ty owners and	d interested p	arties for acquis	sition of	
Parcels 4, 4A, 4B and 4C of the Southwest	Reconnection Proj	ject and auth	orize the Chai	r of the County	Board and Count	ty
Administrator to sign the Stipulation of Fir	al Settlement Agr	eement.				
FISCAL IMPACT: Included in current budg	get 🔽		UNDING			
If "Other", specify:		C	County Dollars	5 =		
			State Turnbac	k Funds	\$41,25	50.00
FTE IMPACT: None		✓ (City of Chanha	issen	\$6,87	75.00
		C	CSAH Funds		\$6,87	75.00
		т	otal		\$55,00	00.00
			Insert addit	tional funding so		
Related Financial/FTE Comments:				-		
\$2,660 has been paid to the property own	er. The net amour	nt to be paid	from this action	on is \$52,340.00		
Office use only:						
RBA 2017- 4737						

BOARD OF COMMISSIONERS CARVER COUNTY, MINNESOTA

RESOLUTION NO. 17-____

A Resolution Authorizing Acquisition of Easement Areas Encumbering Parcels 4, 4A, 4B & 4C Required for the TH101 Bridge and CSAH 61 'Y' Intersection Project, also known as the Southwest Reconnection Project

WHEREAS, the Board of Commissioners of Carver County is the official governing body of Carver County ("County"); and

WHEREAS, the County, acting by and through its Board of Commissioners, is authorized by law to acquire land and other interests in real estate which are needed for public use or purpose; and

WHEREAS, Carver County wishes to construct roadway and related improvements as part of the TH101 and CSAH 61 'Y' Intersection Project aka The Southwest Reconnection Project ("Project"); and

WHEREAS, on September 3, 2013, by its Resolution No. 47-13, the Board of Commissioners approved Carver County Right of Way Plat No. 21 (County State Aid Highway No. 61) to identify right of way required by the County to construct the Project; and

WHEREAS, based upon appraisals prepared by independent real estate appraisers, and in accordance with authorization of the Board of Commissioners, agents of the County have previously made offers of compensation to owners of property affected by the Project for the easements required for the Project, and have now reached agreement with the owners of Acquisition Parcels 4, 4A, 4B and 4C which is legally described in <u>Exhibit A</u> attached hereto; and

WHEREAS, the Board of Commissioners finds the proposed terms of settlement reasonable and in the best interests of the County:

1

NOW, THEREFORE, BE IT RESOLVED BY THE BOARD OF COMMISSIONERS OF THE COUNTY OF CARVER IN REGULAR MEETING ASSEMBLED, that the Board of Commissioners hereby approves payment of \$55,000 to Brad & Heidi Moe, fee owner of Acquisition Parcels 4, 4A, 4B & 4C and remainder, as described in the Stipulation of Final Settlement Agreement for Condemnation Court File 10-CV-13-1345, as compensation for the Easement area described in Exhibit A and remainder, attached hereto.

BE IT FURTHER RESOLVED, that the County Attorney and legal counsel retained by the County are authorized and directed to take all steps necessary to acquire the easements described herein in form acceptable to the County Attorney and legal counsel for the County.

Adopted this 6th day of June, 2017 by the Carver County Board of Commissioners.

YES	ABSENT	NO
STATE OF MINNESOTA)	
COUNTY OF CARVER) ss.)	

I, Dave Hemze, duly appointed and qualified County Administrator of the County of Carver, State of Minnesota, do hereby certify that I have compared the foregoing copy of this resolution with the original minutes of the proceedings of the Board of County Commissioners, Carver County, Minnesota, at its session held on the 6th day of June, 2017, now on file in the Administration office, and have found the same to be a true and correct copy thereof.

Dated this 6th day of June, 2017.

Dave Hemze

County Administrator

Subscribed and sworn to before me this 6th day of June, 2017.

Notary Public

My Commission Expires _____

Notary Stamp

Chair, Board of Commissioners

ATTEST:

Clerk, Board of Commissioners

Exhibit A

<u>Property Interests Required for TH 101 Bridge and CSAH 61 "Y" Intersection Project</u> <u>Also known as The Southwest Reconnection Project</u>

(Acquisition Parcels 4, 4A, 4B & 4C)

1201 Bluff Creek Drive, Chaska, MN 55318 P.I.D. No. 25.035-0500

Estate of Harold Francis Hesse, aka Harold F. Hesse and Harold Hesse– Fee owner Heidi R. Moe - Possible holder of an interest Brad Moe – Possible holder of an interest

Taking of permanent easement for right of way purposes over Parcel 4, Carver County Right of Way Plat No. 21, County State Aid Highway No. 61 (containing 0.14 acres, more or less).

Taking of temporary easements over Parcels 4A, 4B and 4C, Carver County Right of Way Plat No. 21, County State Aid Highway No. 61 (containing 0.07 acres, more or less, 0.05 acres more or less, and 0.06 acres, more or less, respectively).

Said temporary easements shall commence on April 1, 2014 and terminate on October 31, 2016.

Notwithstanding the foregoing attempt to identify all interests held by a party named herein, it is Petitioner's intention to encumber all interests owned by the named respondents in the above-described real estate.

-			
Agenda Item: Authorize Offers for Right-of-way Acquisition for the TH 41 Expansion	Project - Jonat	han Area Pha	se
Primary Originating Division/Dept: Public Works - Program Delivery	~	Meeting Dat	e: 6/6/2017
Contact: Patrick Lambert Title: Right-of-Way Agent		Item Type: Consent	\checkmark
Amount of Time Requested: minutes Presenter: Title:		Attachment	s: ●Yes ○No
Strategic Initiative: Growth: Manage the challenges and opportunities resulting from growth and deve	lopment		V
14, (Pioneer Trail), on the north. Additional right-of-way is needed to c appraisals to determine the value for the acquisition of permanent roa construction and drainage & utility easements along the construction of fulfill the project charter. ACTION REQUESTED:	omplete this pr dway, permane orridor. The pu	oject. The co ent sound bar irchase of the	unty has obtained certified rier, temporary easements is necessary to
FISCAL IMPACT: Included in current budget If "Other", specify:	FUNDING County Dollar	s =	
FTE IMPACT: None		nst.	\$14,950.00 \$406,775.00
			\$20,575.00
Authorize Offers for Right-of-way Acquisition for the TH 41 Expansion Project - Jonathan Area Phase Primary Originating Division/Dept: Public Works - Program Delivery Meeting Date: 6/6/2017 Item Type: Consent Contact: Patrick Lambert Title: Right-of-Way Agent Attachments: Oresont Consent Presenter: Title: Title: Strategic Initiative: Growth: Meeting Date: 6/6/2017 Item Type: Consent Consent Presenter: Title: Title: Strategic Initiative: Growth: Mease and opportunities resulting from growth and development BACKGROUND/JUSTIFICATION: The 2018 construction season includes a reconstruction and improvement project on TH 41 from TH 212 on the south to CSAH 14, (Pioneer Trail), on the north. Additional right-of-way is needed to complete this project. The county has obtained certified appraisals to determine the value for the acquisition of permanent roadway, permanent sound barrier, temporary construction and drainage & utility easements along the construction corridor. The purchase of the easements is necessary to fulfill the project charter. Action REQUESTED: Adopt a resolution to authorize written offers of compensation based on certified appraisals for easements required for the TH 41 Expansion Project - Jonathan Area Phase (#148758) FISCAL IMPACT: Included in current budget FUNDING County Dollars = \$14,950.00 TED \$406,775.00			

Office use only: RBA 2017- 4740

BOARD OF COUNTY COMMISSIONERS CARVER COUNTY, MINNESOTA

Date: ______ Motion By Commissioner: _____

Resolution No: _________Seconded by Commissioner: ______

Resolution Authorizing Offers of Compensation to Landowners for Easements Required for the TH 41 Roadway Improvements, Project #148758

- WHEREAS, the Board of Commissioners of Carver County is the official governing body of Carver County ("County"); and
- WHEREAS, the County, acting by and through its Board of Commissioners, is authorized by law to acquire land and other interests in real estate which are needed for public use or purpose; and
- WHEREAS, Carver County wishes to reconstruct TH 41 between US 212 on the south and through Pioneer Trail on the north end, Project #148758 ("Project"); and
- WHEREAS, in order to complete the Project it is necessary for the County to purchase property interests from each of the properties described in <u>Exhibit A</u> attached hereto; and
- WHEREAS, the County has hired appraisers who have completed valuation reports to provide the County with estimates of the damages caused by the County's acquisition of the property interests required for the Project; and
- WHEREAS, upon completion of the valuation reports, the County must make offers of compensation to the land owners for the needed property interests consistent with the valuation reports and review of the valuation reports, which estimates the damages being incurred by the various owners as a result of the County's acquisitions.
- NOW, THEREFORE, BE IT RESOLVED by the Carver County Board of Commissioners as follows:
 - 1. The Board of Commissioners finds that it is necessary and for a public purpose for the County to acquire the property interests described in <u>Exhibit A</u> for the Project.
 - 2. Based upon valuation reports, certified by an external review appraiser, the Director of Public Works or agents under his supervision shall make written offers of compensation to the property owners within the Project from whom property interests

are required, in the amounts of the independent appraisers' opinions (which total an aggregate amount of \$442,300 for 32 Parcels).

YES	ABSENT	NO
STATE OF MINNESOTA	· · · · · · · · · · · · · · · · · · ·	
STATE OF MIINNESUTA)) ss.	

COUNTY OF CARVER

I, Dave Hemze, duly appointed and qualified County Administrator of the County of Carver, State of Minnesota, do hereby certify that I have compared the foregoing copy of this resolution with the original minutes of the proceedings of the Board of County Commissioners, Carver County, Minnesota, at its session held on the 6^{th} day of June, 2017, now on file in the Administration office, and have found the same to be a true and correct copy thereof.

Dated this 6th day of June, 2017.

Dave Hemze County Administrator

Subscribed and sworn to before me this _____ day of ______, 2017.

Notary Public _____

)

My Commission Expires _____

Notary Stamp

	Property Interests Requir	EXHIBIT A red for the Reconstruction of	TH 41 from	US 212 Throug	gh Pioneer 1	Trail
<u>Const.</u> <u>Par.</u>	Owner(s) of Record	SP 1008-85	Property I.D Number	<u>New Road</u> <u>ROW</u> <u>Permanent</u> <u>Easement</u>	Temp Easement	Permanent Easement
		NEIGHBORHOOD THREE LOT 1,		<u>SQ. FT</u>	<u>SQ. FT</u>	<u>SQ. FT</u>
1	SAMUEL J STERNER	BLOCK 1	30.3700010	-	1,180	-
2	THE JONATHAN ASSOCIATION	NEIGHBORHOOD THREE OUTLOT G LAKE GRACE VIEW 2ND ADDITION	30.3700580	1,296	121	
3	THE JONATHAN ASSOCIATION	OUTLOT D	30.3060360	2,466	-	-
4	THE JONATHAN ASSOCIATION	LAKE GRACE VIEW 2ND ADDITION LOT 1, BLOCK 4	30.3060250	3,233	-	-
5	KELLY L BROUWER	LAKE GRACE VIEW 2ND ADDITION LOT 2, BLOCK 4	30.3060260	-	354	-
6	KELLY L BROUWER	LAKE GRACE VIEW 2ND ADDITION LOT 3, BLOCK 4	30.3060260	-	1,597	-
	RICHARD J & MINERVA	LAKE GRACE VIEW 2ND ADDITION				
7	ANDERSON	LOT 4, BLOCK 4 LAKE GRACE VIEW 2ND ADDITION	30.3060280	1,559	1,356	806
8	MCKENZI J SCOTT	LOT 5, BLOCK 4 LAKE GRACE VIEW 2ND ADDITION	30.3060290	753	241	669
9	DOUGLAS J & DEBBIE R NESBITT	LOT 6, BLOCK 4	30.3060300	353	447	300
10	DAVID B & TANYA A KNIPPEN	LAKE GRACE VIEW 2ND ADDITION LOT 7, BLOCK 4	30.3060310	253	548	215
11	PAUL D BORGMANN	LAKE GRACE VIEW 2ND ADDITION LOT 8, BLOCK 4	30.3060320	56	489	-
12	THE JONATHAN ASSOCIATION	LAKE GRACE VIEW 2ND ADDITION OUTLOT B	30.3060340	-	650	-
13	BRIAN JOHN CODY	LAKE GRACE VIEW 2ND ADDITION LOT 1, BLOCK 3	30.3060150	-	525	-
14	RICHARD M & ARLYS M EVANS	LAKE GRACE VIEW 2ND ADDITION LOT 2, BLOCK 3	30.3060160	-	1,777	-
15	KEVIN D & VICKIE L FROEMMING	LAKE GRACE VIEW 2ND ADDITION LOT 3, BLOCK 3	30.3060170	-	1,652	-
16	KATHI L DINICOLA	LAKE GRACE VIEW 2ND ADDITION LOT 4, BLOCK 3	30.3060180	-	400	-
17	BRADLEY R ALLEN	LAKE GRACE VIEW 2ND ADDITION LOT 5, BLOCK 3	30.3060190	-	403	-
18	AMC INC	LAKE GRACE VIEW 2ND ADDITION LOT 6, BLOCK 3	30.3060200	-	837	-
19	EDSEL G & LETICIA DAYRIT	LAKE GRACE VIEW 2ND ADDITION LOT 7, BLOCK 3	30.3060210	-	1,042	-
20	LOC NGUYEN	LAKE GRACE VIEW 2ND ADDITION LOT 8, BLOCK 3	30.3060220	_	1,632	865
20	KYLE D WILKINSON	LAKE GRACE VIEW 2ND ADDITION LOT 9, BLOCK 3	30.3060220		330	-
22	EAST LAKE TOWNSHOUSE ASSN	LAKE GRACE VIEW 2ND ADDITION OUTLOT E	30.3060370	-	625	572
23 24	EAST LAKE TOWNSHOUSE ASSN LAKEVIEW CLINIC BLDG CORP	NEIGHBORHOOD FOUR OUTLOT A R.L.S No. 58 Tract H	30.3750820 30.5230050	- 867	- 1,915	1,117
		JONATHAN SQUARE 2ND ADDITION			1,515	
25 26	CHASKA INVESTMENT LP AURORA INVESTMENT LLC	LOT 2, BLOCK 1 CHASKA COMMONS OUTLOT B	30.2830020 30.1220030	- 2,230	1,650 1,528	- 3,774
		CHASKA COMMONS THIRD		2,200		5,774
27	AURORA INVESTMENT LLC	ADDITION OUTLOT A CHASKA COMMONS THIRD	30.1170040	-	2,067	-
28	AURORA INVESTMENT LLC	ADDITION LOT 1, BLOCK 2 CORTINA WOODS 7TH ADDITION	30.1170030	363	6,083	1,122
29	TARGET CORPORATION T-1352 REALTY INCOME PROPERTIES 3	LOT 1, BLOCK 1 SUPER AMERICA ADDITION LOT 1,	30.1910010	-	7,559	-
30	LLC	BLOCK 1	30.6390010	1,876	11,221	-
31	RIDGEVIEW TWO TWELVE NORTH ADDITION LLC	212 MEDICAL CENTER SECOND ADDITION LOT 1, BLOCK 1	30.0410010	9,094	3,517	4,522
32	AURORA-CHASKA MEDICAL LLC	212 MEDICAL CENTER SECOND ADDITION LOT 2, BLOCK 1	30.0410020	678	1,260	-

-	Board of Comi t for Board Act		5	CAN CAN	RVER UNTY
Agenda Item:					
Timothy Geyen - Request for 3 High Ar	menity Lots				
Primary Originating Division/Dept: Pub	lic Services - Land Mgmt.	~	Meeting Dat	te: 6/6/2017	
Contact: Steve Just	Title: Dept. Manager		Item Type: Consent	~	
Amount of Time Requested: mi Presenter:	nutes Title:		Attachment	s: ●Yes ○No	
Strategic Initiative: Growth: Manage the challenges and opportur		development			V
BACKGROUND/JUSTIFICATION:					
for 3 high amenity lots on a 29.75 acre a plat with 2 residential building sites (a would need to be platted pursuant to t frontage off of Oxford Avenue; therefor Watertown Town Board also recommen ACTION REQUESTED: A motion to adopt Findings of Fact and	approx. 2.6 & 6.2 acres) and he County's Subdivision and re, a new road would not ne nded approval the request.	one eligible agricu Zoning Codes. Th ed to be construct	ultural parcel (2 ne sites would h ted as part of t	20+ acres). The pr nave direct public he development.	oposed lots road
FISCAL IMPACT: None		FUNDING	-		
If "Other", specify:		County Dolla	115 -		
FTE IMPACT: None		✓ Total			\$0.00
Related Financial/FTE Comments:		🔄 Insert ad	ditional funding	source	
Office use only: RBA 2017- 4741					

COUNTY OF CARVER PLANNING COMMISSION RESOLUTION

FILE #: PZ20170022

RESOLUTION #: 17-05

WHEREAS, the following application for a Conditional Use Permit has been submitted and accepted:

FILE #: PZ20170022 OWNER/APPLICANT: Timothy Geyen SITE ADDRESS: 1675 Oxford Ave Delano, MN 55328 PERMIT TYPE: Additional Density Option – High Amenity Lots PURSUANT TO: County Code, Section 152.078 LEGAL DESCRIPTION: See attached Exhibit "A" PARCEL #: 10-002-0300

WHEREAS, said application was duly considered at a public hearing held by the Carver County Planning Commission at its regular meeting of May 16, 2017; and,

WHEREAS, the Carver County Planning Commission finds as follows:

- Tim & Lois Geyen own a 29.75 acre parcel located in the Northwest Quarter (NW ¼) of Section 2, Watertown Township. The property is improved with a house/garage and accessory structure. Variance #PZ20170012 was issued on April 5, 2017 allowing for the applicants to pursue High Amenity Lots on a parcel under the minimum required 30 acre parcel size. The property has no remaining eligibilities and is located in the Agricultural Zoning District and the CCWMO – (Crow River watershed).
- 2. The applicant is requesting a Conditional Use Permit (CUP) to allow for the development of three (3) High Amenity Lots pursuant to Section 152.078 (C) of the Carver County Zoning Code.
- 3. The parcel from which the lots would be subdivided is considered a Lot of Record as verified by a variance (#V-7533) issued in 1987 confirming that the parcel has 1 Building Eligibility (now utilized by the existing house/garage). The applicants are interested in pursuing 2 additional Building Eligibilities (concept plan), pursuant to the Township's Policy, Option 3 High Amenity. The request would meet the intent of the 2030 Comprehensive Plan. The property has approximately 12 acres (including the existing building site) that may be eligible pursuant to 152.078 (C) which provides for a maximum of three residential building lots to be subdivided meeting the following criteria: *Land Considered wooded, wooded pasture and similar areas not in agricultural production with soils suitable for an SSTS (land that is not in production because of a state or federal program is considered production land)*. The proposed site would comply with the "4 per 40" limitation as there are currently only 2 houses in the ¹/₄ ¹/₄ Section allowing for 2 additional lots. The subject property is not enrolled in the Ag Preserve program.
- 4. The applicant is proposing three (3) high amenity lots that would each exceed the 2.5 acre minimum lot size and would use the entirety of the 29.75 acres. Lot sizes based on the site concept plan for the proposed amenity lots would be approximately 2.6 and 6.2 acres. A 20 acre agriculture lot would be created with approximately 14 acres of tillable land attached to the residential amenity as allowed for by the high amenity requirements.
- 5. GIS soil suitability maps indicate soils on the proposed property would be suitable for septic sites with few restrictions (i.e. suitable for septic system). Information from soil borings will be required to be completed and submitted during the preliminary platting process.

- 6. Each lot would meet the requirements for public road frontage, which is proposed off of Oxford Avenue. Each of the proposed lots would access off of the Township road creating a total of three separate accesses. Watertown Township would be reviewing the proposed access locations during the preliminary platting process.
- 7. The individual lot owner(s) will be required to comply with the Carver County Water Management Rules. Each lot would be subject to review and approval by Carver County Planning and Water Management Department pursuant to Chapter 153 of the Zoning Code. More specific details for each lot would need to be submitted to Carver County Planning and Water Management at the time of design for review and approval prior to the issuance of building permit(s) on individual lots.
- 8. The entire layout as proposed will be properly addressed and a wetland delineation conducted during the preliminary platting process.
- 9. The Watertown Town Board reviewed and recommended approval of the request at their May 1, 2017 Town Board meeting.

THEREFORE, BE IT RESOLVED, THAT The Carver County Planning Commission hereby recommends the issuance of Conditional Use Permit #PZ20170022 for an Additional Density Option – High Amenity Lots on the land described in Exhibit "A" of the permit application. The Planning Commission further recommends that the following conditions be attached to the permit:

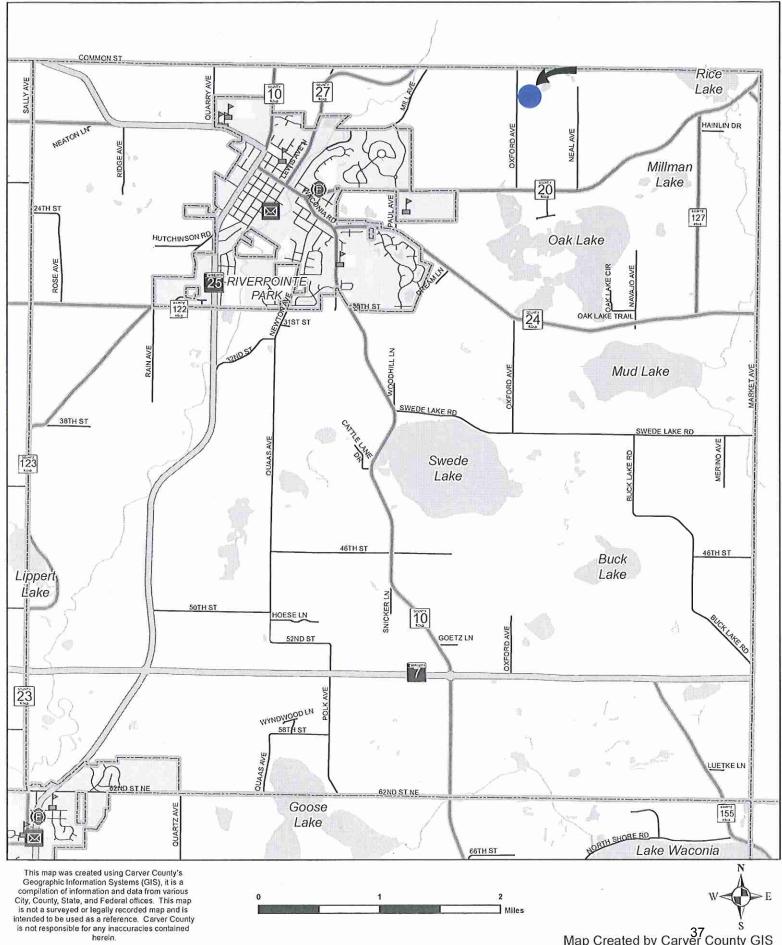
- 1. Three (3) high amenity lots are permitted. The property (two (2) residential lots and one (1) agricultural lot) shall be platted in accordance with M.S. Chapter 505, and the Carver County Zoning & Subdivision Codes.
- 2. The lots shall be laid out on the preliminary plat substantially as agreed upon by the Township, the County, and the Developer during the Conditional Use Permit process.
- 3. Each residential lot within the plat must show a designated building site as defined by the Zoning Code and Subdivision Code. Soil borings for the two sewer locations on each building site must be submitted with the application for preliminary plat. The building sites must be located so that all buildings and sewer systems can meet the County Code setback requirements.
- 4. As a part of the platting process the applicant will develop covenants to be filed with the plat and shall become a part of the permit. The covenants will address at least the following:
 - A. A covenant must clearly state the building eligibility status for each parcel in the development.
 - B. A covenant stating that the area is rural and that commercial agriculture and other rural land use activities will likely be occurring in the area. A notification must be provided regarding odors, dirt, dust, noises, long hours of operation and other factors associated with agriculture and feedlot activities. Complaints relating to these activities shall be considered unwarranted so long as such activities are being conducted in accordance with existing standards.
 - C. If the home sites include any environmentally sensitive land then restrictions must be placed in the covenants addressing: clear cutting of land, vegetation removal, plus the development and implementation of an erosion control plan to control erosion during and after building construction.
 - D. A covenant must be added requiring that the alternative sewer site must be preserved for a future sewer site. No buildings can be erected on the alternative site and no trees can be planted on the site. Heavy equipment must be kept off the site. If the lot owner must build on the site, he will have to submit percolation tests and soil borings for another site before any building permit will be issued.
 - E. A covenant must be added stating all conditional use permit activities shall be prohibited on any residential lot and agricultural parcels and/or lots shall be subject to the "A" District regulations.

- F. A covenant must state the keeping of animals, with the exception of dogs, cats and similar animals kept as household pets, is prohibited on any residential lot.
- 5. All septic locations and borings are subject to review in the field by the Environmental Services Department SSTS staff prior to the approval of the Preliminary Plat.
- 6. The property must be analyzed by a professional wetland delineator to determine where wetlands exist. The boundaries of the identified wetlands must be included on the preliminary plat so appropriate drainage easements may be determined. If necessary, a wetland exemption request or mitigation plan and application shall be submitted with the preliminary plat application.
- 7. Each lot is subject to review and approval by Carver County Planning and Water Management Department pursuant to Chapter 153 of the Zoning Code. Specific details for each lot must be submitted to the Planning and Water Department for approval prior to issuance of building permit(s) on individual lots.

ADOPTED by the Carver County Planning Commission this 16th day of May, 2017.

Jim Burns Planning Commission Chair

WATERTOWN TOWNSHIP



Map Created by Carver County GIS



Agenda Item:						
Right of Way Services with Henning Prof	essional Services, Inc. fo	or TH 41 Expansion Pr	roject - Jonathar	n Area Phase		
Primary Originating Division/Dept: Public	Works - Program Delivery	V	Meeting Date:	6/6/2017		
Contact: Patrick Lambert	Title: Right of Way A	Agent	Item Type: Consent	~		
Amount of Time Requested: minu	ites		Attachments:	OYes ⊙No		
Presenter:	senter: Title:					
Strategic Initiative:						
Growth: Manage the challenges and opportunit	ies resulting from growth an	d development			\checkmark	
to a 1/4 mile north of County Highway 14 is needed for the highway corridor, drain areas acquired within the desired project steps necessary to acquire the needed ea and amount of the easement areas, notif ordering appraisals and reviews to deterr monetary setllements for the easement a Services is a Right-of-Way services compa needed for construction in 2018. With th County Right-of-Way Agent in completing ACTION REQUESTED: Approve a Professional Services Agreeme services for the TH 41 Expansion Project -	age and utility facilities and statutory schedule, sements. These steps in ying property owners of nine the value of the ne areas and assist in emine any that has the expertis is contract, Henning Pro- g all necessary steps out	and noise walls. In or , it is necessary to eng nclude working with th the easement acquis eded easement, nego ent domain proceeding se necessary to comple ofessional Services wil lined abovefor the TH sional Services, Inc for	der to have the gage a consultant he engineers in o itions on their re- tiating with prop gs, if necessary. ete these tasks w I be engaged in a 41 Expansion Pr \$75,000.00 for	necessary easeme t to assist in all of t determining the ty espective propertie perty owners to ob Henning Profession within the time fran assisting the Carve roject.	nt the pes es, otain onal me r	
FISCAL IMPACT: Included in current bud If "Other", specify:	get 🔽	FUNDING County Dollars	s =			
		CSAH Reg. Cor	nst.	\$5,500	.00	
FTE IMPACT: None		MnDOT TED F	unding	\$54,600	.00	
		City of Chaska		\$14,900	.00	
		Total		\$75,000	.00	
		🔄 Insert addi	tional funding so			
Related Financial/FTE Comments:			J			
The cost splits are estimated based on the	e anticipated joint powe	ers agreement with the	e City of Chaska,	which will be com	pleted	
in July 2017.						
Office use only:						

	y Board of Com est for Board Ac		;	CAR	VER NTY
Agenda Item:	. Diakt of Woy Diat No. 20 fr	a the Highway 41 Fr	monsion Duoise	t lanathan Avaa	Dhasa
Resolution to approve Carver Count	y Right of Way Plat No. 26 IC	or the Highway 41 EX	cpansion Projec	t - Jonathan Area	a Phase
Primary Originating Division/Dept: P	ublic Works - Program Delivery	V	Meeting Date	: 6/6/2017	
Contact: Brian E. Praske	Title: County Survey	or	Item Type: Consent	~	
Amount of Time Requested:	minutes Title:		Attachments:	●Yes ○No	
Strategic Initiative:			-		
Growth: Manage the challenges and oppor	tunities resulting from growth and	d development			\checkmark
The 2018 construction season includ 212 and a point approximately 2000 as well as state and federal regulatio Bolton & Menk Inc. has prepared a ri simplify the land acquisition process. ACTION REQUESTED: Adopt a resolution to approve Carver	feet north of County Highwa ns, additional right of way ac ght of way plat, on behalf of County Right of Way Plat No	y 14 (Pioneer Trail). quisition is necessar Carver County, as pa	In order to mee y.	et the needs of the	e project
FISCAL IMPACT: Included in current	budget 🔽	FUNDING			
If "Other", specify:		County Dollar	rs =		-
FTE IMPACT: None		✓ Total			\$0.00
			itional funding s		
Related Financial/FTE Comments:					
Office use only: RBA 2017- 4758					

BOARD OF COUNTY COMMISSIONERS CARVER COUNTY, MINNESOTA

Date:	
Motion	by Commissioner:

Resolution No: ______ Seconded by Commissioner: _____

Carver County Right of Way Plat No. 26

WHEREAS, Carver County is part of the improvement of State Highway No. 41 between Trunk Highway 212 and a point approximately 2000 feet north of Pioneer Trail.

WHEREAS, The County Surveyor has approved Carver County Right of Way Plat No. 26 prepared by Bolton & Menk Inc. to simplify the writing of legal descriptions and to identify to the public the County's interest in the highway right of way.

NOW, THEREFORE BE IT RESOLVED, that the Carver County Board of Commissioners approves Carver County Right of Way Plat No. 26.

YES	ABSENT	NO

STATE OF MINNESOTA COUNTY OF CARVER

I, Dave Hemze, duly appointed and qualified County Administrator of the County of Carver, State of Minnesota, do hereby certify that I have compared the foregoing copy of this resolution with the original minutes of the proceedings of the Board of County Commissioners, Carver County, Minnesota, at its session held on the 6th day of June 2017, now on file in the Administration office, and have found the same to be a true and correct copy thereof.

Dated this 6th day of June, 2017.

Dave Hemze



Agenda Item:					
Application for Schram Winery LLC dba	a Schram Vineyards t	o add Sunday On Sal	le Liquor to thei	r current On Sale	Liquor Licens
e					
Primary Originating Division/Dept: Prop	perty & Financial Service	es - Property Taxation	✓ Meeting	Date: 6/6/2017	
			-		
Contact: Teri Spencer	Title: Settleme	nt Tech	Item Typ		
			Consent	~	
Amount of Time Requested: mi	nutes		Attachme	ents: 🔿Yes 🔍	10
Presenter:	Title:			0 0	
Strategic Initiative:					
Connections: Develop strong public partnersh	ips and connect people t	to services and informati	on		\checkmark
BACKGROUND/JUSTIFICATION:					
Aaron Schram, President of Schram Wir	nery LLC dba Schram	Vineyards has applie	d to add Sunday	On Sale Liquor to	their current
On Sale Liquor License. They have insta	Illed food service per	State requirements	for the Sunday (On Sale Liquor. Th	iey are
located at 8785 Airport Rd, Waconia. T	here are no delinque	nt taxes owing on th	e parcel.		
ACTION REQUESTED:					
Motion to approve the application to a	dd Sunday On Sale Lio	quor to their current	On Sale Liquor I	icense for Schram	n Winery LLC
dba Scharm Vineyards pending all requi	red approvals.				
FISCAL IMPACT: None	\checkmark	FUNDING	G		
If "Other", specify:		County [Dollars =		
FTE IMPACT: None		✓ Total			\$0.00
		🗔 Inser	t additional fund	ling source	
Related Financial/FTE Comments:		_		5	
License Fee: Sunday On Sale \$200.00					
Office use only:					
RBA 2017-4765					

Carver County Board of Commissioners



Request for E	Board Action				
Agenda Item:					
Amendment to Accept Larger MPCA Grant for Org	anic Composting Resea	arch			
Primary Originating Division/Dept: Public Service	s - Environ. Svc.	~	Meeting Date:	6/6/2017	
Contact: Greg Boe Title:	Env Services Manager		Item Type: Consent	~	
Amount of Time Requested: minutes Presenter: Title:			Attachments:	⊖ _{Yes} ● _{No}	
Strategic Initiative:					
Connections: Develop strong public partnerships and con	nect people to services and	dinformation		~	
BACKGROUND/JUSTIFICATION:					
In 2016, the Minnesota Pollution Control Agency (activities at the Minnesota Landscape Arboretum. 4043 through a Joint Powers Agreement (JPA) betw composting organic wastes, including discarded f Source Separated Organics Demonstration Project Arboretum, a private compost site operator (Speci organic waste composting capacity in Minnesota valuable information that could allow the creatio operates under a Demonstration Project Permit is doing this type of research.	That grant was origin een Carver County and ood waste and soiled p t, this is a cooperative alized Environmental T is limited by strict Stat n of less expensive org	ally approved the MPCA. It paper packagin partnership an echnologies	by the County I was the fourth ng, along with mong the Minn - SET), and Carv research is des mpost sites in t	Board via RBA 2016- grant award related to yard waste. Known as the esota Landscape ver County. Currently, signed to provide the future. This site	
The work plan in the 2016 JPA called for the Carve The MPCA and the US Environmental Protection Ag engineer to gather those water samples in order to the addition of an outside engineer will create add expenses, along with minimal costs associated wi amendment proposed with this request for Board now runs through June of 2019.	ency (EPA) have since o o remove any doubt as ditional project costs, t ith desired site improve	determined that to the impartion the MPCA has ements. Those	at they should ality and quali agreed to pay t increased cos	contract with an outside ty of the results. Since those additional ts are covered in the JPA	
The findings from this project will asssist Carver County and other Metro Counties in meeting Solid Waste Master Plan goals related to promoting organic waste composting as a landfill alternative. Other counties and states across the US could also benefit from the findings generated by this project. The Minnesota Landscape Arboretum strongly supports this Demonstration Project, which has received local and national awards over the past several years. ACTION REQUESTED: Motion to approve the MPCA Joint Powers Agreement, as amended, pending completion of the County's contract review					
process.	ent, us umenueu, penu	ing completion	r or the county	SCONTACTOVIEW	
FISCAL IMPACT: Budget amendment request form	✓ F	UNDING			
If "Other", specify:		ounty Dollars	=	\$0.00	
		MPCA grant		\$114,010.00	
FTE IMPACT: None	— т	otal		\$114.010.00	

Related Financial/FTE Comments:

All additional costs associated with the terms contained in the amended JPA and work plan will be paid by the MPCA. With this amendment to the JPA, the total MPCA grant to the County will rise by \$49,010, from \$65,000 to \$114,010, and the term will be extended from June 30, 2017 to June 30, 2019. A budget amendment is being requested to add the additional revenue and an expenditure budget for the additional grant funds to be received from the MPCA.

Office use only:

\$114,010.00

Insert additional funding source

Budget Amendment Request Form



To be filled out AFTER RBA submittal

Agenda Item:	Amendme	ent to Accept Larger M	PCA Grant for O	rganic Composting Re	esear	<u>ch</u>	
Department:					Meet Fund:	ing Date: 6/6/2017	7
Requested By:	Greg Boe	2				01 - General 02 - Reserve 03 - Public Works 11 - CSS 15 - CCRRA 30 - Building CIP 32 - Road/Bridge C 34 - Parks & Trails 35 - Debt Service	IP
		DEBIT				CREDIT	
Descripti Accour		Acct #	Amount	Description of Accounts		Acct #	Amount
Professional Se	ervices	01-123-130-1549-6260	\$49,010.00	State Grant Revenue		01-123-130-1549	\$49,010.00
TOTAL			\$49,010.00	TOTAL			\$49,010.00
Reason for Rec							

Reason for Request:

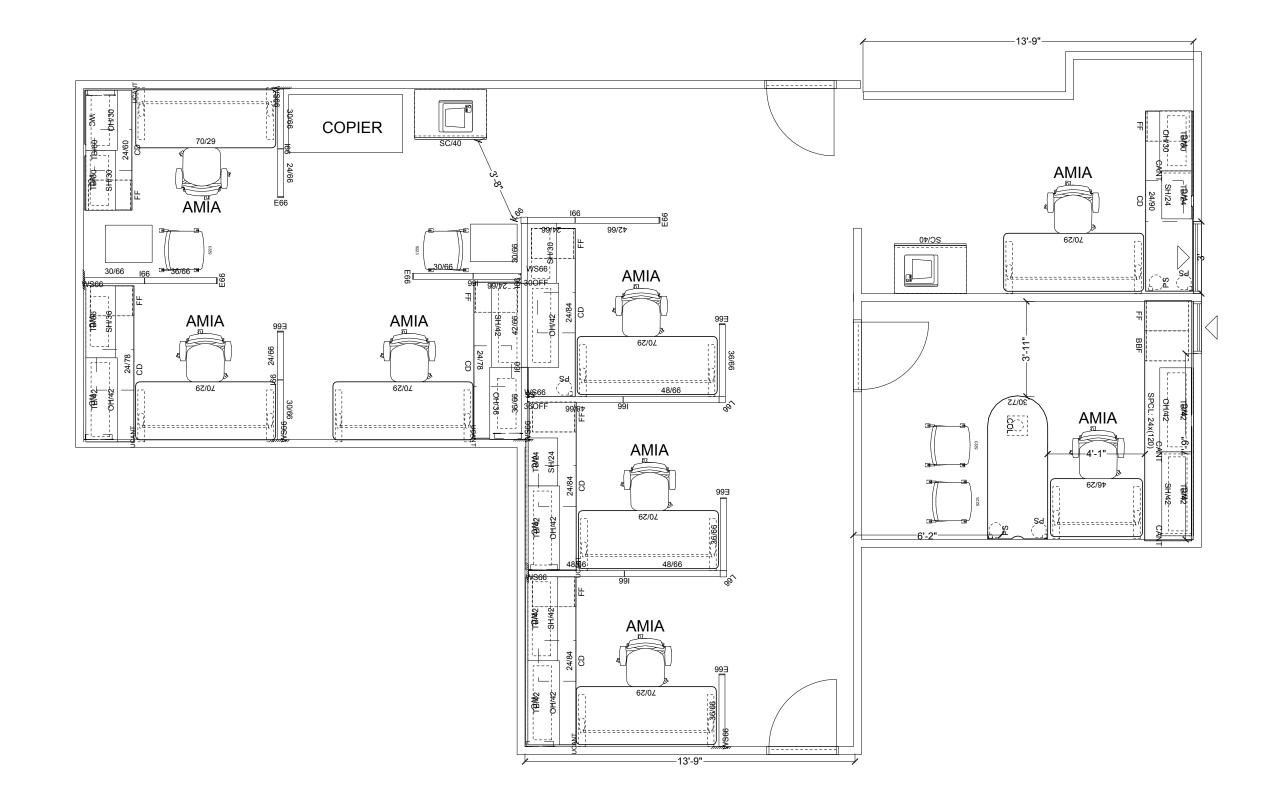
To add revenue and expenditure budget for grant funds to be received from the Minnesota Pollution Control Agency for further research at the demonstration composting site.



Agen	da It	em:
------	-------	-----

Primary Originating Division/Dept: Public Works - Program Delivery	Meeting Date: 6/6/2017 Item Type:				
	lltem Type [.]				
Contact: Darin Mielke Title: Assistant Public Works Directo	<u>Consent</u>				
Amount of Time Requested: minutes	Attachments: OYes ONc	,			
Presenter: Title:					
Strategic Initiative: <u>Growth: Manage the challenges and opportunities resulting from growth and development</u>					
BACKGROUND/JUSTIFICATION:					
The joint corridor study with MnDOT has a primary purpose of providing for short-, mid- and long-term transportation improvements along CSAH 61 and TH 41. The project will include reviewing: traffic and transit needs, access management, frontage and/or backage road needs, safety, connectivity to other major roadways in the area, trail and pedestrian connections, stormwater requirements, and a review of environmental documentation needs. As part of the project process, recommendations for the following will be developed: future long-range corridor vision; future corridor concepts that include roadway geometrics, access locations, trails, intersection traffic control and frontage/backage road locations; and concepts for stormwater management. This amendment changes the scope and budget for this study to accommodate unforeseen work that was needed in order to gain consensus and municipal consent for the concept plans and for the CSAH 61 final design plans for the West Chaska Creek area by Firemans Park. Additional work was needed to detail out the future traffic modeling and layout concepts, in order to make context sensitive decisions that are compatible with each subarea of the study. For this additional effort, the City of Chaska has agreed to contribute \$100,000 and MnDOT has agreed to contribute \$65,000 towards the study portion of the project. The additional scope and budget for the CSAH 61 final design is anticipated to be fully funded by MnDOT Turnback funding, while the City of Chaska will cover their local share that isn't covered by the Turnback funds.					
ACTION REQUESTED:					
Motion to approve Amendment 3 with BOLTON AND MENK INC. for \$410,706 fo finalization of the contract review process.	r CSAH 61/TH41 Corridor Study, pend	ding			
FISCAL IMPACT: Included in current budget FUNDING	3				
If "Other", specify: County E	ollars = \$79,2	272.00			
MnDOT	Turnback Fund \$167,5	553.00			
FTE IMPACT: None MnDOT	\$63,8	881.00			
City of C	haska \$100,0	000.00			
Total	\$410,7	706.00			
Related Financial/FTE Comments:					
Carver County and MnDOT are amending their JPA to include an increase of up to The City of Chaska has been invoiced for the \$100,000 contribution. A portion of be paid by the City of Chaska, but the amount is still being determined with the f	the MnDOT Turnback Funding may				

	y Board of Con est for Board Ac				
Agenda Item: Work Stations for Social Service Ann	ex				
Primary Originating Division/Dept: H	ealth & Human Services	V	Meeting Dat	e: 6/6/2017	
Contact: Rod Franks	Title: HHS Director		Consent	\checkmark	
Amount of Time Requested:	ninutes Title:		Attachments	s: •Yes ONo	
Strategic Initiative:			•		
Culture: Provide organizational culture fost	ering accountability to achieve g	oals & sustain public trus	t/confidence in (County government	\checkmark
BACKGROUND/JUSTIFICATION: Construction of the new workstation: discussed with the Board at the 4/25, constructed. Existing inventory piece ACTION REQUESTED:	/2017 Worksession. This co s will be utilized where poss	ntract is for the office ible to reduce overall	furniture for t costs.	the workstations to be	
Motion to approve contract with GO	for office furniture to equi	p the Social Services A	Annex in the a	mount of \$30,785.42	
FISCAL IMPACT: Included in current	budget 🗸	FUNDING			
If "Other", specify:		County Dollar	s =	\$30,785.4	2
FTE IMPACT: None		🚩 Total		\$30,785.4	2
Related Financial/FTE Comments:		🔄 Insert addi	tional funding	source	
One time funds from the SW Metro	Coop recievable will be used	I to fund this project.	No additional	levy dollars are require	ed.
Office use only:					





CARVER COUNTY

SOCIAL SERVICES ANNEX PF#: 7574

Copyright 2013 The Furniture Design and Material is the property of General Office Products and cannot be used or reproduced without expressed written approval of General Office Products.

Scale: 1/4" = 1'

DATE:3/29/17	
SCALE:1/4"=1'	
DRAWN BY:KMH	
x:\Carver County\Public Health\CET\ABF drawin	g
pricing.cmdrw 46	
 40	

Carver County Board of Commis Request for Board Action			CARVER
Agenda Item: Approval of the 2017-2018 Teamsters Sheriff's Office Detention Serge	ants Collective	Bargaining Agr	reement
Primary Originating Division/Dept: Employee Relations Contact: Kerie Anderka Title: Employee Relations	V Director	Meeting Date: Item Type: Consent	6/6/2017
Amount of Time Requested: minutes Presenter: Title: Strategic Initiative: Culture: Provide organizational culture fostering accountability to achieve goals & su	ıstain public trust,	Attachments: /confidence in Co	○Yes ●No unty government
 bargaining agreement (CBA) and the membership has ratified the 2017 - Highlights and the major changes in terms and conditions are: Implement new 2017 salary ranges based on class and comp sture GA 2017: 2% for solid performer and higher, effective first full pp PFP 2017: 0%, 1%, 2%, 3% effective first full pay period in March No employees in this bargaining unit were slated to receive a marethodology. For class and comp implementation, employees w classification will receive a one-time base rate adjustment equivarin March 2017. Employees who have completed less than ten ye base rate adjustment equivalent to \$500 annual, effective the fir Implement salary ranges as established by County Board effective GA 2018: 2% for solid performer and higher, effective first full p PFP 2018: 0%, 1%, 2%, 3% effective first full pay period in March sum split implemented in 2018 Insurance 2017: Incorporate MOA maintaining County contribut Insurance 2018: Maintain same County contributions as in 2017 Provide 2 days paid funeral leave, consistent with other contract 	dy ay period in Ma inket adjustmer ho have compl alent to \$1000 a ars of service in st full pay period e January 1, 20 ay period in Jar — with pay-for ions same as in	nt related to the eted ten years annual, effectiv n the classificati od in March 202 18 nuary r-performance o	of service or more in the ve the first full pay period ion will receive a one-time 17.
ACTION REQUESTED: Motion to approve the Teamsters Detention Sergeants 2017 – 2018 Co		ning Agreement	t.
If "Other", specify:	FUNDING County Dollars Total	5 =	\$22,900.00 \$22,900.00
Related Financial/FTE Comments:	Insert addit	tional funding s	



Agenda Item:	
Approval of the LELS Local 289 Licensed Sergeants Unit Collective B	argaining Agreement
Primary Originating Division/Dept: Employee Relations	Meeting Date: 6/6/2017
Contact: Kerie Anderka Title: Employee Relation	Item Type: Consent
Amount of Time Requested: minutes	Attachments: OYes ONo
Presenter: Title:	
Strategic Initiative:	
Culture: Provide organizational culture fostering accountability to achieve goals	& sustain public trust/confidence in County government
BACKGROUND/JUSTIFICATION:	
The LELS Licensed Sergeants Bargaining Unit and the County have co	mpleted negotiations for the successor collective
bargaining agreement (CBA) and the membership has ratified the 20	17 – 2018 CBA.
 Highlights and the major changes in terms and conditions are: Two year agreement Implement new 2017 salary range based on class and comp si GA 2017: 2% for solid performer and higher, effective first fu PFP 2017: 0%, 1%, 2%, 3% effective first full pay period in Maif exceeding range, similar to 2016 No employees in this bargaining unit were slated to receive a methodology. For class and comp implementation, employee classification will receive a one-time base rate adjustment eq in March 2017. Employees who have completed less than ten base rate adjustment equivalent to \$500 annual, effective the Implement salary ranges as established by County Board effective first full pay period in January PED 2018: 0% 1% 2% 2% effective first full pay period in January 	Il pay period in March rch – all PFP payments on base within range, and lump sum market adjustment related to the class and comp study s who have completed ten years of service or more in the uivalent to \$1000 annual, effective the first full pay period years of service in the classification will receive a one-time e first full pay period in March 2017. ctive first full pay period in January 2018
 PFP 2018: 0%, 1%, 2%, 3% effective first full pay period in Ma Insurance 2017: Incorporate MOA maintaining County contri 	
 Insurance 2017: Incorporate MOA maintaining county contri- Insurance 2018: Maintain same County contributions as in 20 	
 Increase uniform allowance from \$745 to \$775 	
ACTION REQUESTED:	
Motion to approve the LELS Licensed Sergeants 2017 – 2018 Collectiv	e Bargaining Agreement.
FISCAL IMPACT: Included in current budget	FUNDING
If "Other", specify:	County Dollars = \$54,300.00
	_
FTE IMPACT: None	Total \$54,300.00
	Insert additional funding source
Related Financial/FTE Comments:	
Office use only:	

	nty Board of Com lest for Board Ac		S		/ER NTY
Agenda Item: Abatements/Additions					
Primary Originating Division/Dept:			Meeting Dat	e: 6/6/2017	
Contact: Teri Spencer	Title: Settlement Te	ch	Consent	\checkmark	
Amount of Time Requested:	minutes Title:		Attachment	s: ●Yes ○No	
Strategic Initiative:					
Finances: Improve the County's financial	health and economic profile				\checkmark
BACKGROUND/JUSTIFICATION:					
Abatements requested by taxpayer	rs. See attached list.				
ACTION REQUESTED:					
Motion to approve.					
FISCAL IMPACT: Other	~	FUNDING			
If "Other", specify: Not Budgete	d	County Doll	ars =	(\$2,20	1.00)
		Other		(\$5,32	1.00)
FTE IMPACT: None		🔽 Total		(\$7,52	2.00)
Related Financial/FTE Comments:		🔄 Insert ad	lditional funding	source	
Office use only:					



Property & Financial Services Government Center - Administration Building 600 East 4th Street Chaska, MN 55318-2102

Laurie Davies, Taxpayer Services Manager Phone: (952) 361-1907 Email: ldavies@co.carver.mn.us

Angela Johnson, Carver County Assessor Phone: (952) 361-1961 Email: ajohnson@co.carver.mn.us

Abatements presented to the Carver County Board of Commissioners June 6, 2017

Abatement approval is recommended by the Carver County Assessor & Taxpayer Services Manager on the following properties for the reasons listed.

Payable Year	Parcel Number	Name	Reason for Abatement		iginal Tax Amount		justed Tax Amount	tal Amount of Tax djustment	Reduction in Penalties and/or Interest Paid		otal Amount Adjustment		County Dollars Abated
2017	30.9510336	Joann Chase	Homestead	\$	938.00	\$	638.00	\$ (300.00)	\$ -	\$	(300.00)	\$	(104.90)
2017	30.9510069	Unoccupied Pad - Home Destroyed	Exempt	\$	30.00	\$	-	\$ (30.00)	\$-	\$	(30.00)	\$	(8.98)
2017	30.9510113	Unoccupied Pad - Home Destroyed	Exempt	\$	34.00	\$	-	\$ (34.00)	\$ -	\$	(34.00)	\$	(10.11)
2015	58.9510008	Al Thoma	Exempt	\$	46.00	\$	-	\$ (46.00)	\$ -	\$	(46.00)	\$	(6.02)
2016	58.9510008	Al Thoma	Exempt	\$	48.00	\$	-	\$ (48.00)	\$ -	\$	(48.00)	\$	(6.51)
2017	58.9510008	Al Thoma	Exempt	\$	48.00	\$	-	\$ (48.00)	\$-	\$	(48.00)	\$	(5.57)
2015	30.9510202	Unoccupied Pad - Home Destroyed	Exempt	\$	30.00	\$	-	\$ (30.00)	\$-	\$	(30.00)	Ş	(9.14)
2017	25.1560420	Karen Villwock	Homestead	\$	5,340.00	\$	5,332.00	\$ (8.00)	\$ -	\$	(8.00)	\$	(2.59)
2017	75.5770110	Mary Dircks	Homestead	\$	5,118.00	\$	5,062.00	\$ (56.00)	\$-	\$	(56.00)	\$	(17.26)
2017	45.0330200	Sandra Noeldner	Homestead	\$	2,214.00	\$	1,686.00	\$ (528.00)	\$ -	\$	(528.00)	Ş	(106.15)
2017	06.0331100	David & Eleece Pink	Homestead	\$	1,992.00	\$	1,808.00	\$ (184.00)	\$-	\$	(184.00)	Ş	(78.34)
2017	65.3010630	Reece Buesgens & Jennifer Leone	Homestead	\$	3,726.00	\$	3,622.00	\$ (104.00)	\$-	\$	(104.00)	\$	(37.59)
2017	10.0082200	David Marben	Relative Homestead	\$	5,450.00	\$	4,326.00	\$ (1,124.00)	\$-	\$	(1,124.00)	\$	(424.98)
2017	25.1560520	Daryl & Cheryll Jarosch	Homestead	\$	2,520.00	\$	2,306.00	\$ (214.00)	\$-	\$	(214.00)	\$	(78.23)
2017	30.2430071	Lowell & Mary Bye	Valuation Correction	\$	3,484.00	\$	2,570.00	\$ (914.00)	\$ -	\$	(914.00)	\$	(268.41)
2017	07.0060900	David & Carla Brockpahler and Paul J. Radde Irrev Trust	Homestead	Ş	3,332.00	ş	2,776.00	\$ (556.00)	\$-	Ş	(556.00)	\$	(237.01)
2017	07.0060910	David & Carla Brockpahler and Paul J. Radde Irrev Trust	Homestead	\$	198.00	Ş	166.00	\$ (32.00)	\$ -	Ş	(32.00)	\$	(12.91)
2017	65.0143310	Kevin & Kim Heenie	Classification Change	\$	14,112.00	\$	12,688.00	\$ (1,424.00)	\$ -	\$	(1,424.00)	\$	(239.89)
2017	65.0143510	Kevin & Kim Heenie	Classification Change	\$	144.00	Ş	98.00	\$ (46.00)	\$-	Ş	(46.00)	\$	(9.06)
2017	65.0144200	Kevin & Kim Heenie	Classification Change	\$	532.00	\$	388.00	\$ (144.00)	\$	Ş	(144.00)	\$	(36.54)
2017	65.0144300	Kevin & Kim Heenie	Classification Change	\$	144.00	\$	98.00	\$ (46.00)	\$	\$	(46.00)	\$	(9.06)
2017	85.0501030	Philip Maiers Jr. & Melinda Maiers	Homestead	\$	2,248.00	\$	1,880.00	\$ (368.00)	\$ -	\$	(368.00)	\$	(96.54)
2017	30.0321900	Randy Walter	Homestead	\$	3,200.00	\$	3,024.00	\$ (176.00)	\$ -	\$	(176.00)	\$	(61.25)
2017	30.6712007	Brent Larson	Homestead	\$	2,142.00	\$	1,886.00	\$ (256.00)	\$ -	\$	(256.00)	\$	(90.36)
2017	40.4410190	Lance & Brighid Winkelman	Homestead	\$	2,576.00	\$	2,294.00	\$ (282.00)	\$ -	\$	(282.00)	\$	(83.78)
2017	40.4400070	Joel & Sara Svenby	Homestead	\$	3,758.00	\$	3,580.00	\$ (178.00)	\$ -	\$	(178.00)	\$	(52.94)
2017	25.3410200	Victor Ramos	Homestead	\$	8,772.00	\$	8,772.00	\$ -	\$	Ş	-	\$	-
2017	75.2740550	Jorge Ibarra	Homestead	\$	1,818.00	\$	1,492.00	\$ (326.00)	\$ -	Ş	(326.00)	\$	(99.48)
2017	65.2760160	City of Victoria	Exempt - Drainage Property	\$	10.00	Ş	-	\$ (10.00)	\$-	\$	(10.00)	\$	(3.70)
2017	65.2760170	City of Victoria	Exempt - Drainage Property	ş	10.00	Ş	-	\$ (10.00)	\$ -	ş	(10.00)	\$	(3.70)
			TOTALS	\$ 7	74,014.00	\$ (66,492.00	\$ (7,522.00)	\$-	\$	(7,522.00)	\$	(2,201.00)



Agenda Item: Withdrawal from the Solid Waste Manag	gement Coordinating Boar	d								
Primary Originating Division/Dept: Public S	Services - Environ Syc	M	Meeting Date: 6/6/2017							
rinnary Originating Division/Dept. <u>Public 5</u>	Services - Liiviion. Svc.									
Contact: Greg Boe	arvicos Man	tem Type: Regular Session								
Amount of Time Requested: 5 minut	tes		Attachments:							
Presenter: Greg Boe	Title: Environmental Ser	vices Manager								
Strategic Initiative: <u>Communities: Create and maintain safe, healthy,</u>	Strategic Initiative: Communities: Create and maintain safe, healthy, and livable communities									
BACKGROUND/JUSTIFICATION:										
The Solid Waste Management Coordinatin (JPA) between the seven metro counties. considering withdrawal at the end of 201 The SWMCR is undergoing a transition as	The number of member of , when the current JPA wi	ounties is currently c ill expire.	down to six, and several others are							
The SWMCB is undergoing a transition, as the current consultant plans not to renew its contract. SWMCB transition planning studies indicate a wide range of opinions on the effectiveness of SWMCB programs. These studies, along with member county decisions, will lead to changes within the organization, which could vary from small-scale adjustments in programs all the way to the complete elimination of the Coordinating Board as an entity. These impending changes could greatly affect the yearly membership fee obligation for each county that remains a member of the organization.										
The Carver County staff believes that Carv focused, efficient, and cost-effective. The Coordinating Board. The membership fee provide savings of the same amount.	erefore, the staff has recon	nmended withdrawa	al from the Solid Waste Management							
In a Board work session on May 23, 2017, Under the proposed SWMCB process, the June 28, 2017. The withdrawal would tak	e County would notify the S	SWMCB of its intention								
ACTION REQUESTED:										
Motion to approve the proposed resolution effective December 31, 2017.	on to withdraw from the S	olid Waste Managem	nent Coordinating Board,							
FISCAL IMPACT: Other If "Other", specify:		FUNDING								
Savings of membership fees.		County Dollars =								
FTE IMPACT: None		Total	\$0.00							
Related Financial/FTE Comments:										
Carver County would recognize an initial s SWMCB.	savings of approximately \$	60,000 to \$70,000 pe	er year by withdrawing from the							
Office use only:										

BOARD OF COUNTY COMMISSIONERS CARVER COUNTY, MINNESOTA

DATE: June 6, 2017 MOTION BY COMMISSIONER: RESOLUTION NO. __-17 SECONDED BY COMMISSIONER:

A Resolution Calling for the Withdrawal of Carver County from the Solid Waste Management Coordinating Board (SWMCB)

WHEREAS in 1992, Carver County joined with the other six metropolitan counties to form the Solid Waste Management Coordinating Board through a Joint Powers Agreement, in an effort to manage solid waste more effectively; and

WHEREAS Carver County has remained a good and faithful member of this organization for the past 25 years; and

WHEREAS Carver County has paid over \$800,000 in membership dues to SWMCB during those 25 years; and

WHEREAS our relationship with SWMCB has changed over time, with many of its functions now being performed by the State of Minnesota, other organizations, and the counties themselves; and

WHEREAS Carver County collaborates and partners with neighboring counties and other entities to provide high levels of service and convenience for our residents; and

WHEREAS the Carver County Board of Commissioners has determined that Carver County can offer efficient and more cost-effective services to our residents by terminating its membership in the Solid Waste Management Coordinating Board.

THEREFORE, BE IT RESOLVED, THAT the Carver County Board of Commissioners hereby instructs the County staff to take all steps necessary to withdraw from the Solid Waste Management Coordinating Board, effective December 31, 2017.

YES	ABSENT	NO

STATE OF MINNESOTA COUNTY OF CARVER

I, David Hemze, duly appointed and qualified County Administrator of the County of Carver, State of Minnesota, do hereby certify that I have compared the foregoing copy of this resolution with the original minutes of the proceedings of the Board of County Commissioners, Carver County, Minnesota, at its session held on the 6th day of June, 2017, now on file in the Administration office, and have found the same to be a true and correct copy thereof.

Dated this 6th day of June, 2017.

David Hemze, County Administrator



Agenda Item:					
City of New Germany, Request to Install	an Electronic Message	Board			
Primary Originating Division/Dept: Public	Works - Parks	V	Meeting Date:	6/6/2017	
Contact: Martin Walsh	Title:		Item Type: Ditch/Rail Autl	nority 🔽	
Amount of Time Requested: 5 minu Presenter:	tes Title:		Attachments:	●Yes ○No	
Strategic Initiative:					
Connections: Develop strong public partnership	s and connect people to se	rvices and information			\checkmark
BACKGROUND/JUSTIFICATION:					
The City of New Germany is requesting a and County Road 33 on CCRRA property. Staff has reviewed the requested location be installed without obstructing the view 30 and County Road 33 has been provide with 190' of an electric utility line. Sign di just under 9' including mounting work to Prior to installation, staff is requesting the sign location. An administrative fee of \$10 ACTION REQUESTED: It is requested that the Board approve a p board sign and authorize the Board Chair	n for the sign installatio to other traffic signage d noting the planned co mensions are 8' ½" x by attach the sign to its fo at the City of New Gern 20 applies for the perm permit with the City of 1	n for conflict with othe A diagram with the second enter of the sign location 5' ¾ " mounted on a p undation. nany contact the Parks it preparation.	er traffic signage etback from cen on. Additionally, pedestal of 3.5'. Director and Tra	in the area. The ter lines of Coun the sign will be Overall height of affic Engineer to	sign can aty Road serviced f sign is verify
FISCAL IMPACT: None	\checkmark	FUNDING			
If "Other", specify:		County Dollars	s =	Ş	\$0.00
5 , 5,					
FTE IMPACT: None		Total			\$0.00
			tional funding co		90.00
Related Financial/FTE Comments:			tional funding so	uice	
Office use only:					
RBA 2017- 4757					

Carver County Property Information

What property are you looking for?

p Them	
Basema	ne

	nformatior
Velcome	roperty I
_	۵.

Print Measure | Feet

.

391.9 Feet

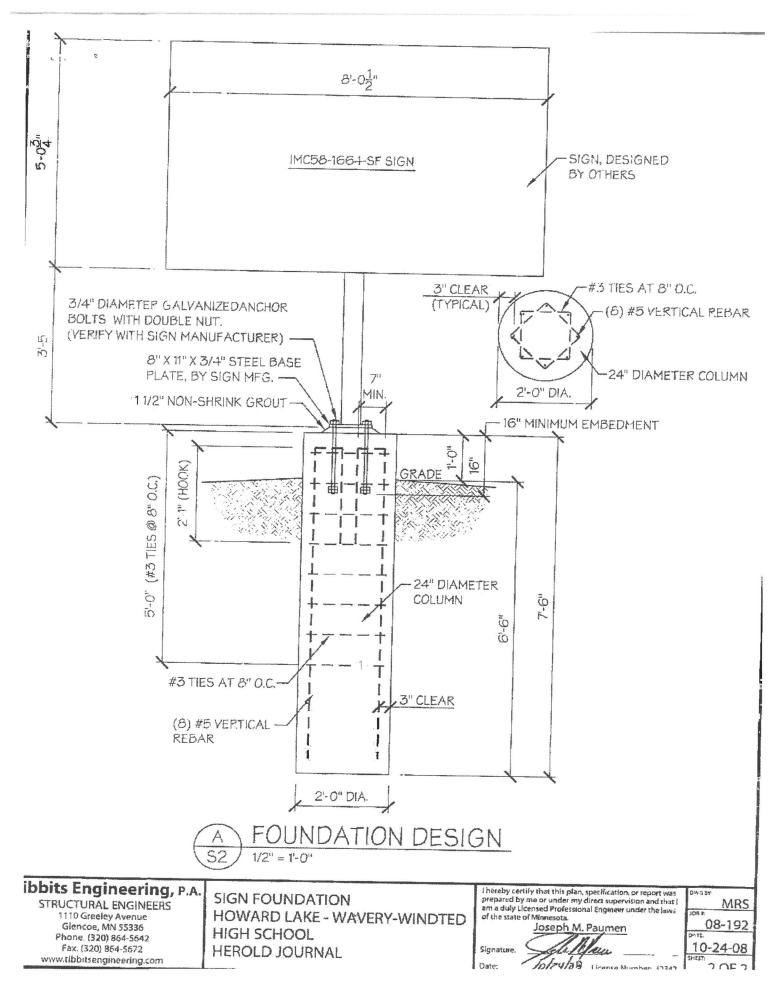
AT THIS TIME, THE CITY HAS NO RANS TO INSTALL DECORATIVE VEGETATION AROUND THE SIGN BASE.

Legend

Search on address, property ID, or addition name



L 、 、 *	Olue	A
Brecherons.	 * 5' -¾" × 8' -¾" × 10 -11/16" DOUBLE FACED ALUMINUM EXTRUPED CABINET PAINTED BONNIE BLUE PMS 282C 1½" RETAINERS PAINTED TO MATCH CABINET 2" ALUMINUM DIVIDER BAR PAINTED TO MATCH CABINET PEDESTAL MOUNT HONIZONTALY WIRED - 120V - UL LISTED LAMPS INSTALLED 40712 2 - 3" × 8" -\%" CLEAR (.118) POLYCARBONATE FACES WITH SECOND SURFACE DECORATION 1%" PAN DEPTH 1000: 3630-22 BLACK & WHITE 36:300-36 BLUE 1000: 3630-36 BLUE 1000: 3630-22 BLACK & WHITE 2"-\%" TO HOUSE MESSAGE CENTER 1000: 3630-22 BLACK & SINTED SONNIE BLUE PMS 282C 2"-\%" X8" -\%" TO HOUSE MESSAGE CENTER 2"-\%" Y8" -\%" TO HOUSE MESSAGE CENTER 3" 7725-25 HIGH PERFORMANCE SUNFLOWER VINYL APPLIED 10 FIRST SURFAGE 	* 2" × 5" × ¼" SQUARE TUBE (6" × 6" × 3/16" STUB LEG) * ¾" × 13" × 17" BASEPLATE * aTY: 4 - ANCHOR BOLTS * aTY: 4 - ANCHOR BOLTS PLEASE SIGN & FAX TO: (605) 886-5454 CUSTOMER APPROVAL: Two, FALL CUSTOMER APPROV
CH	8700 8700 - vaverly - winsted	SCALE: 1/2" = 1' 1/2" = 1' 1/2" = 1' MARK OF EXCENTING NUMBER: A1G117-311 2020 4W - EXCENTING SGNS SGNS SGNS SGNS SGNS SGNS SGNS S
BIH	Howard Lake	ACCOUNT REP: SCALE: JERRY KRUMWIEDE DATE: DRAMIN 7/31/08 A
بــــــــــــــــــــــــــــــــــــ		CUSTOMER: HERALD JOURNAL SIGN LOCATION: N/A



Carver County Board of Commissioners Request for Board Action							
Agenda Item: Buffer Law Update							
Primary Originating Division/Dept: P	ublic Services - Planning & Water I	Vgmt 🗸	Meeting Date:	6/6/2017			
			Item Type:				
Contact: paul moline	Title: PWM manager		Work Session	\checkmark			
	minutes		Attachments:	OYes ⊙No			
Presenter: Paul Moline/Mike Wanou	IS Title: PWM Manager/SV	NCD Manager					
Strategic Initiative: Communities: Create and maintain safe, he	althy and livable communities				\checkmark		
	califiy, and invable communities						
BACKGROUND/JUSTIFICATION:							
State and County staff members will landowner meetings, the State's Carvoptions for enforcement.		•	•				
ACTION REQUESTED:							
Direction on the County's role in enfo	prcement of the Minnesota Sta	te Buffer Law.					
FISCAL IMPACT: None	\checkmark	FUNDING					
If "Other", specify:		County Dollars	; =				
FTE IMPACT: None		✓ Total		Ş	0.00		
		🔄 Insert addit	tional funding so	ource			
Related Financial/FTE Comments:			-				
Office use only:							